# LONDON BOROUGH OF SUTTON

(Reference SuttMap 1098 Beddington South Ward)

The Sutton (Charged-For Parking Places) (Amendment No. \*\*) Order 202\*

The Sutton (Free Parking Places, Loading Places and Waiting, Loading and Stopping Restrictions) (Amendment No. \*\*) Order 202\*

#### **DOCUMENTS FOR INSPECTION**

- 1. A copy of the Public Notice of Proposal to appear in Sutton Guardian and the London Gazette Thursday 25 February 2021.
- 2. The Council's statement of reasons for proposing the Orders
- 3. The Draft Orders including map tiles
- 4. Park Map Legend
- 5. Road Name and Map Tile List



#### LONDON BOROUGH OF SUTTON

# THE SUTTON (CHARGED-FOR PARKING PLACES) (AMENDMENT NO. \*) ORDER 202\*

# THE SUTTON (FREE PARKING PLACES, LOADING PLACES AND WAITING, LOADING AND STOPPING RESTRICTIONS) (AMENDMENT NO. \*) ORDER 202\*

**REF:** (SuttMap 1098 Beddington South)

- 1. NOTICE IS HEREBY GIVEN that the Council of the London Borough of Sutton proposes to make the above-mentioned Orders under the Road Traffic Regulation Act 1984 as amended.
- The general effect of the Orders will be to introduce or amend in certain locations the 2. following parking and waiting changes
  - (a) no waiting at any time (double yellow line) restrictions
    - at each junction between
      - Brabazon Avenue and De Vere Close
      - Hilldeane Road on its eastern side and the turning head and Hillcrest Road
      - Wellington Road and Hillcrest Road
      - Sovereign Close and Hillcrest Road
      - o Overhill Road and Hillcrest Road northeast junction
      - Hillcrest Road and Plough Lane
      - Peaks Hill and Plough Lane
      - Church Hill and Plough Lane
      - Foresters Drive and Plough Lane
      - Apeldoorn Drive and Foresters Drive
      - o The Mead and Redford Avenue:
      - Cobham Close and Redford Avenue:
      - Hengist Way and Redford Avenue 0
      - Shaw Way and Redford Avenue
      - **Defiant Way** and **Redford Avenue** 0
      - Daimler Way and Redford Avenue
      - Stafford Road and Redford Avenue
      - McIntosh Close and Redford Avenue
      - Avro Way and Redford Avenue
      - Mollison Drive and Foresters Drive
      - Mollison Square and Mollison Drive 0
      - The Newlands and Foresters Drive 0
      - Foresters Drive and Sandy Lane South
      - Cosdach Avenue and Sandy Lane South
      - Wordsworth Road and Sandy Lane South 0
      - The Newlands and Buckingham Way
      - Sandy Lane South and The Newlands 0
      - Ingleby Way and Buckingham Way 0
      - Woodcote Green and Sandy Lane South Mallard Way and Buckingham Way
      - Ascot Mews and Buckingham Way
      - Hamilton Way and Alington Grove  $\circ$
      - Tollhouse Lane and The Drive 0
      - Alington Grove and The Drive 0
      - Lordsbury Field and The Drive
      - o Ridge Park and The Drive

 $\circ$ 

- Farm Close and Lordsbury Field
- o Alington Grove and Stratton Avenue all junctions east of Alington Grove
- Lordsbury Field and Woodcote Road
- Grassmount and Farm Lane
- High Beeches Close and Great Woodcote Park

- Church Road and Great Woodcote Park
- The Drive and Ambrey Way
- Ambrey Way and Great Woodcote Park
- Great Woodcote Park and Foresters Drive
- Sprucedale Gardens and Foresters Drive
- Timberslip Drive and Foresters Drive
- Hamilton Way and Carleton Avenue
- o Carleton Avenue and Stratton Avenue
- Ambrey Way and Timberslip Drive and Stratton Avenue
- Alington Grove and Carleton Avenue
- Carleton Avenue and Ingleby Way
- Ingleby Way and Foresters Drive
- Stafford Road and The Chase
- Stafford Road and Merebank Lane

#### on

- Sandy Lane South outside Tudor Close
- Southview Gardens adjacent to No. 104 Sandy Lane South
- both sides of Hannibal Way outside Nos 2-4 and entrance to tennis club
- Sandy Lane South across the entrance to Plumtree Close
- Sandy Lane South either side of Wordsworth Road
- Foresters Drive across the entrance to Court Close
- Foresters Drive between No 56 and 66
- west side of Mollison Drive either side of Amy Close
- Lancastrian Road along No 151 Mollison Drive
- Hurricane Road adjacent to No. 21
- Plesman Way on the eastern side
- o Redwing Road outside No. 2
- o Mollison Drive outside Ian MacDonald Court
- o Mollison Drive outside Nos 44 to 52
- both sides of Mollison Drive between No 2 Mollison Drive and No 95 Link Lane
- Garden Close between Mollison Drive and No 1 Garden Close
- Abinger Close and Garden Close including the east side of Abinger Close, the turning area and the entrance to Abinger Court
- o south side of **The Drive** to outside No 12
- o north side of **The Drive** along No 167 Woodcote Road
- o north side of the junction between Farm Lane and The Ridge
- Sprucedale Gardens outside Nos 2, 12, 26, 27 and 40
- (b) introduce no waiting (single yellow line) operating Monday to Friday between 8am and 9.30am and 2.30pm and 4pm
  - both sides of Mollison Drive between Ian MacDonald Court and the entrance to Wilson's School
  - o both sides of **Mollison Drive** outside the Phoenix Centre
  - o east side of **Mollison Drive** between Roe Way and Hurricane Road
  - o both sides of **Mollison Drive** outside No 135
- (c) introduce additional no loading/unloading operating Monday to Friday between 8am and 9.30am and 2.30pm and 4pm on the west of **Mollison Drive** between Brackley Close and Redford Avenue
- (d) introduce a School Keep Clear outside Wilson's School of **Mollison Drive** operating Monday to Friday between 8am and 9.30am and 2.30pm and 4pm
- (e) amend the map-based tiles to the schedule attached to The Sutton (Charged for Parking Places) Order 2017 and to The Sutton (Free Parking Places, Loading Places

and Waiting, Loading and Stopping Restrictions) Order 2017 to match conditions as they exist on site.

- Copies of the proposed Orders, of the Council's Statement of Reasons for proposing to make the Orders and plans showing the locations and the effects of the proposals may be inspected at the Council's Civic Offices, St Nicholas Way, Sutton, Surrey, SM1 1EA. Copies can also be obtained by calling 020 8770 5000.
- 4. If you would like to make comments on the proposals you can do so by filling in an on-line consultation response form which can be found on our web pages <a href="www.sutton.gov.uk/parkingstrategy">www.sutton.gov.uk/parkingstrategy</a> under "Traffic Management Order" and Reference "GA3 SuttMap 1098 Wards".

Alternatively please send them to The Parking Strategy Team, Highways and Transport, Kingston and Sutton Shared Environment Service, London Borough of Sutton, 24 Denmark Road, Carshalton, Surrey, SM5 2JG by 18 March 2021 please quote the following reference "SuttMap 1098 Beddington South".

Mervyn Bartlett Group Manager - Highways and Transport

Dated: 25 February 2021



Note: Persons responding to the proposed Orders should be aware that the Council may be legally obliged to disclose the information provided to third parties.

# **GA3 Statutory Consultation - Statement of Reasons**

In accordance with the Sutton Borough Council's Parking Strategy 2016 and following a number of public consultations seeking views from the public the following proposals are being advertised for the statutory formal Traffic Management Order consultations.

New Permit Parking Areas (PPA) and Controlled Parking Zones (CPZ) in the following areas:

- WP1 CPZ (Longfellow Road area) operating Mon-Sun (all week), 8am-6.30pm
- WP2 PPA (Moreton Road area) operating Mon-Fri, 8am-6.30pm
- A CPZ extension (Lingfield Road) operating Mon-Sat, 8am-6.30pm

Loading restriction blips on existing double yellow line locations Various waiting restrictions
Limited time waiting bays
Footway parking bays
Loading bays
Disabled bays
Solo Motorcycle Only bays

The above PPA & CPZ proposals are to establish and maintain a fair system of parking prioritising local residents over non-residential / commuter parking during the times specified above. These schemes allow residents and their visitors to utilise these areas using the appropriate permits during the times of operation. Within the WP1 CPZ proposals pay & display bays have also been provided at certain locations to help facilitate the local attractors in the area.

At any time Waiting restrictions are proposed at all main junctions throughout the Geographical Area under consultation. Additional "at any time" waiting restrictions and time specific restrictions are proposed in locations where obstruction, congestion and access issues are apparent.

Limited time waiting bays are introduced near local shops to provide a fair system of parking prioritising local residents and non-residential / commuter parking during specific times.

Footway parking bays have been proposed in specific locations to help aid access.

Loading bays are proposed to facilitate local shops or industrial businesses providing a specific location to load / unload their goods.

Disabled parking bays have been proposed in locations such as Churches and local attractors to better facilitate blue badge holders.

A Solo Motorcycle bay has been proposed near a motorcycle training centre to better facilitate this business.

Properties eligible for vehicle permits and visitor permits are those specified in the schedule of eligibility indicated in the respective Traffic Management Order and the latest permit charges as displayed on the Council's website.



# TRAFFIC MANAGEMENT ORDER 202\*

The Sutton (Charged-For Parking Places) (Amendment No. \*) Order 202\*

Made: \*\*th \*\*\*\*\* 202\*

Coming into force: \*\*th \*\*\*\*\* 202\*

The Council of The London Borough of Sutton, having consulted with the Commissioner of the Metropolitan Police, in exercise of the powers conferred by the Road Traffic Regulation Act 1984 as amended, and all other powers so enabling hereby make the following Order;

# Citation and commencement

1. This Order may be cited as The Sutton (Charged-For Parking Places)
(Amendment No.\*) Order 202\* and shall come into force on \*\* Month 202\*.

# **Amendments**

- 2. Without prejudice to the validity of anything done or to the liability incurred in respect of any act or omission before the coming into operation of this Order The Sutton (Charged-For-Parking Places) Order 2017 (the 2017 Order) shall have effect as though:
  - a) the items represented on the map tiles in Schedule to this Order shall replace those map tiles as listed in the appropriate Schedule to the 2017 Order.

# Substitution of map tiles

- 3. (1) Without prejudice to the validity of anything done or to any liability incurred in respect of any act or omission before the coming into operation of this Order, the Order of 2017 shall have effect as though:
  - (a) for the map tiles attached to that Order and specified in column 1 of the Schedule to this Order, there were substituted the map tiles attached to this Order and specified in relation thereto in column 2 of that Schedule; and

- (b) for the revision numbers specified in Schedule 2 to that Order of 2017 in relation to the map tiles referred to in sub-paragraph (a) above there were substituted the revision numbers given in column 2 of the Schedule to this Order in relation to the corresponding map tiles.
- (2) The substitution of any map tile referred to in Article 2(a) of this Order will have the effect of revoking any provision provided or designated by a previous version of that map tile and not incorporated into the latest version.

Dated this \*\*th day of \*\*\*\*\* 2021

Mervyn Bartlett Group Manager - Highways & Transport

# SCHEDULE (see Article 2(a))

Map tile attached to the Order of 2017	Map tile attached to this Order 2
BP64 Revision 0	BP64 Revision *
BQ61 Revision 0	BP61 Revision *
BQ62 Revision 1	BP62 Revision *
BR61 Revision 0	BP61 Revision *
BR62 Revision 1	BR62 Revision *
BS61 Revision 0	BS61 Revision *
BS62 Revision 0	BS62 Revision *
BT59 Revision 1	BT59 Revision *
BT62 Revision 0	BT62 Revision *
BT63 Revision 0	BT63 Revision *
BU59 Revision 0	BU59 Revision *
BU60 Revision 1	BU60 Revision *
BU61 Revision 1	BU61 Revision *
BU62 Revision 0	BU62 Revision *
BU63 Revision 0	BU63Revision *
BV59 Revision 0	BV59 Revision *
BV60 Revision 0	BvV0 Revision *
BV61 Revision 0	BV61 Revision *
BV62 Revision 0	BV62 Revision *
BV63 Revision 0	BV63 Revision *
BW58 Revision 0	BW58 Revision *
BW60 Revision 0	BW60 Revision *
BW61 Revision 1	BW61 Revision *
BW62 Revision 1	BW62 Revision *
BW63 Revision 0	BW63 Revision *
BX58 Revision 0	BX58 Revision *
BX59 Revision 0	BX59 Revision *
BX60 Revision 0	BX60 Revision *
BX61 Revision 0	BX61 Revision *
BY58 Revision 0	BY58 Revision *

BY59 Revision 0	BY59 Revision *
BY61 Revision 1	By61 Revision *
BZ57 Revision 0	BZ57 Revision *
BZ58 Revision 0	BZ58 Revision *
BZ59 Revision 0	BZ59 Revision *
BZ60 Revision 0	BZ60 Revision *
BZ61 Revision 1	BZ61 Revision *
BZ63 Revision 1	BZ63 Revision *
CA58 Revision 0	CA58 Revision *
CA59 Revision 0	CA59 Revision *
CA60 Revision 0	CA60 Revision *
CA61 Revision 0	CA61 Revision *
CA62 Revision 0	CA62 Revision *
CA63 Revision 0	CA63 Revision *
CA65 Revision 0	CA65 Revision *
CB57 Revision 1	CB57 Revision *
CB58 Revision 0	CB58 Revision *
CB59 Revision 0	CB59 Revision *
CB60 Revision 0	CB60 Revision *
CB61 Revision 0	CB61 Revision *
CB63 Revision 0	CB63 Revision *
CB64 Revision 0	CB64 Revision *
CB65 Revision 0	CB65 Revision *
CC57 Revision 0	CC57 Revision *
CC58 Revision 0	CC58 Revision *
CD58 Revision 0	CD58 Revision *

# **EXPLANATORY NOTE**

(This note is not part of the Order)

The purpose of this Order is to accommodate the provisions of **The Sutton (Free Parking Places, Loading Places and Waiting, Loading and Stopping Restrictions) (Amendment No.**\*\*) **Order 20**\*\*, the general effect of which will be to introduce or amend in certain locations the following parking and waiting changes

- (a) no waiting at any time (double yellow line) restrictions
  - at each junction between
    - Brabazon Avenue and De Vere Close
    - Hilldeane Road on its eastern side and the turning head and Hillcrest Road
    - Wellington Road and Hillcrest Road
    - Sovereign Close and Hillcrest Road
    - o Overhill Road and Hillcrest Road northeast junction
    - Hillcrest Road and Plough Lane
    - o Peaks Hill and Plough Lane
    - Church Hill and Plough Lane
    - Foresters Drive and Plough Lane
    - Apeldoorn Drive and Foresters Drive
    - The Mead and Redford Avenue;
    - Cobham Close and Redford Avenue;
    - Hengist Way and Redford Avenue
    - Shaw Way and Redford Avenue
    - Defiant Way and Redford Avenue
    - Daimler Way and Redford Avenue
    - Stafford Road and Redford Avenue
    - McIntosh Close and Redford Avenue
    - Avro Way and Redford Avenue
    - Mollison Drive and Foresters Drive
    - Mollison Square and Mollison Drive
    - The Newlands and Foresters Drive
    - Foresters Drive and Sandy Lane South
    - Cosdach Avenue and Sandy Lane South
    - Wordsworth Road and Sandy Lane South
    - The Newlands and Buckingham Way
    - Sandy Lane South and The Newlands
    - Ingleby Way and Buckingham Way
    - Woodcote Green and Sandy Lane South
    - Mallard Way and Buckingham Way
    - Ascot Mews and Buckingham Way
    - Hamilton Way and Alington Grove
    - Tollhouse Lane and The Drive
    - Alington Grove and The Drive
    - Lordsbury Field and The Drive
    - Ridge Park and The Drive
    - Farm Close and Lordsbury Field
    - Alington Grove and Stratton Avenue all junctions east of Alington Grove
    - Lordsbury Field and Woodcote Road
    - Grassmount and Farm Lane
    - High Beeches Close and Great Woodcote Park
    - Church Road and Great Woodcote Park

- The Drive and Ambrey Way
- Ambrey Way and Great Woodcote Park
- Great Woodcote Park and Foresters Drive
- Sprucedale Gardens and Foresters Drive
- Timberslip Drive and Foresters Drive
- Hamilton Way and Carleton Avenue
- Carleton Avenue and Stratton Avenue
- Ambrey Way and Timberslip Drive and Stratton Avenue
- Alington Grove and Carleton Avenue
- Carleton Avenue and Ingleby Way
- Ingleby Way and Foresters Drive
- Stafford Road and The Chase
- Stafford Road and Merebank Lane

#### on

- Sandy Lane South outside Tudor Close
- o Southview Gardens adjacent to No. 104 Sandy Lane South
- o both sides of Hannibal Way outside Nos 2-4 and entrance to tennis club
- Sandy Lane South across the entrance to Plumtree Close
- Sandy Lane South either side of Wordsworth Road
- Foresters Drive across the entrance to Court Close
- Foresters Drive between No 56 and 66
- west side of Mollison Drive either side of Amy Close
- Lancastrian Road along No 151 Mollison Drive
- Hurricane Road adjacent to No. 21
- o Plesman Way on the eastern side
- Redwing Road outside No. 2
- Mollison Drive outside Ian MacDonald Court
- Mollison Drive outside Nos 44 to 52
- both sides of Mollison Drive between No 2 Mollison Drive and No 95 Link
   Lane
- o Garden Close between Mollison Drive and No 1 Garden Close
- Abinger Close and Garden Close including the east side of Abinger Close, the turning area and the entrance to Abinger Court
- o south side of The Drive to outside No 12
- o north side of **The Drive** along No 167 Woodcote Road
- o north side of the junction between Farm Lane and The Ridge
- Sprucedale Gardens outside Nos 2, 12, 26, 27 and 40
- (b) introduce no waiting (single yellow line) operating Monday to Friday between 8am and 9.30am and 2.30pm and 4pm
  - both sides of **Mollison Drive** between Ian MacDonald Court and the entrance to Wilson's School
  - o both sides of **Mollison Drive** outside the Phoenix Centre
  - o east side of **Mollison Drive** between Roe Way and Hurricane Road
  - both sides of Mollison Drive outside No 135
- (c) introduce additional no loading/unloading operating Monday to Friday between 8am and 9.30am and 2.30pm and 4pm on the west of **Mollison Drive** between Brackley Close and Redford Avenue
- (d) introduce a School Keep Clear outside Wilson's School of **Mollison Drive** operating Monday to Friday between 8am and 9.30am and 2.30pm and 4pm

(e) amend the map-based tiles to the schedule attached to The Sutton (Charged for Parking Places) Order 2017 and to The Sutton (Free Parking Places, Loading Places and Waiting, Loading and Stopping Restrictions) Order 2017 to match conditions as they exist on site.



# 202\*

The Sutton (Free Parking Places, Loading Places and Waiting, Loading and Stopping Restrictions) (Amendment No. \*) Order 202\*

Made: \*\*th \*\*\*\*\*\* 202\*

Coming into force: \*\*th \*\*\*\*\*\* 202\*

The Council of The London Borough of Sutton, having consulted with the Commissioner of the Metropolitan Police, in exercise of the powers conferred by the Road Traffic Regulation Act 1984 as amended, and all other powers so enabling hereby make the following Order;

# Citation and commencement

1. This Order may be cited as **The Sutton (Free Parking Places, Loading Places and Waiting, Loading and Stopping Restrictions) (Amendment No.\*) Order 202\*** and shall come into force on \*\* **Month 202\***.

# Amendments

- 2. Without prejudice to the validity of anything done or to the liability incurred in respect of any act or omission before the coming into operation of this Order The Sutton (Free Parking Places, Loading Places and Waiting, Loading, and Stopping Restrictions) Order 2017 (the 2017 Order) shall have effect
  - a) the items represented on the map tiles in the Schedule to this Order shall replace those map tiles as listed in the appropriate Schedule to the 2017 Order.

# Substitution of map tiles

- 3. (1) Without prejudice to the validity of anything done or to any liability incurred in respect of any act or omission before the coming into operation of this Order, the Order of 2017 shall have effect as though:
- (a) for the map tiles attached to that Order and specified in column 1 of the Schedule to this Order, there were substituted the map tiles attached to this Order and specified in relation thereto in column 2 of that Schedule; and
- (b) for the revision numbers specified in Schedule 2 to that Order of 2017 in relation to the map tiles referred to in sub-paragraph (a) above there were

substituted the revision numbers given in column 2 of the Schedule to this Order in relation to the corresponding map tiles.

(2) The substitution of any map tile referred to in Article 2(a) of this Order will have the effect of revoking any provision provided or designated by a previous version of that map tile and not incorporated into the latest version

Dated this \*\*th day of \*\*\*\*\*\* 202\*

Mervyn Bartlett Group Manager - Highways & Transport

# SCHEDULE (see Article 2(a))

Map tile attached to the Order of 2017	Map tile attached to this Order 2
BP64 Revision 0	BP64 Revision *
BQ61 Revision 0	BP61 Revision *
BQ62 Revision 1	BP62 Revision *
BR61 Revision 0	BP61 Revision *
BR62 Revision 1	BR62 Revision *
BS61 Revision 0	BS61 Revision *
BS62 Revision 0	BS62 Revision *
BT59 Revision 1	BT59 Revision *
BT62 Revision 0	BT62 Revision *
BT63 Revision 0	BT63 Revision *
BU59 Revision 0	BU59 Revision *
BU60 Revision 1	BU60 Revision *
BU61 Revision 1	BU61 Revision *
BU62 Revision 0	BU62 Revision *
BU63 Revision 0	BU63Revision *
BV59 Revision 0	BV59 Revision *
BV60 Revision 0	BV60 Revision *
BV61 Revision 0	BV61 Revision *
BV62 Revision 0	BV62 Revision *
BV63 Revision 0	BV63 Revision *
BW58 Revision 0	BW58 Revision *
BW60 Revision 0	BW60 Revision *
BW61 Revision 1	BW61 Revision *
BW62 Revision 1	BW62 Revision *
BW63 Revision 0	BW63 Revision *
BX58 Revision 0	BX58 Revision *
BX59 Revision 0	BX59 Revision *
BX60 Revision 0	BX60 Revision *

BX61 Revision 0	BX61 Revision *
BY58 Revision 0	BY58 Revision *
BY59 Revision 0	BY59 Revision *
BY61 Revision 1	By61 Revision *
BZ57 Revision 0	BZ57 Revision *
BZ58 Revision 0	BZ58 Revision *
BZ59 Revision 0	BZ59 Revision *
BZ60 Revision 0	BZ60 Revision *
BZ61 Revision 1	BZ61 Revision *
BZ63 Revision 1	BZ63 Revision *
CA58 Revision 0	CA58 Revision *
CA59 Revision 0	CA59 Revision *
CA60 Revision 0	CA60 Revision *
CA61 Revision 0	CA61 Revision *
CA62 Revision 0	CA62 Revision *
CA63 Revision 0	CA63 Revision *
CA65 Revision 0	CA65 Revision *
CB57 Revision 1	CB57 Revision *
CB58 Revision 0	CB58 Revision *
CB59 Revision 0	CB59 Revision *
CB60 Revision 0	CB60 Revision *
CB61 Revision 0	CB61 Revision *
CB63 Revision 0	CB63 Revision *
CB64 Revision 0	CB64 Revision *
CB65 Revision 0	CB65 Revision *
CC57 Revision 0	CC57 Revision *
CC58 Revision 0	CC58 Revision *
CD58 Revision 0	CD58 Revision *
•	

# **EXPLANATORY NOTE**

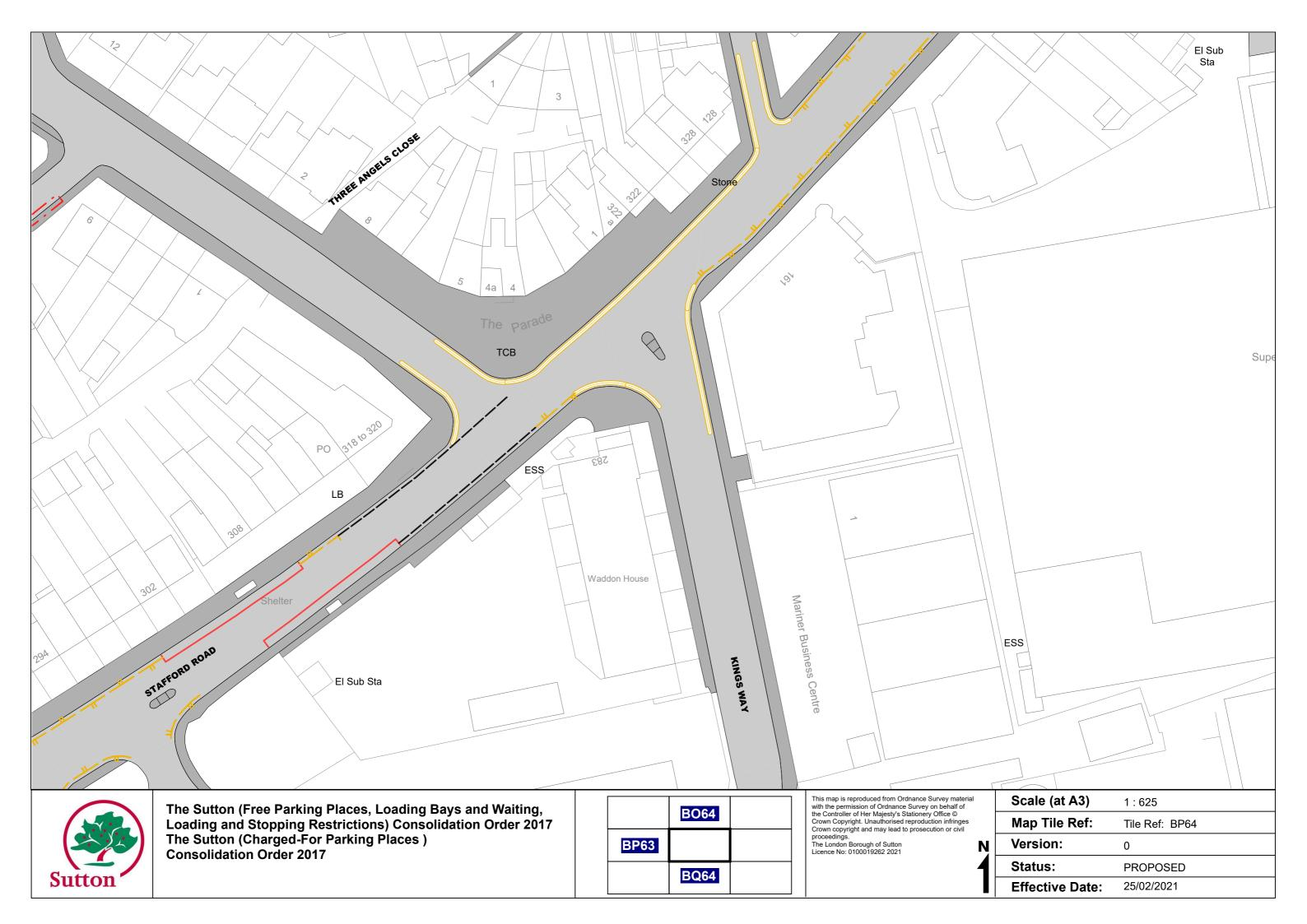
(This note is not part of the Order)

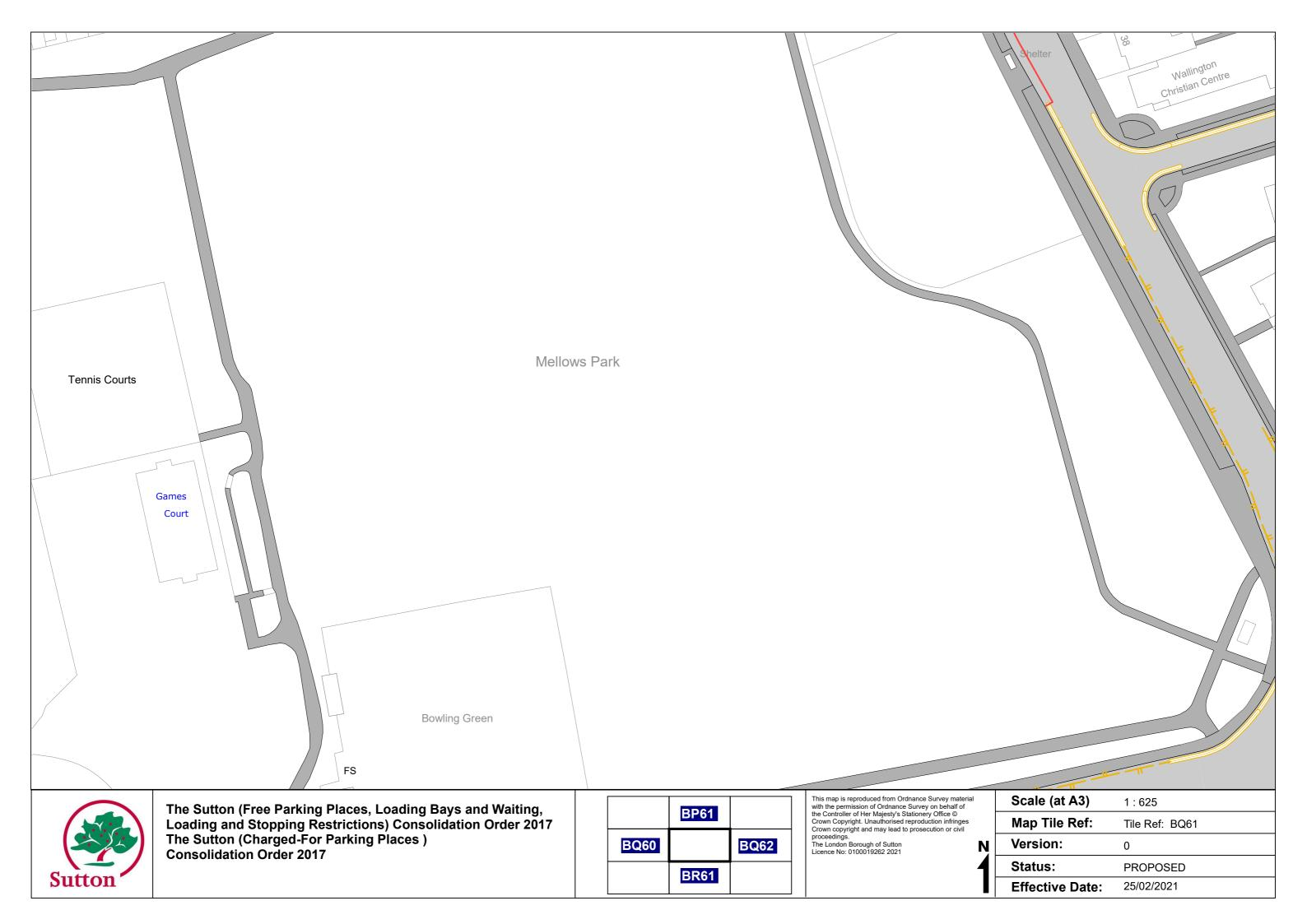
The purpose of this Order is to replace certain map tiles attached to **The Sutton (Free Parking Places, Loading Places and Waiting, Loading and Stopping Restrictions) Order 2017** the general effect of which will be to introduce or amend in certain locations the following parking and waiting changes

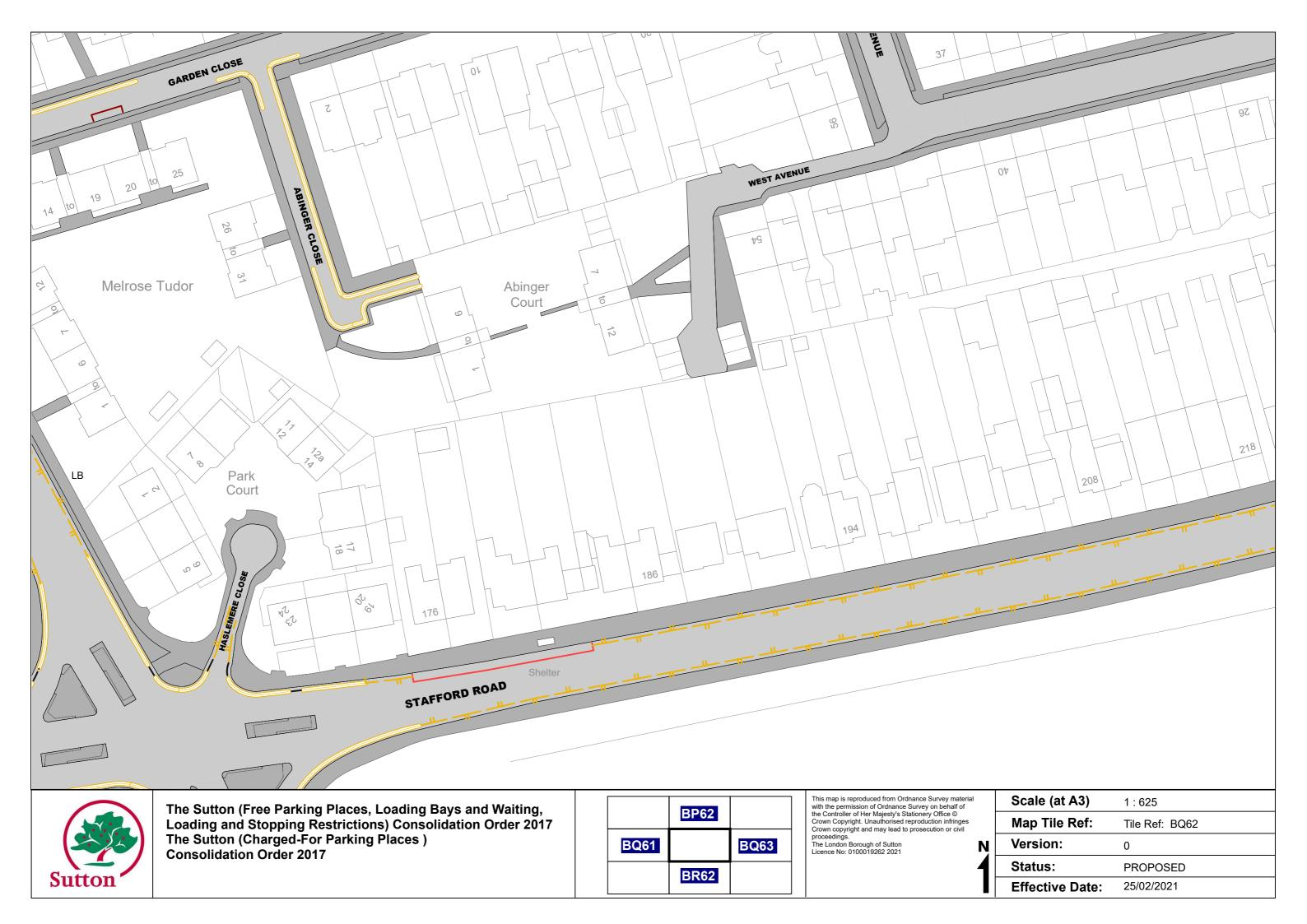
- (a) no waiting at any time (double yellow line) restrictions
  - at each junction between
    - Brabazon Avenue and De Vere Close
    - Hilldeane Road on its eastern side and the turning head and Hillcrest Road
    - Wellington Road and Hillcrest Road
    - Sovereign Close and Hillcrest Road
    - o Overhill Road and Hillcrest Road northeast junction
    - Hillcrest Road and Plough Lane
    - o Peaks Hill and Plough Lane
    - Church Hill and Plough Lane
    - Foresters Drive and Plough Lane
    - Apeldoorn Drive and Foresters Drive
    - The Mead and Redford Avenue;
    - Cobham Close and Redford Avenue;
    - Hengist Way and Redford Avenue
    - Shaw Way and Redford Avenue
    - Defiant Way and Redford Avenue
    - Daimler Way and Redford Avenue
    - Stafford Road and Redford Avenue
    - McIntosh Close and Redford Avenue
    - Avro Way and Redford Avenue
    - Mollison Drive and Foresters Drive
    - Mollison Square and Mollison Drive
    - The Newlands and Foresters Drive
    - Foresters Drive and Sandy Lane South
    - Cosdach Avenue and Sandy Lane South
    - Wordsworth Road and Sandy Lane South
    - The Newlands and Buckingham Way
    - Sandy Lane South and The Newlands
    - Ingleby Way and Buckingham Way
    - Woodcote Green and Sandy Lane South
    - Mallard Way and Buckingham Way
    - Ascot Mews and Buckingham Way
    - Hamilton Way and Alington Grove
    - Tollhouse Lane and The Drive
       Alington Grove and The Drive
    - Lordsbury Field and The Drive
    - Ridge Park and The Drive
    - Farm Close and Lordsbury Field
    - Alington Grove and Stratton Avenue all junctions east of Alington Grove
    - Lordsbury Field and Woodcote Road
    - Grassmount and Farm Lane
    - High Beeches Close and Great Woodcote Park
    - Church Road and Great Woodcote Park

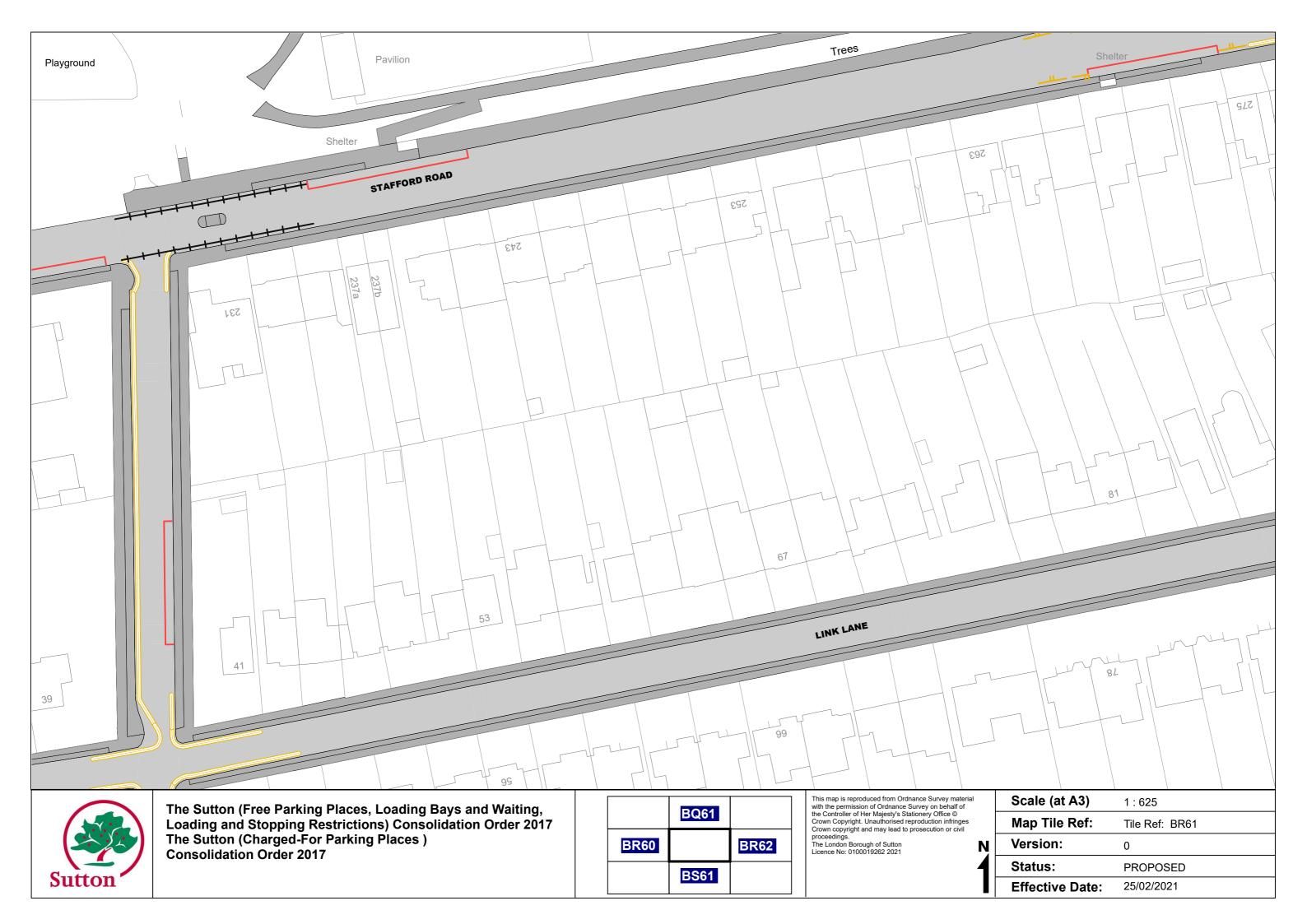
- The Drive and Ambrey Way
- Ambrey Way and Great Woodcote Park
- Great Woodcote Park and Foresters Drive
- Sprucedale Gardens and Foresters Drive
- Timberslip Drive and Foresters Drive
- Hamilton Way and Carleton Avenue
- Carleton Avenue and Stratton Avenue
- Ambrey Way and Timberslip Drive and Stratton Avenue
- Alington Grove and Carleton Avenue
- Carleton Avenue and Ingleby Way
- Ingleby Way and Foresters Drive
- Stafford Road and The Chase
- Stafford Road and Merebank Lane
- on
  - o Sandy Lane South outside Tudor Close
  - Southview Gardens adjacent to No. 104 Sandy Lane South
  - o both sides of Hannibal Way outside Nos 2-4 and entrance to tennis club
  - Sandy Lane South across the entrance to Plumtree Close
  - Sandy Lane South either side of Wordsworth Road
  - Foresters Drive across the entrance to Court Close
  - Foresters Drive between No 56 and 66
  - west side of Mollison Drive either side of Amy Close
  - Lancastrian Road along No 151 Mollison Drive
  - Hurricane Road adjacent to No. 21
  - o Plesman Way on the eastern side
  - o Redwing Road outside No. 2
  - Mollison Drive outside Ian MacDonald Court
  - Mollison Drive outside Nos 44 to 52
  - both sides of Mollison Drive between No 2 Mollison Drive and No 95 Link
     Lane
  - Garden Close between Mollison Drive and No 1 Garden Close
  - Abinger Close and Garden Close including the east side of Abinger Close, the turning area and the entrance to Abinger Court
  - o south side of The Drive to outside No 12
  - o north side of **The Drive** along No 167 Woodcote Road
  - o north side of the junction between Farm Lane and The Ridge
  - Sprucedale Gardens outside Nos 2, 12, 26, 27 and 40
- (b) introduce no waiting (single yellow line) operating Monday to Friday between 8am and 9.30am and 2.30pm and 4pm
  - both sides of **Mollison Drive** between Ian MacDonald Court and the entrance to Wilson's School
  - o both sides of **Mollison Drive** outside the Phoenix Centre
  - o east side of **Mollison Drive** between Roe Way and Hurricane Road
  - both sides of Mollison Drive outside No 135
- (c) introduce additional no loading/unloading operating Monday to Friday between 8am and 9.30am and 2.30pm and 4pm on the west of **Mollison Drive** between Brackley Close and Redford Avenue
- (d) introduce a School Keep Clear outside Wilson's School of **Mollison Drive** operating Monday to Friday between 8am and 9.30am and 2.30pm and 4pm

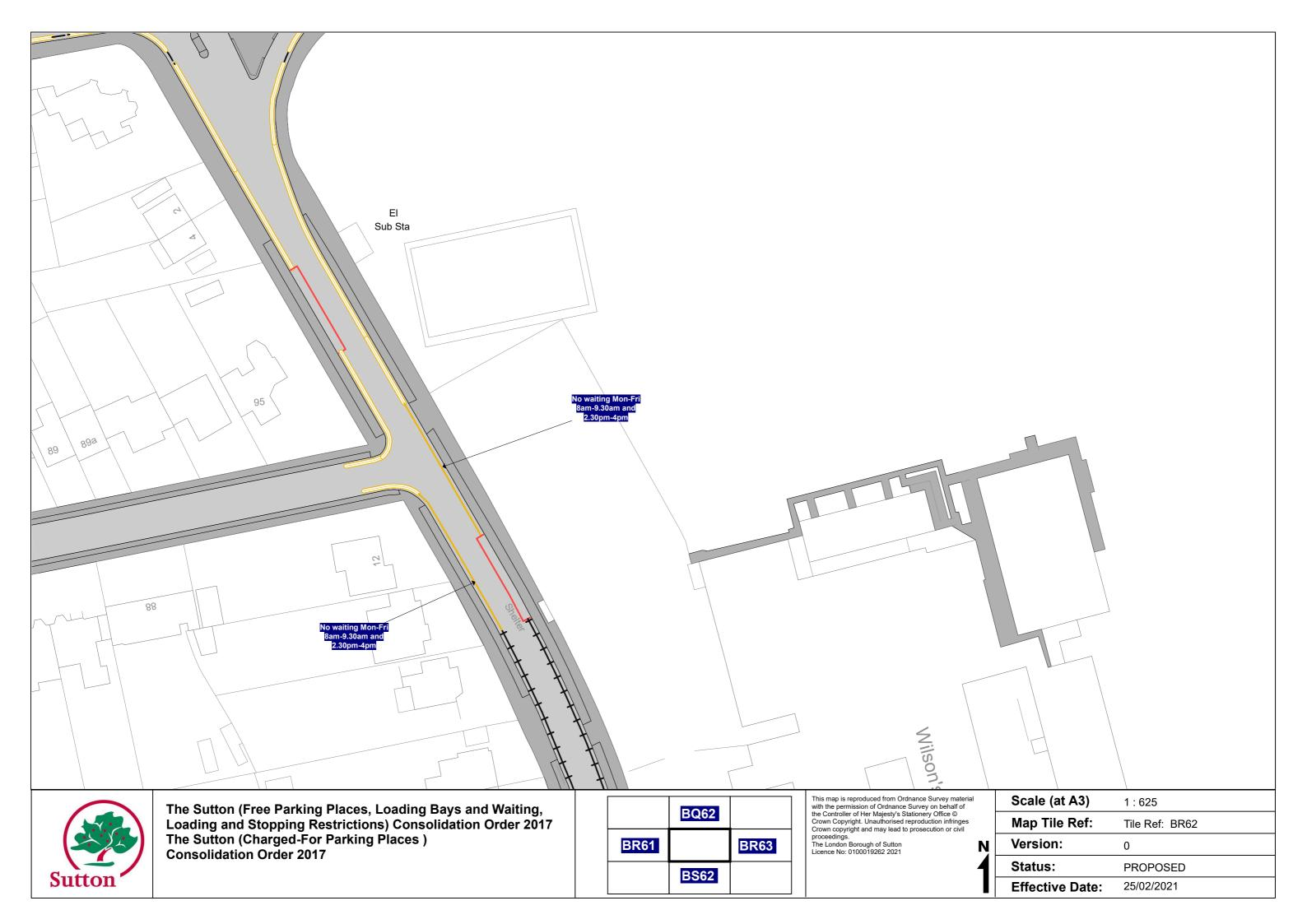
(e) amend the map-based tiles to the schedule attached to The Sutton (Charged for Parking Places) Order 2017 and to The Sutton (Free Parking Places, Loading Places and Waiting, Loading and Stopping Restrictions) Order 2017 to match conditions as they exist on site.

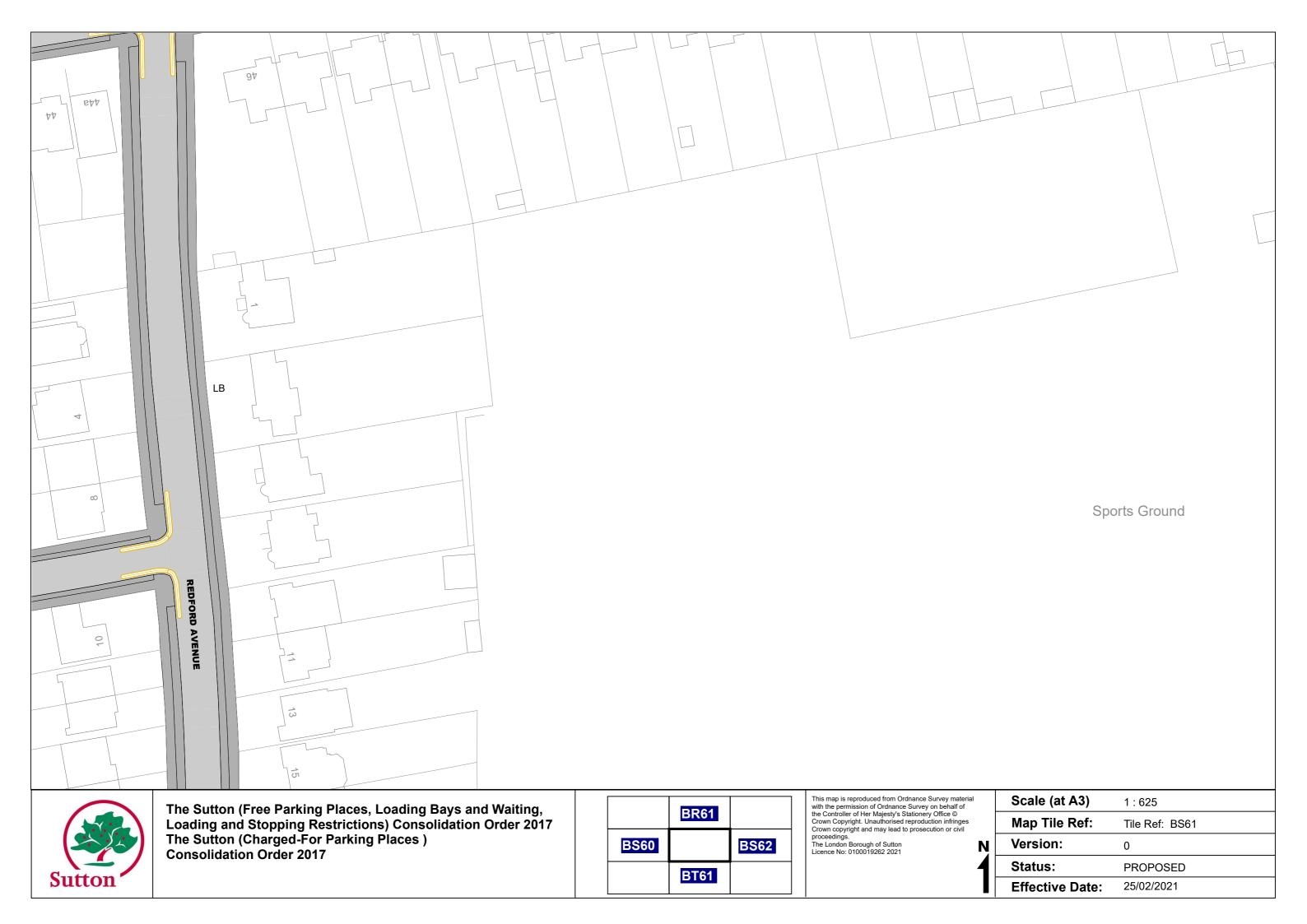


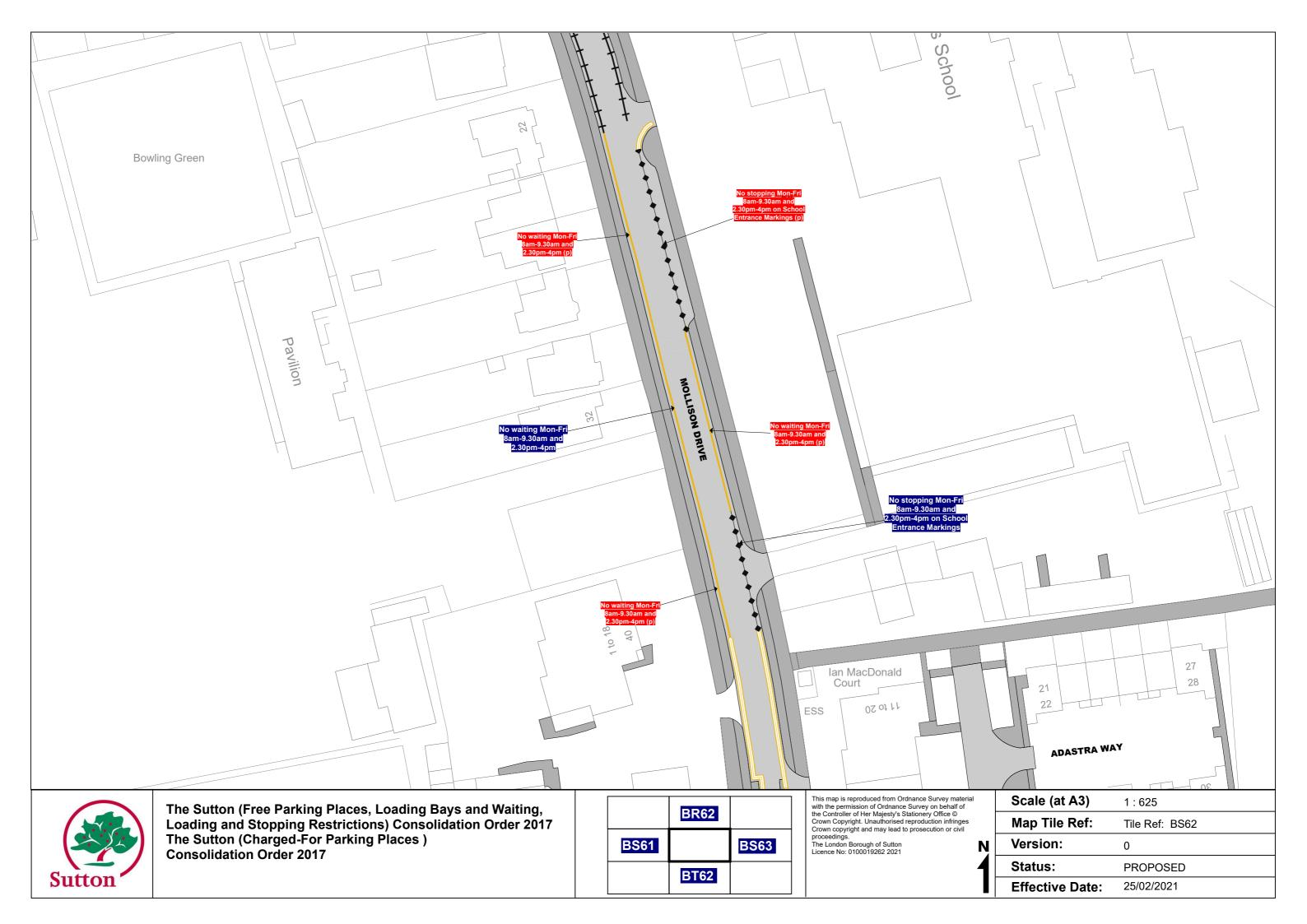


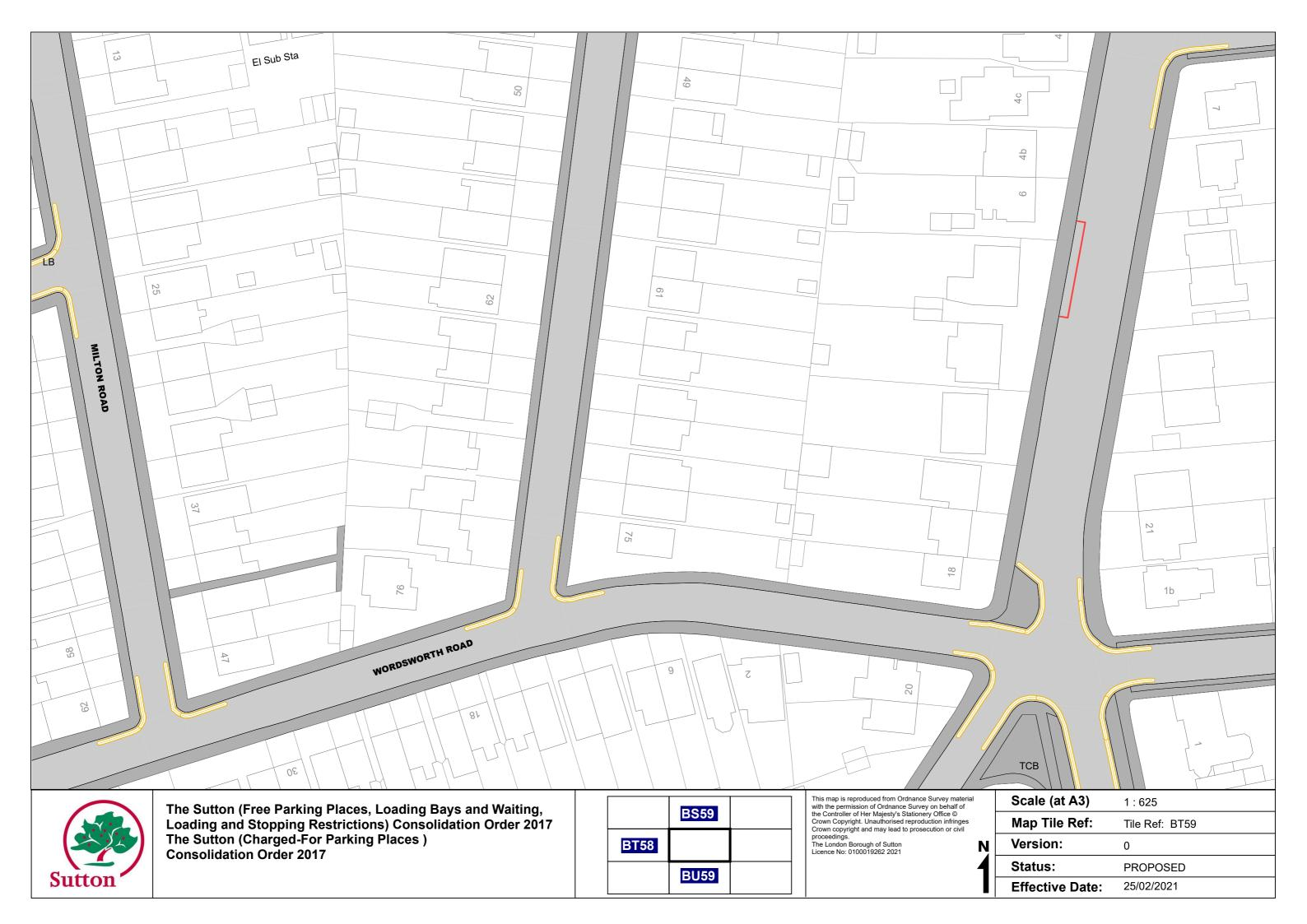


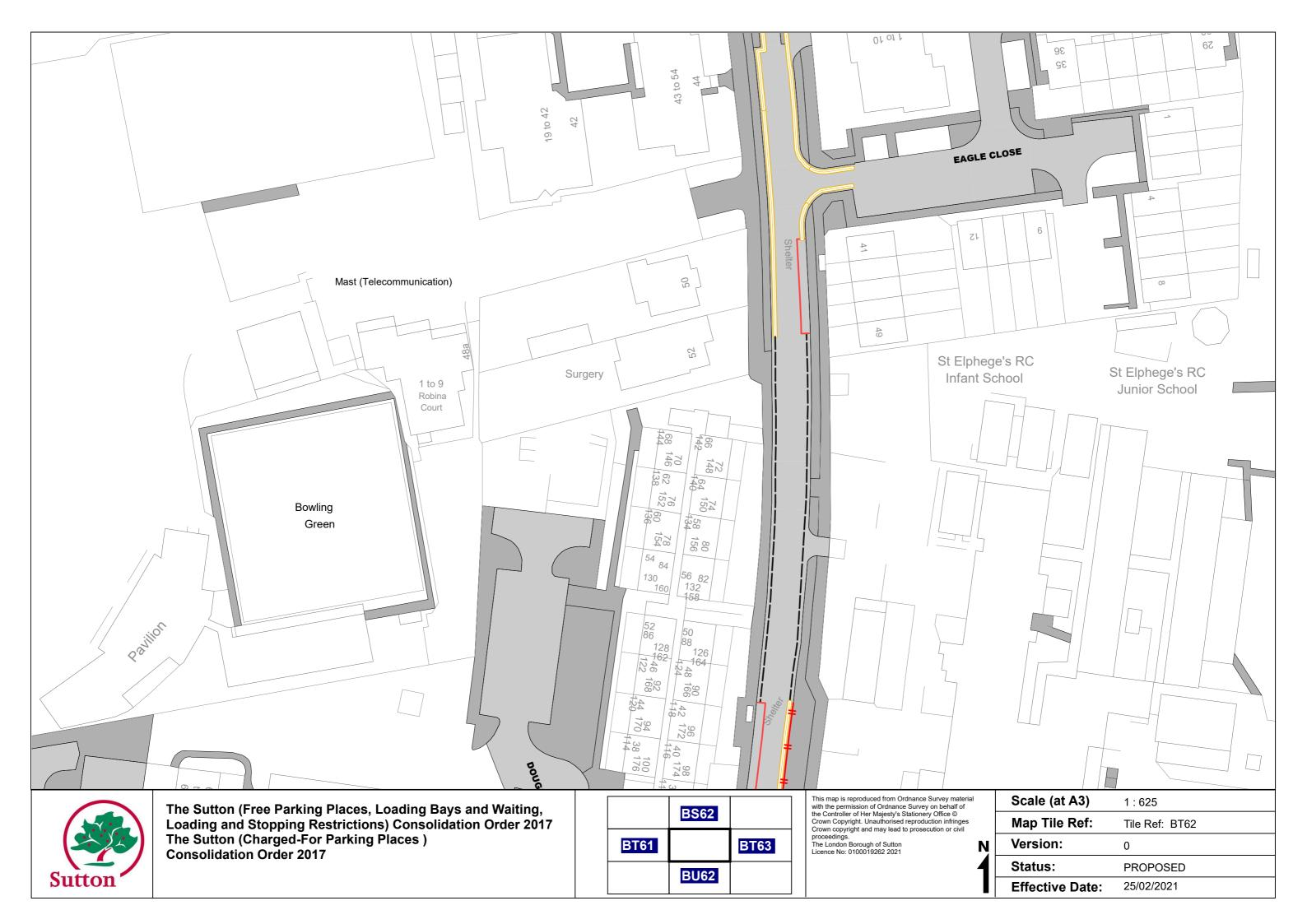


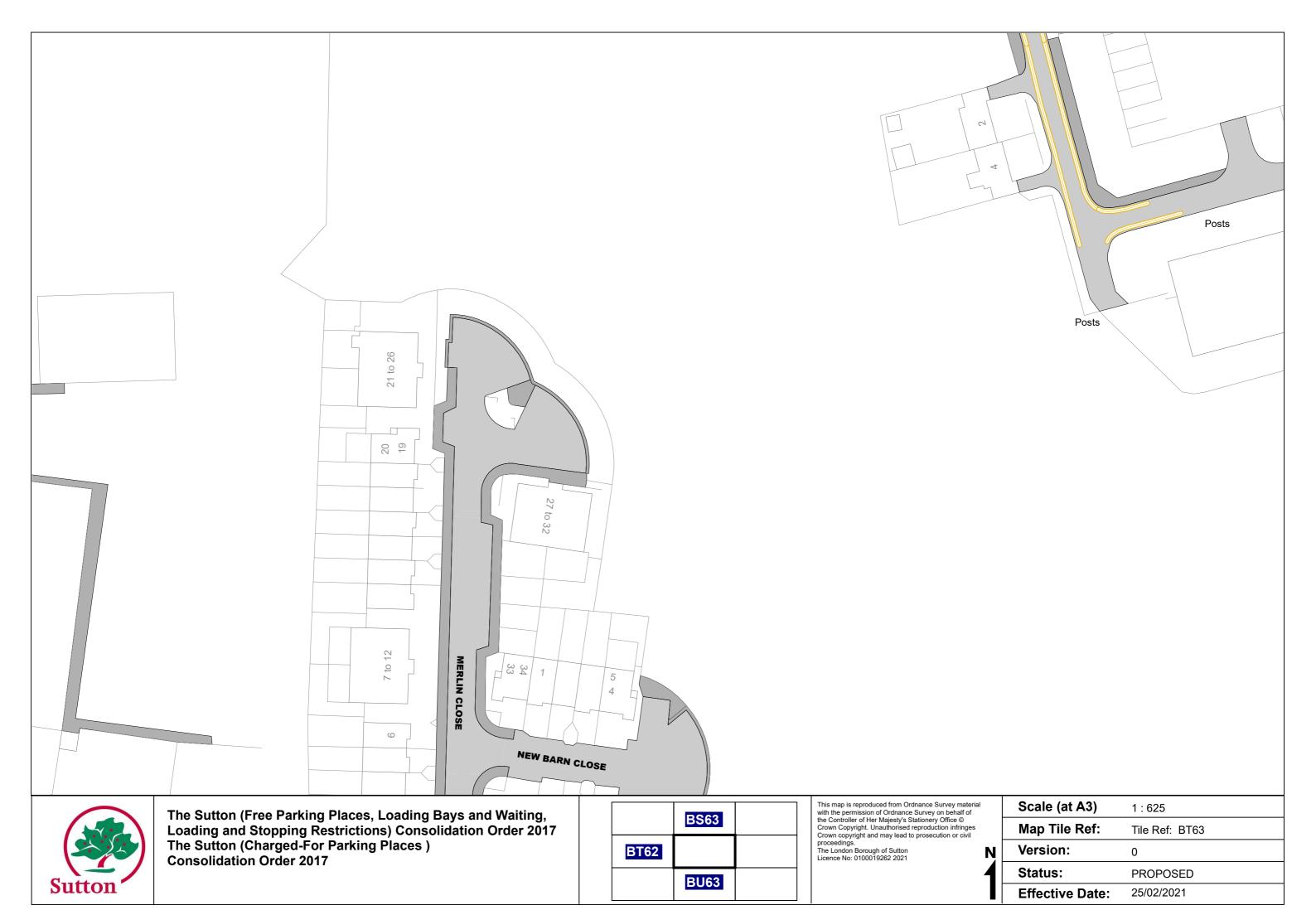


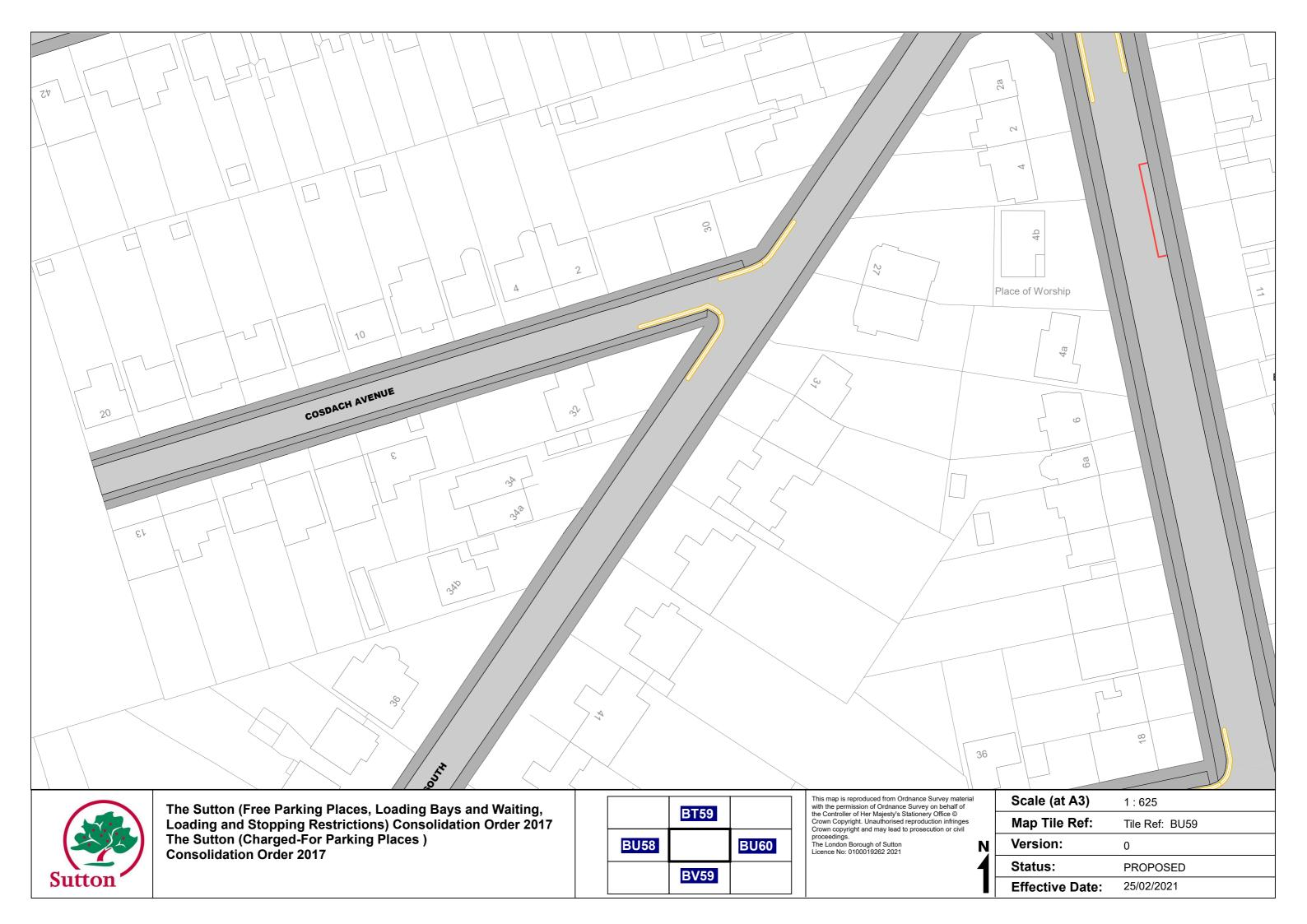


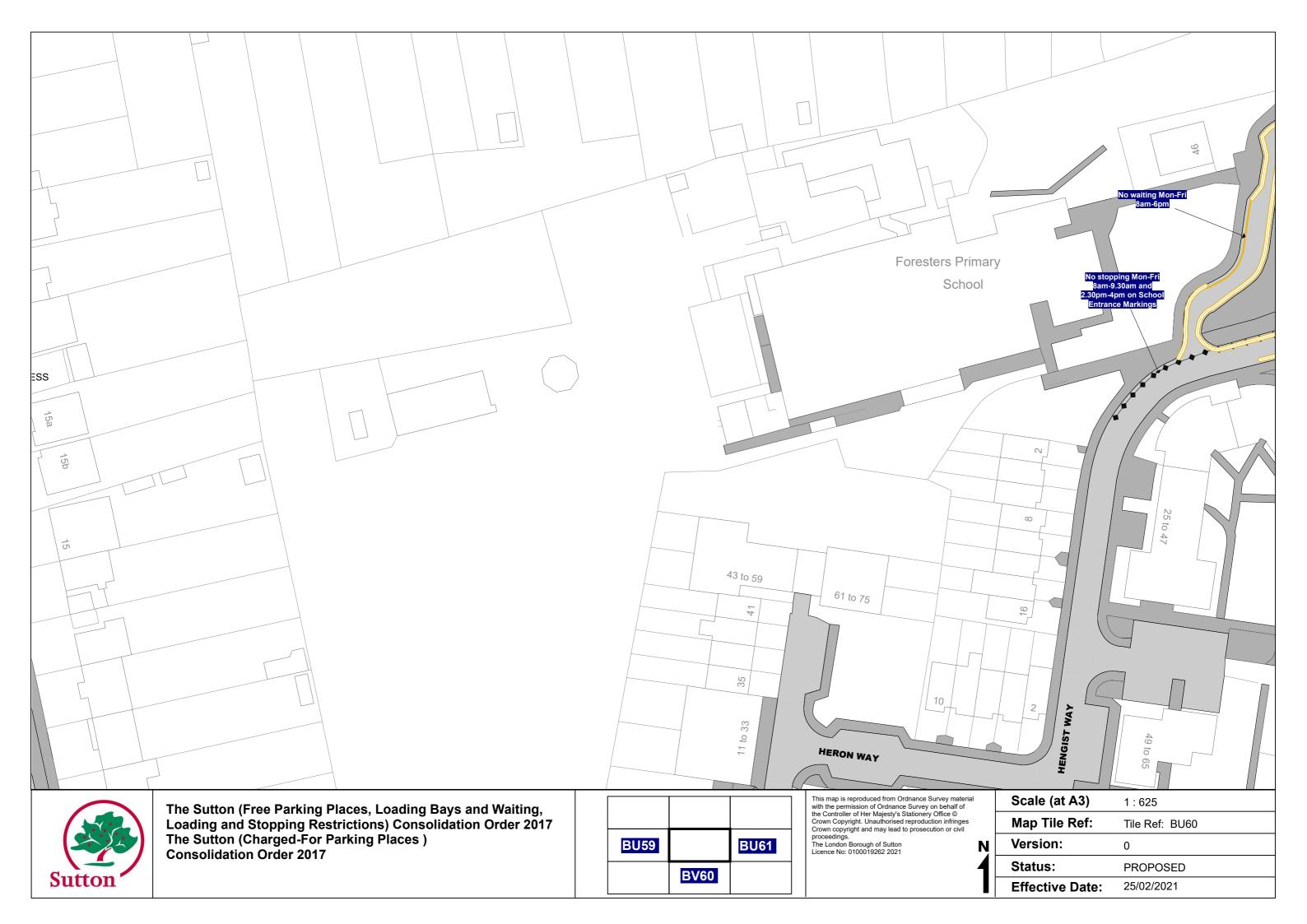


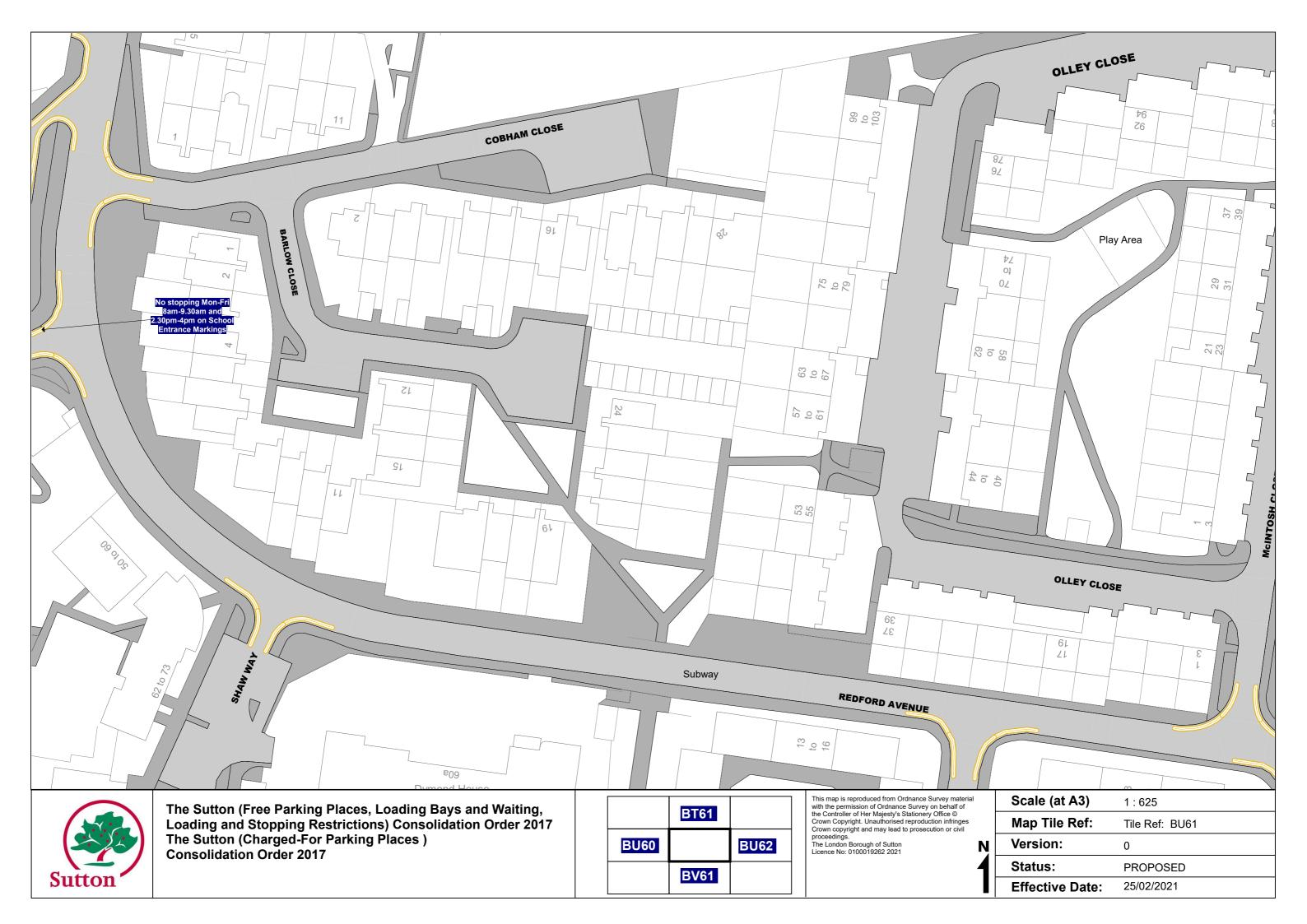


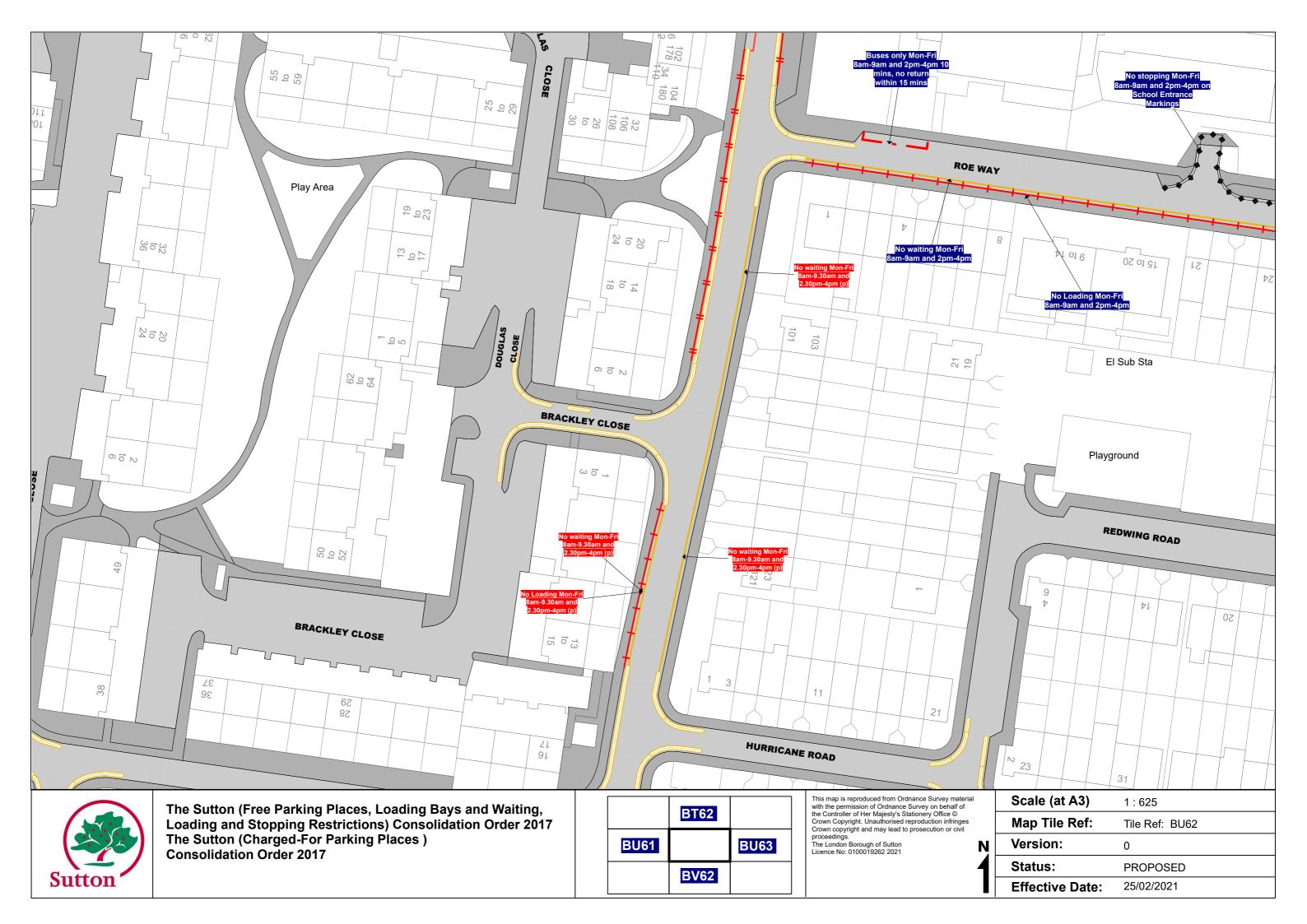


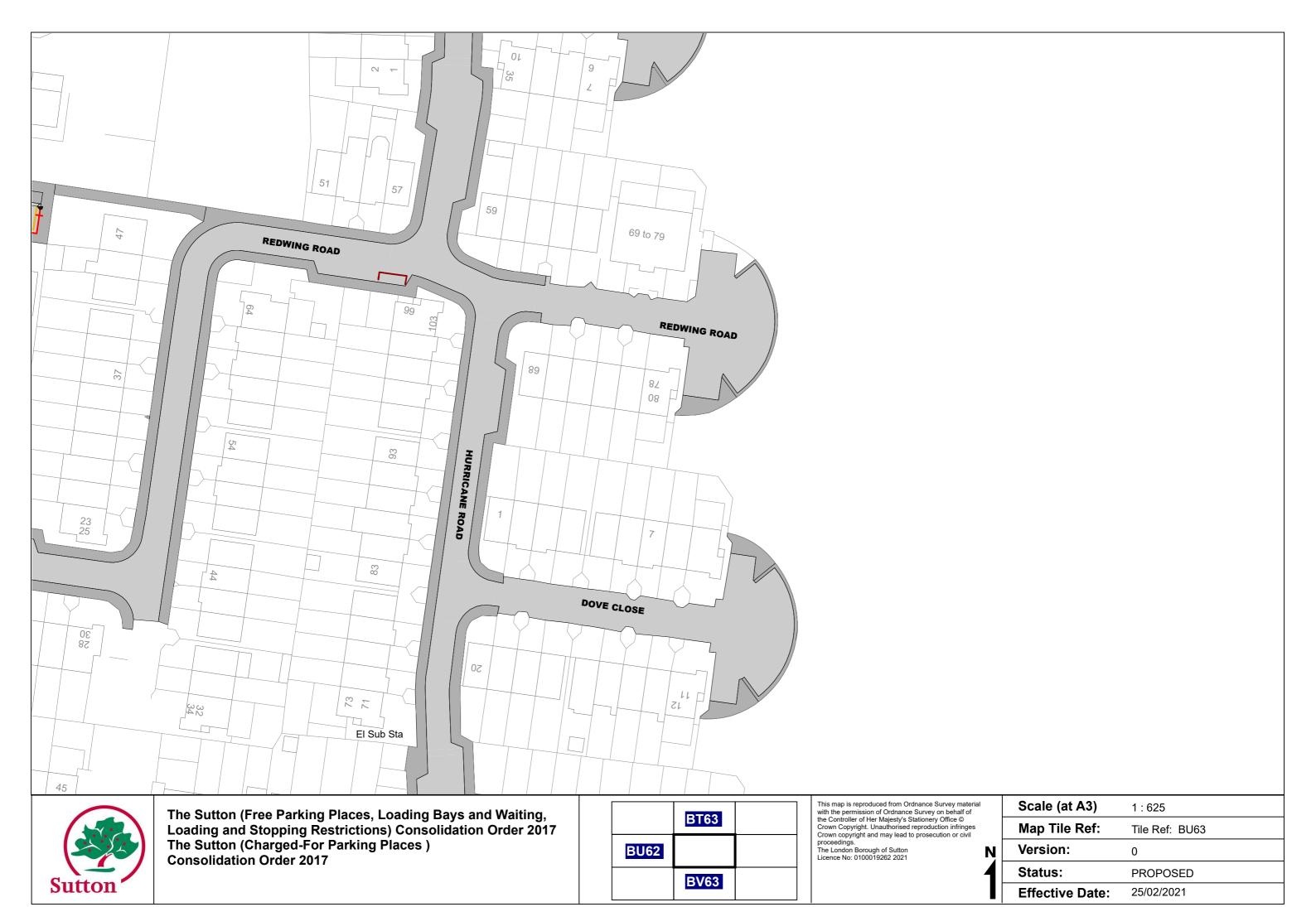


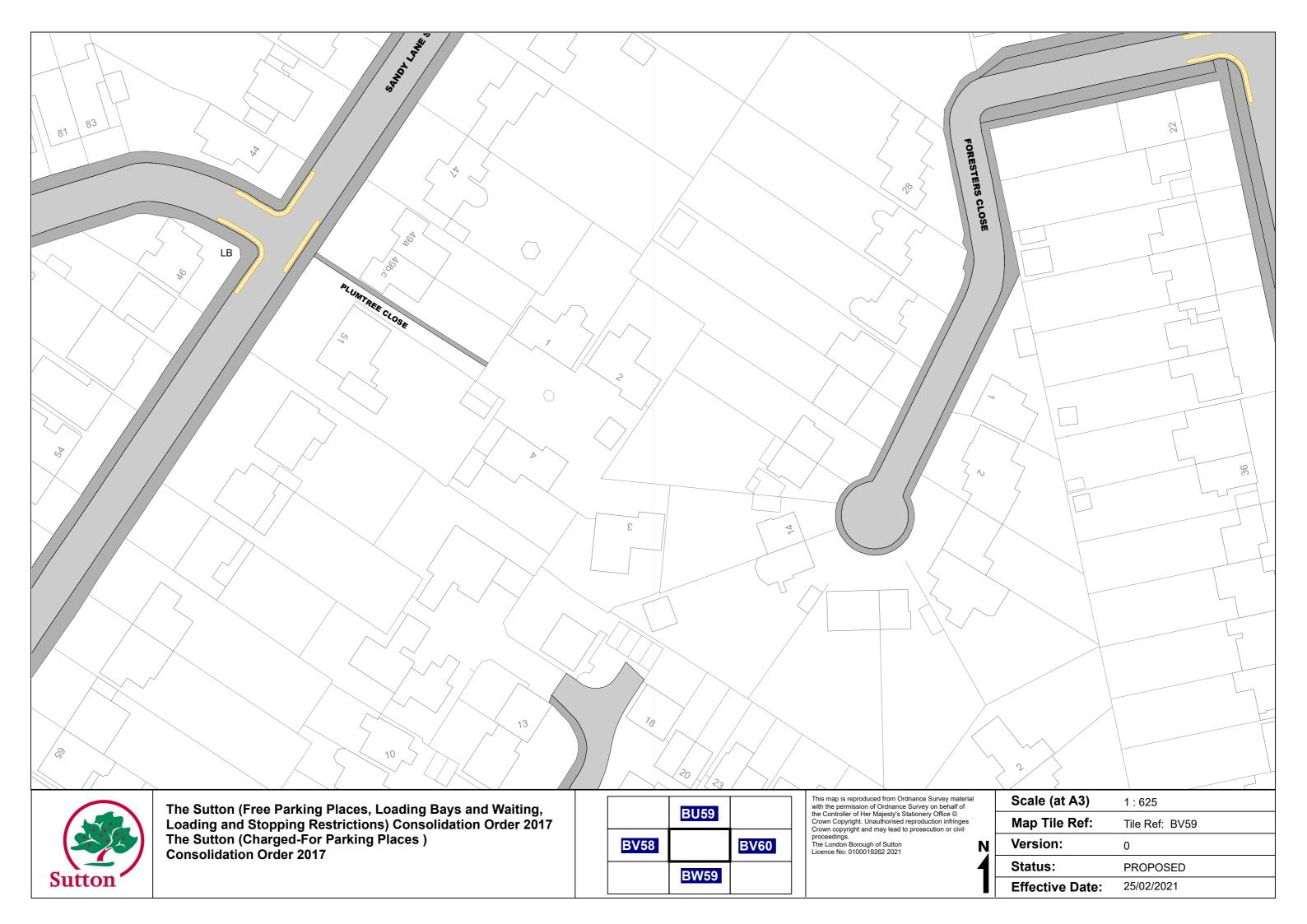


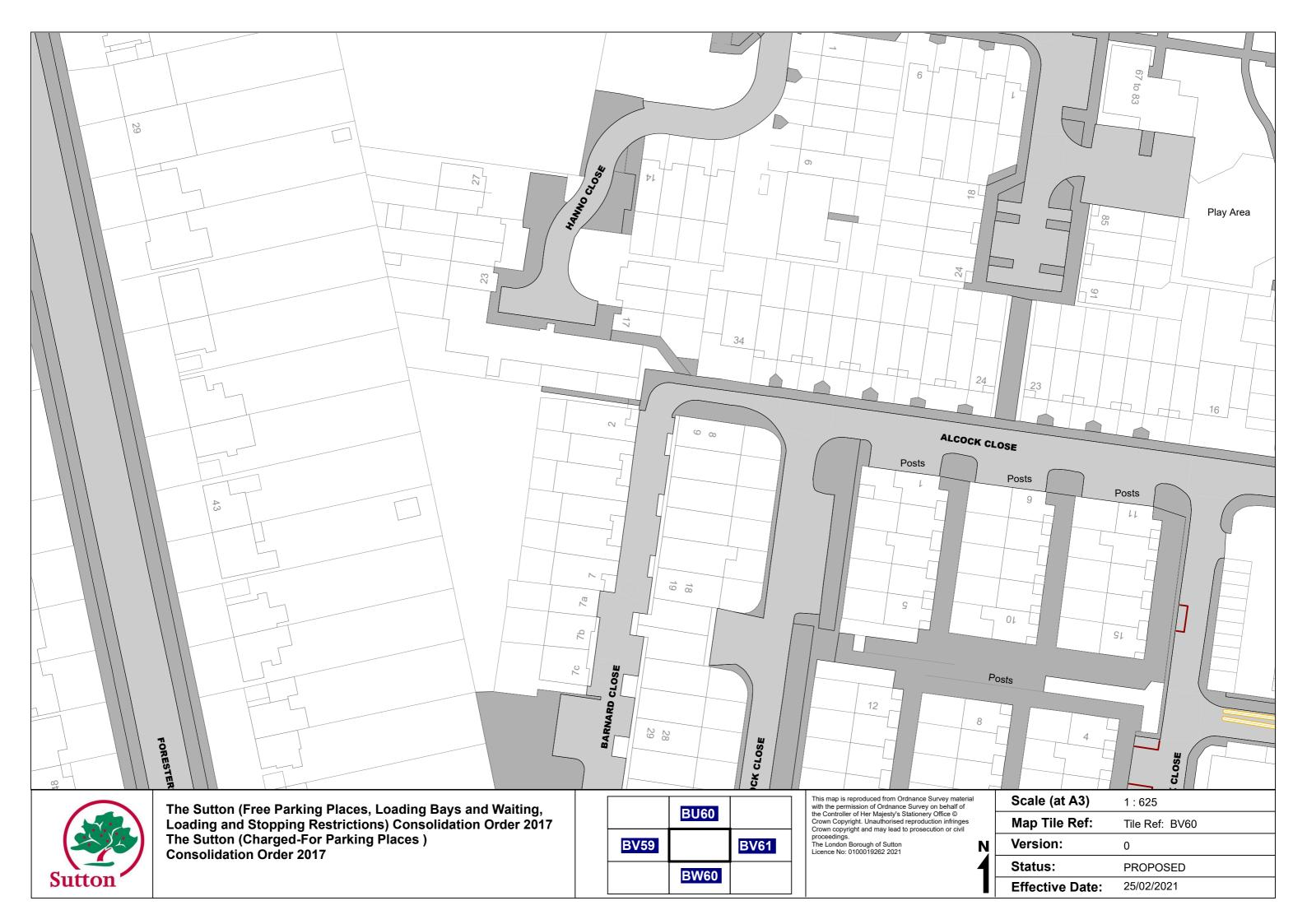


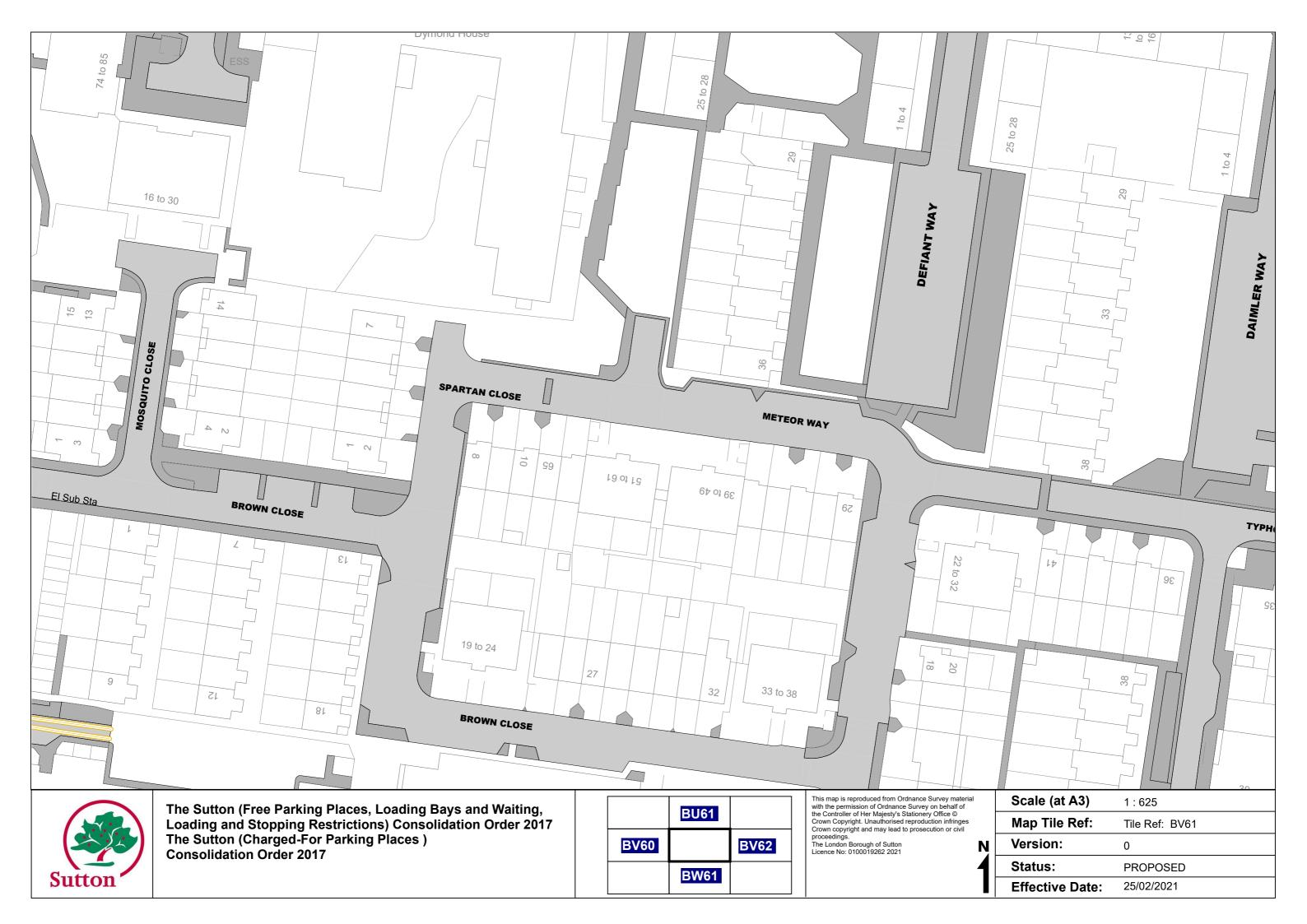


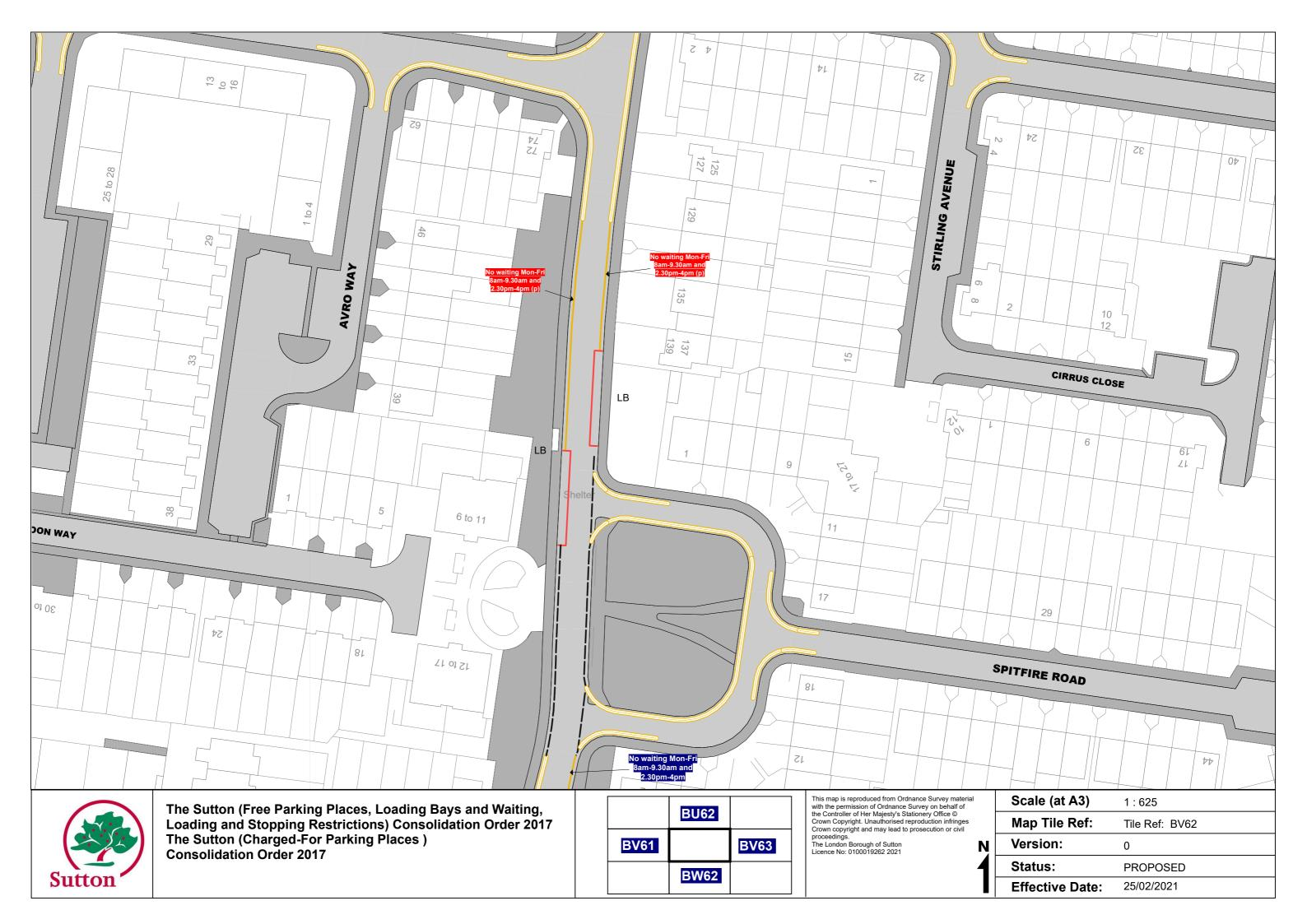


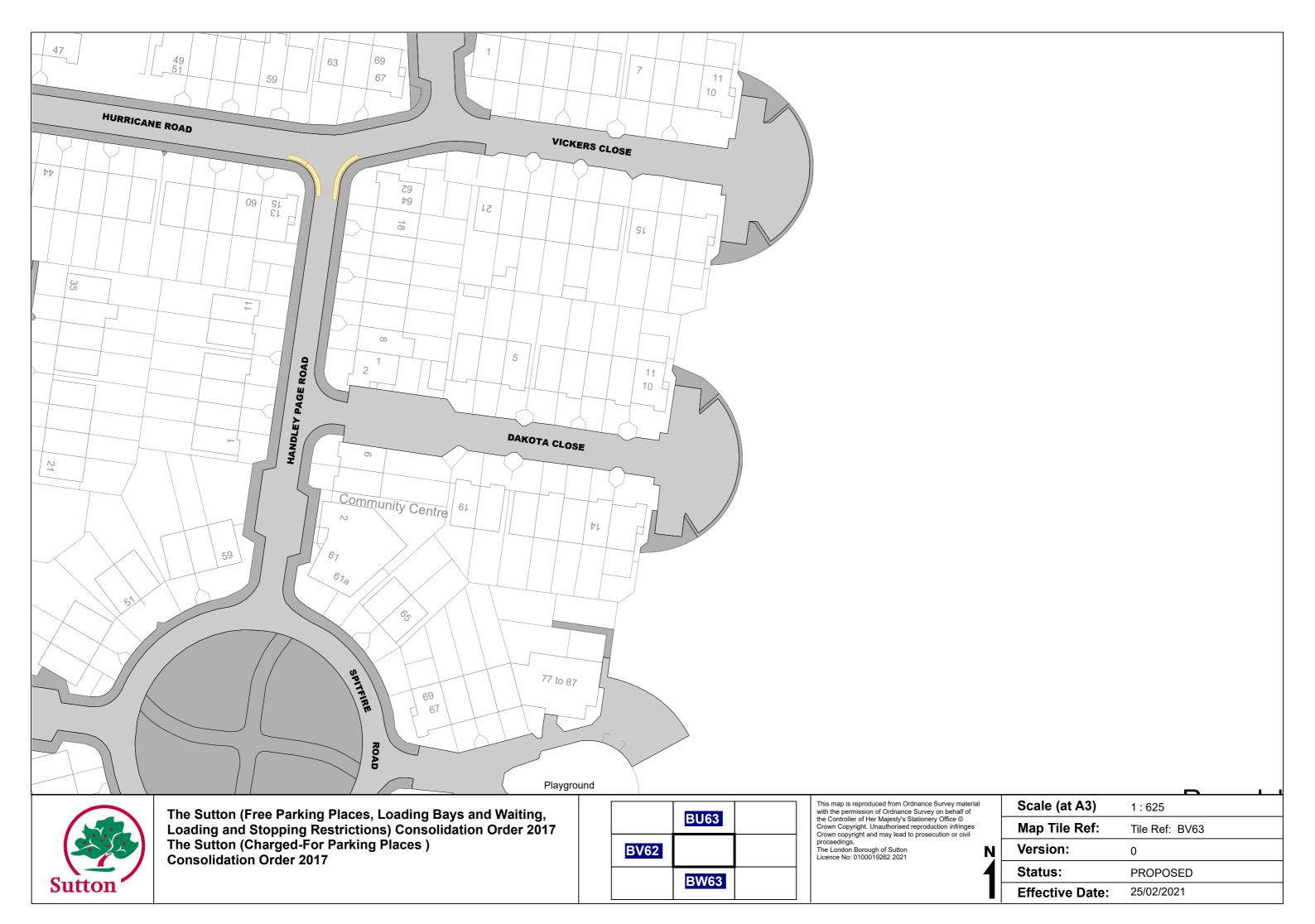


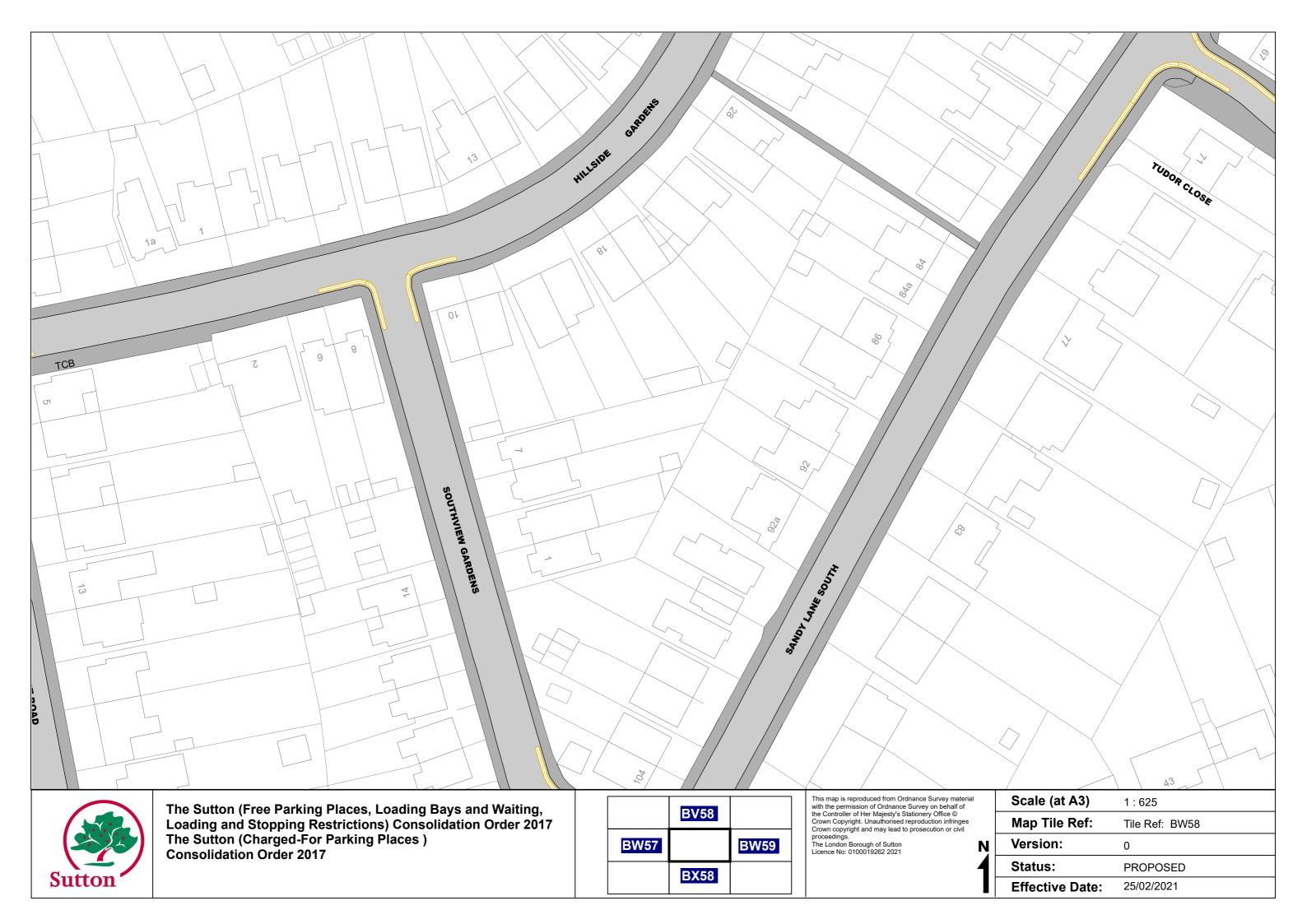


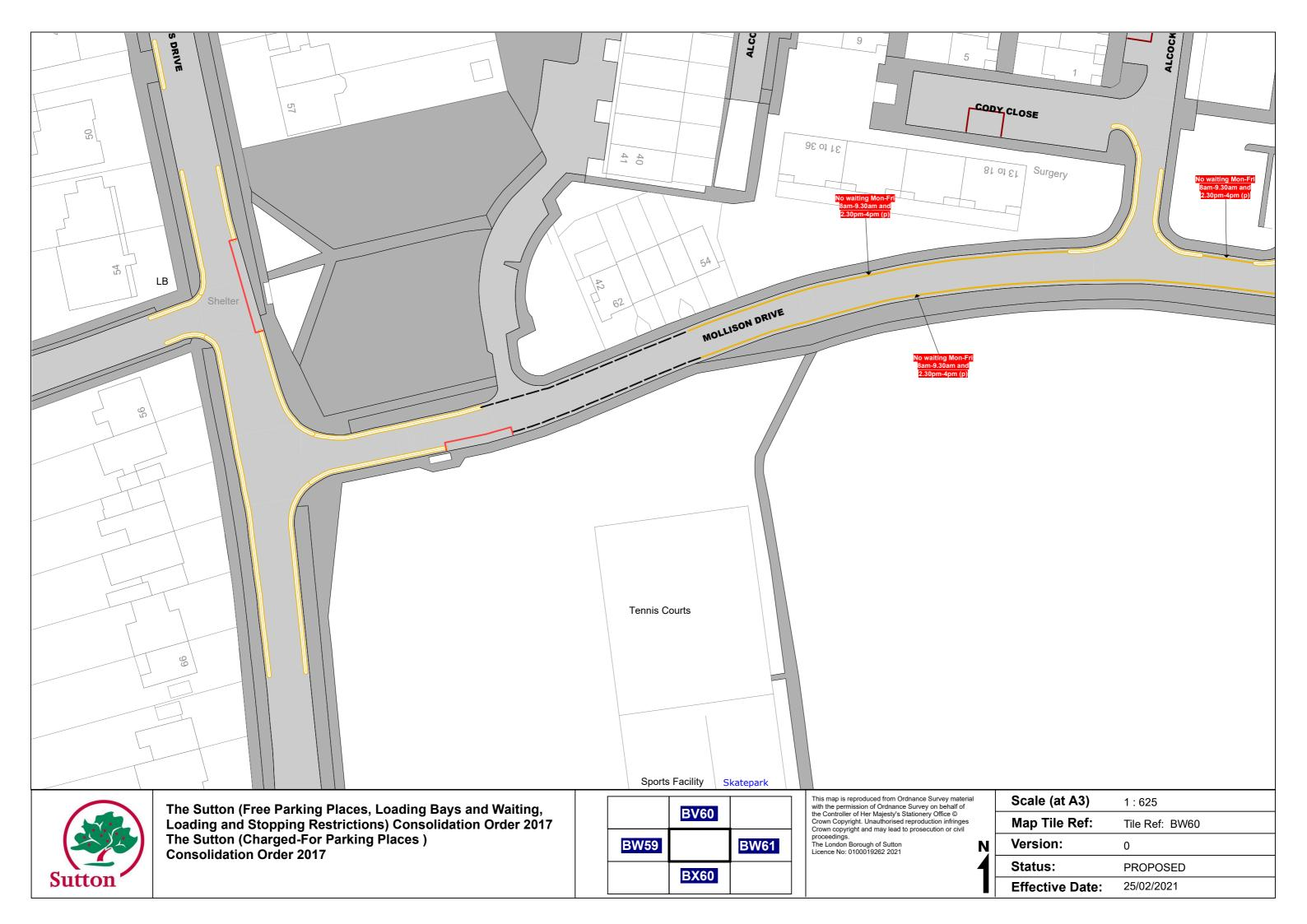


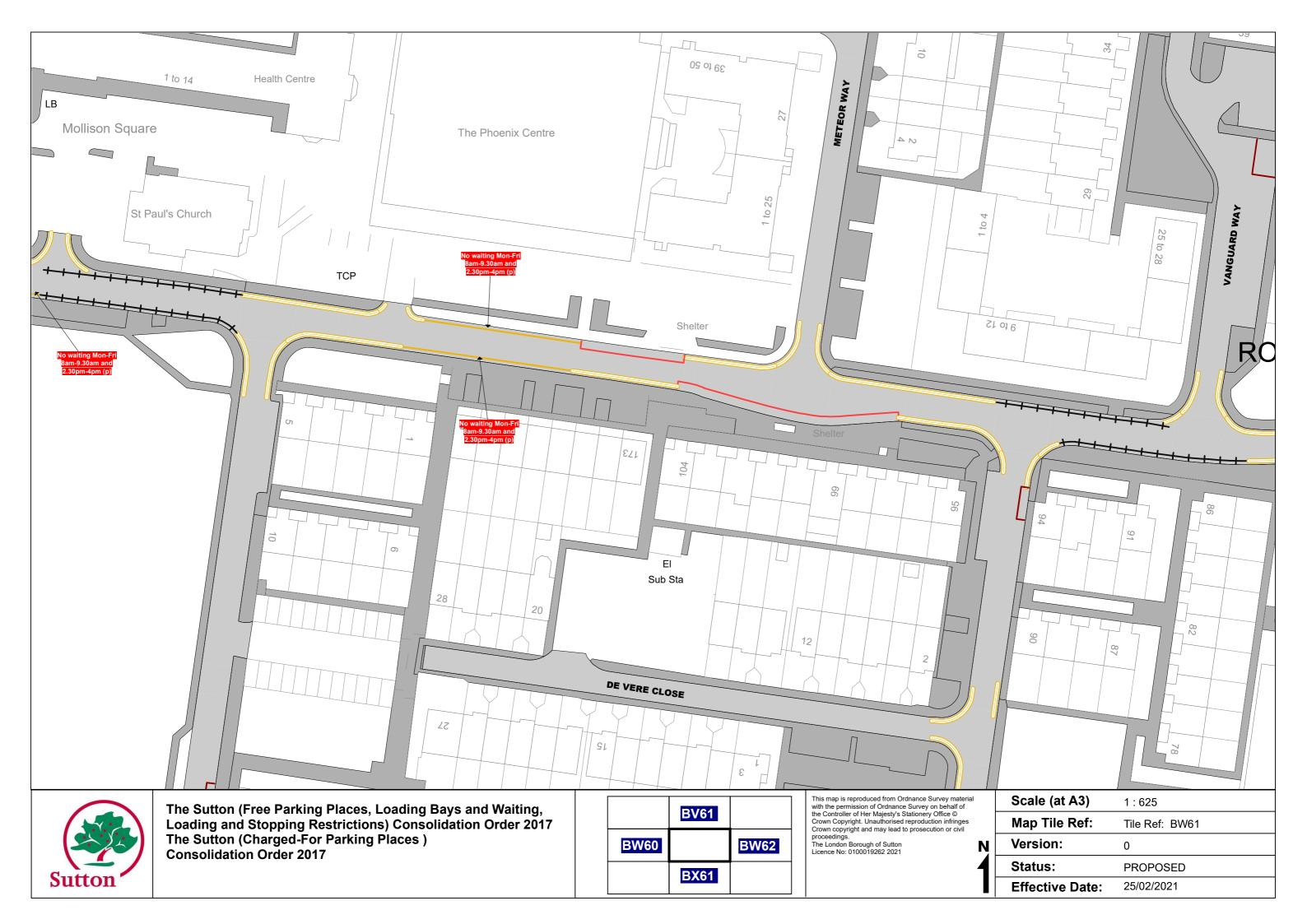


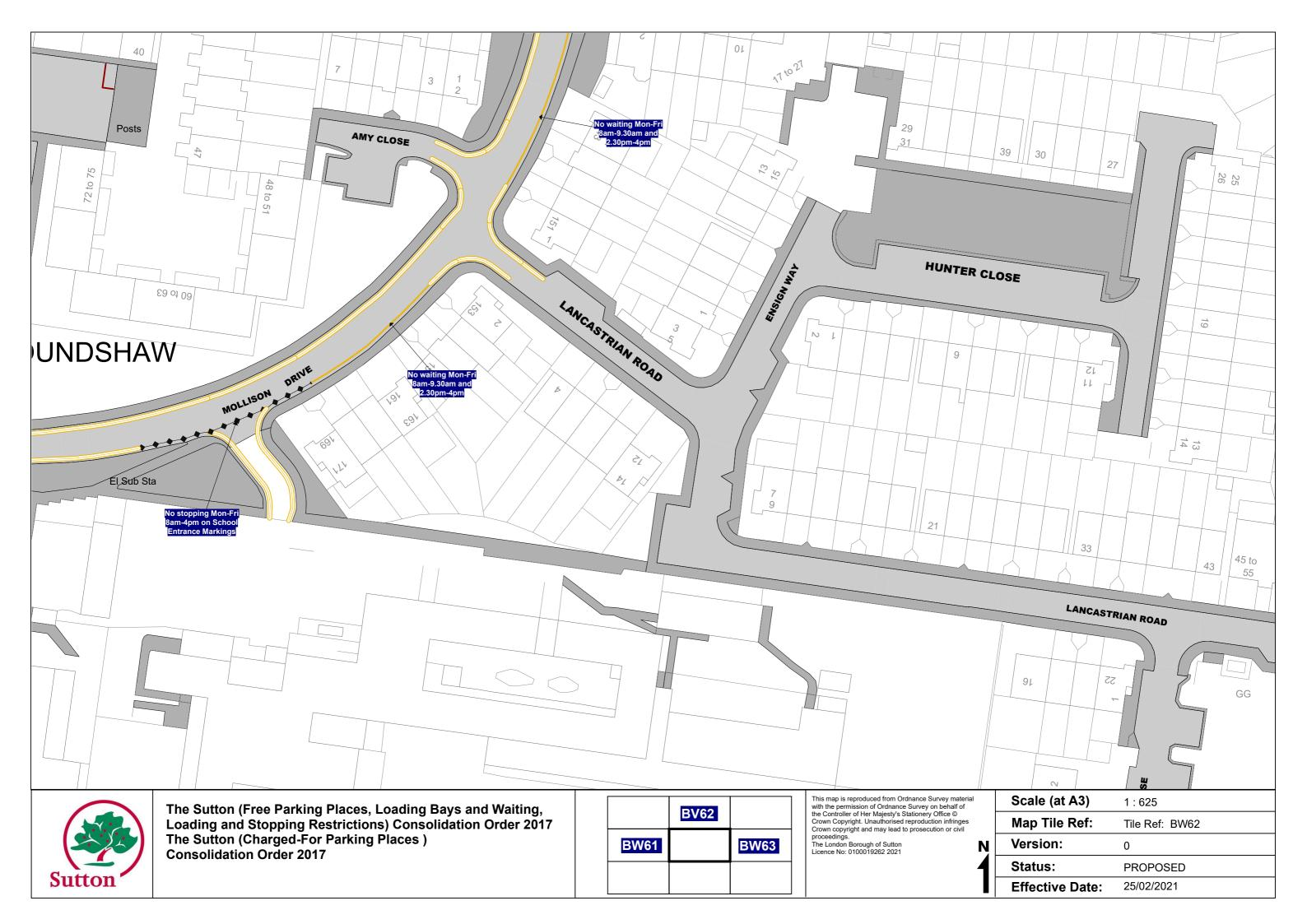


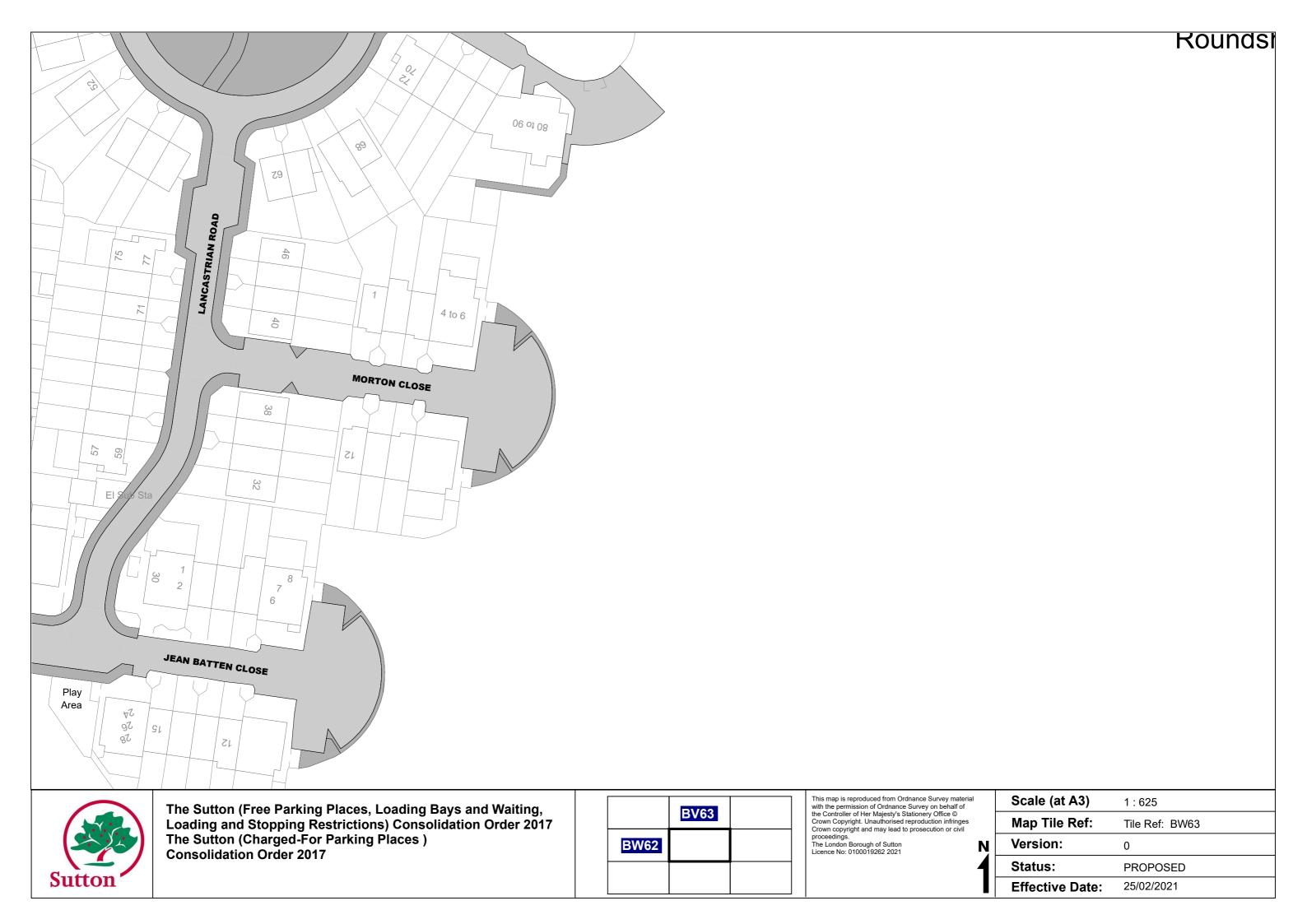


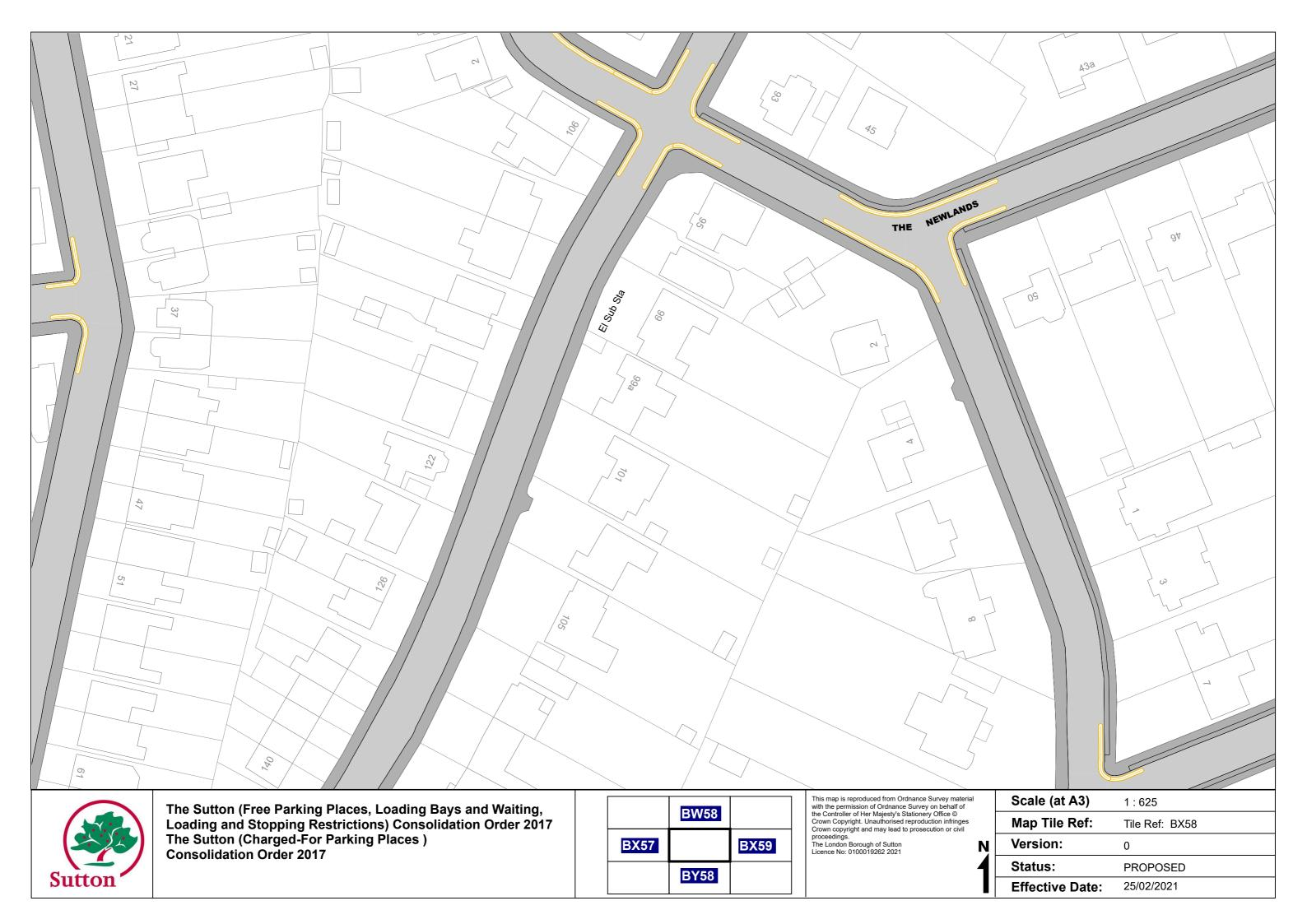


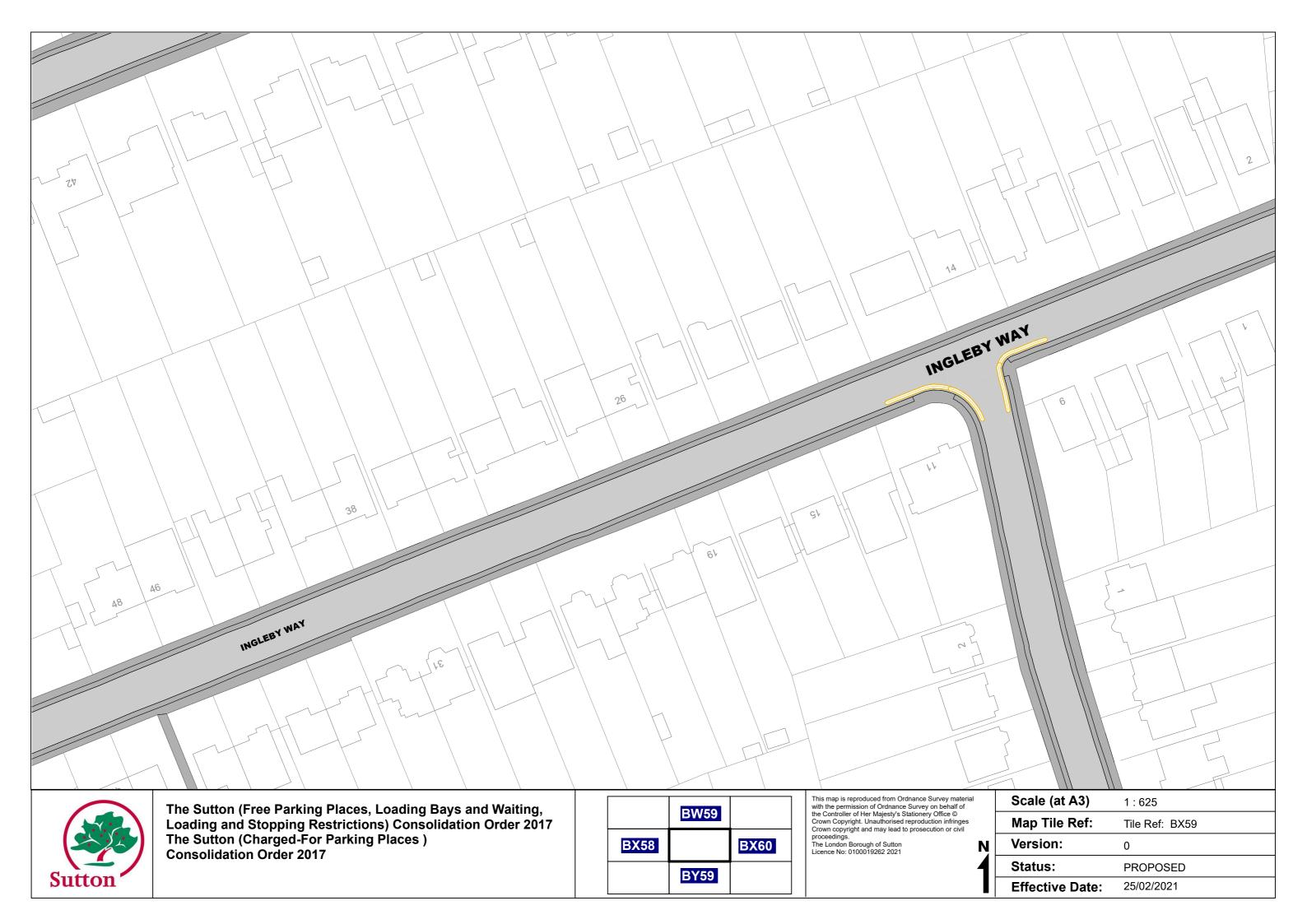


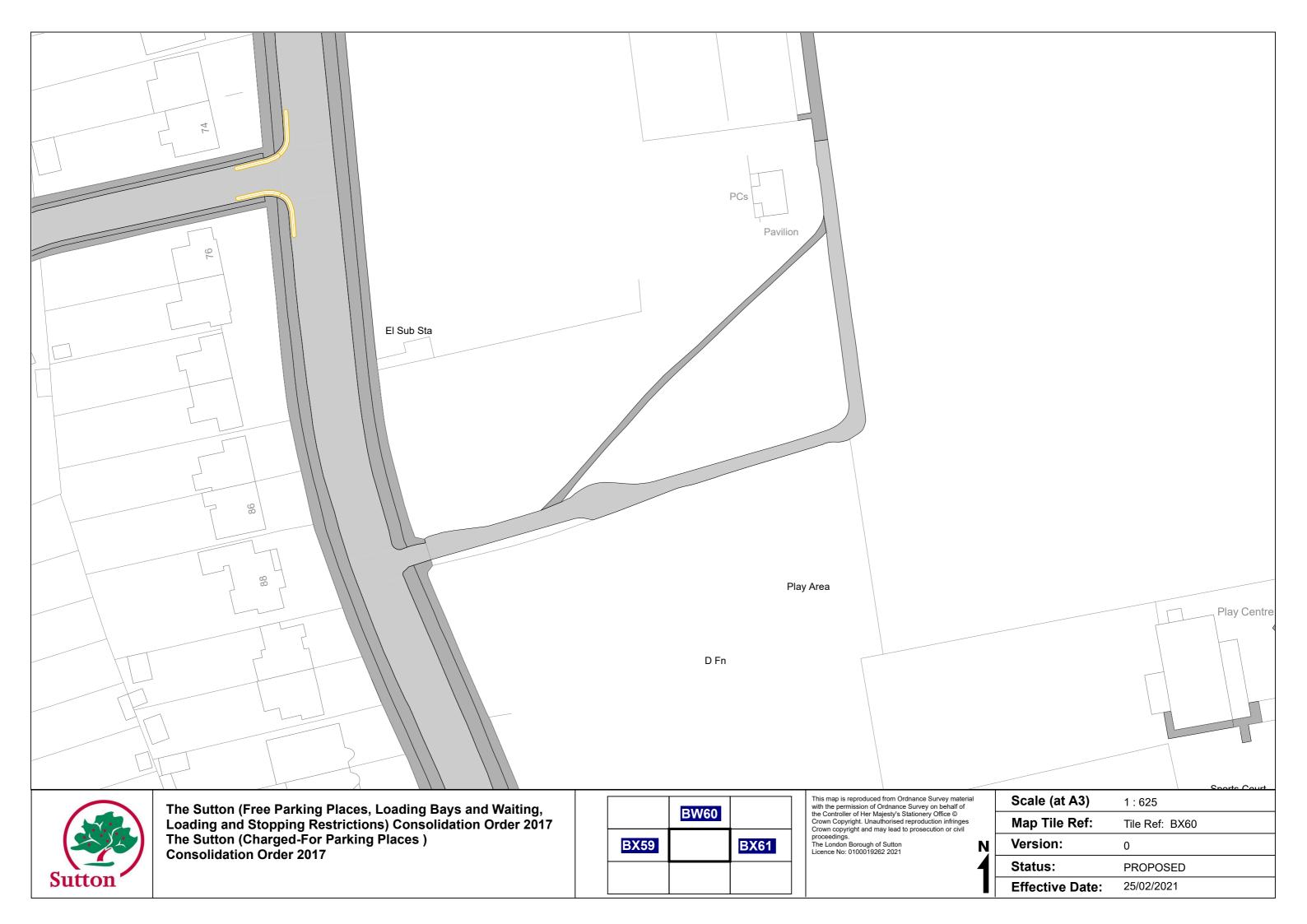


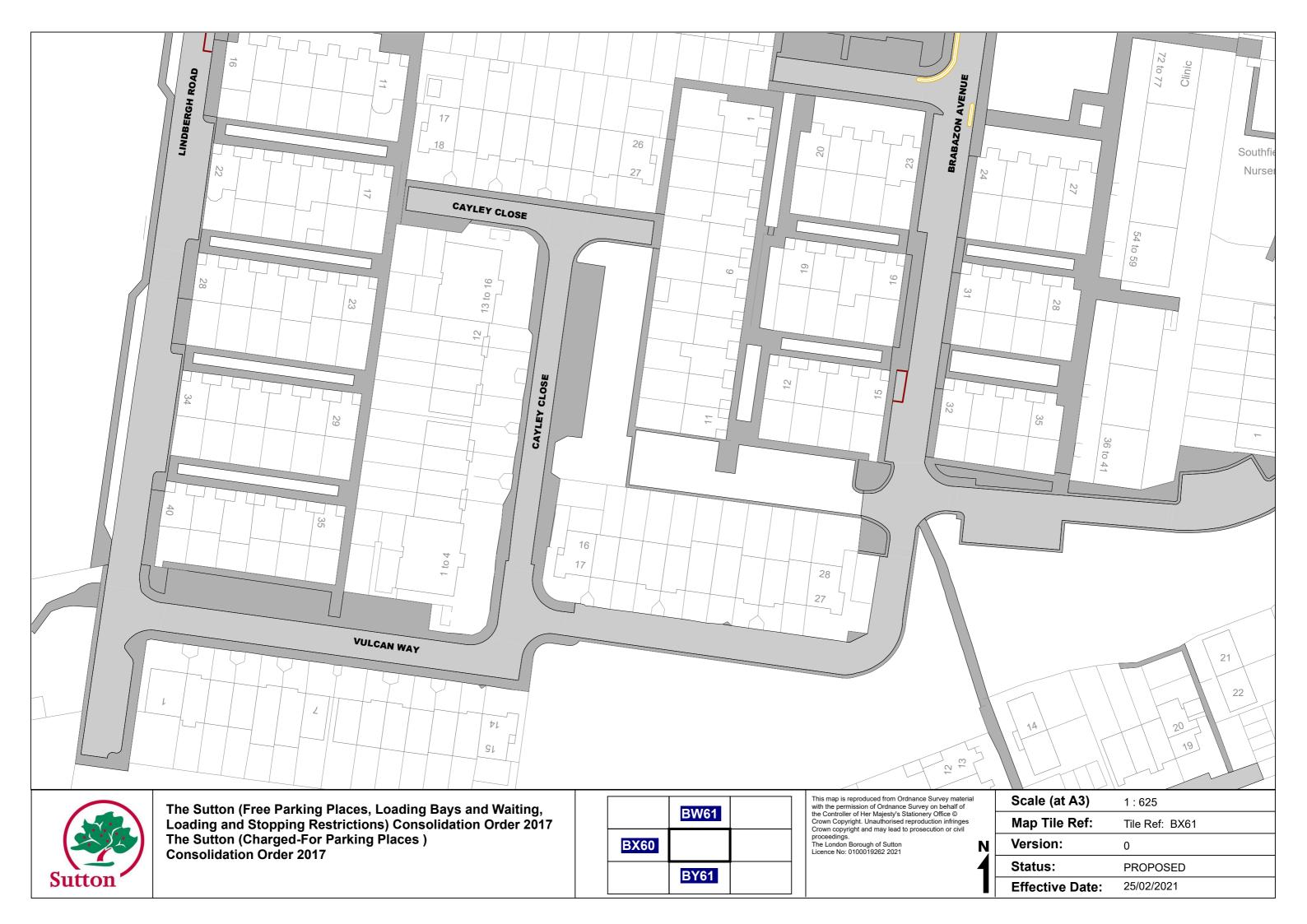


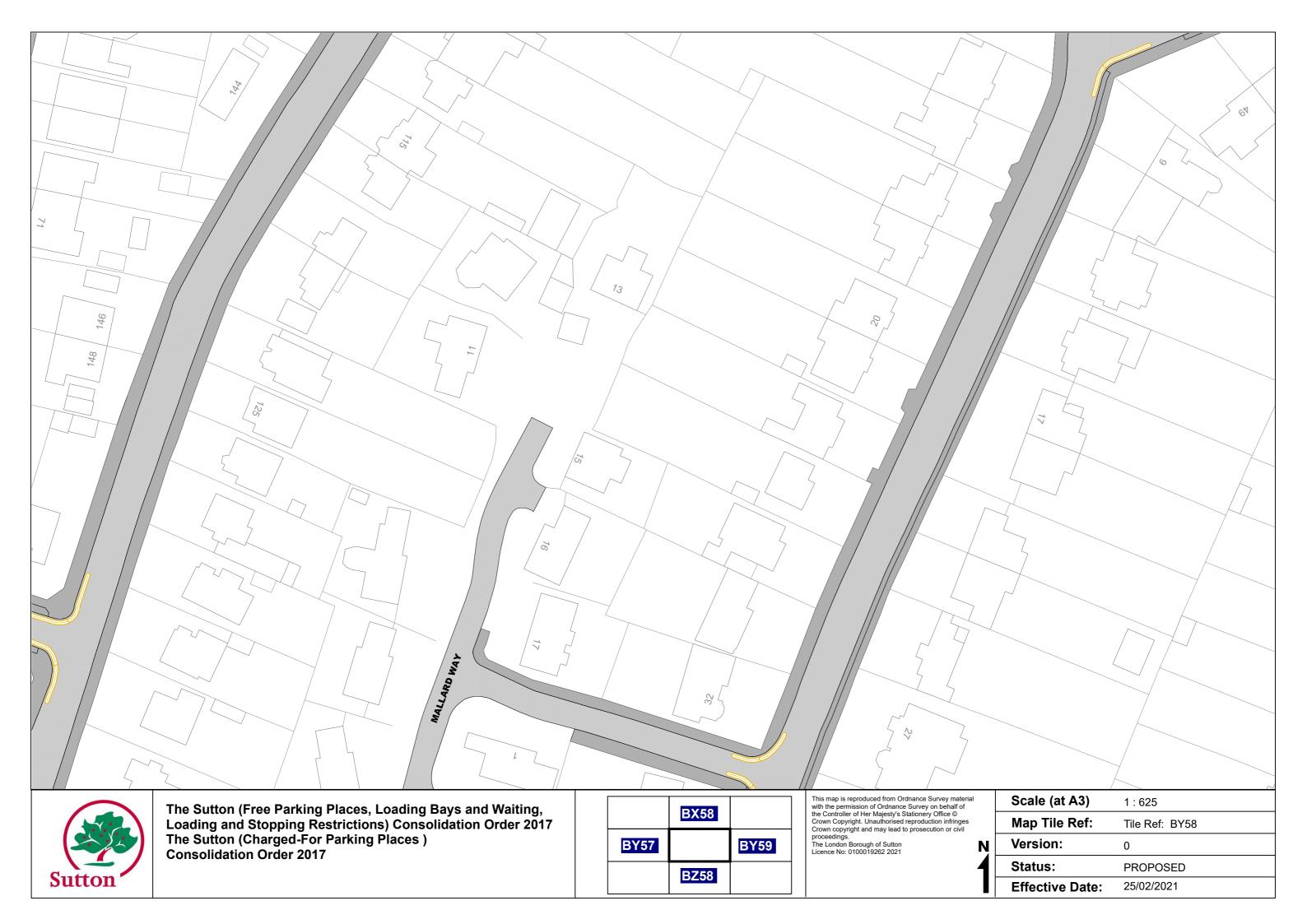


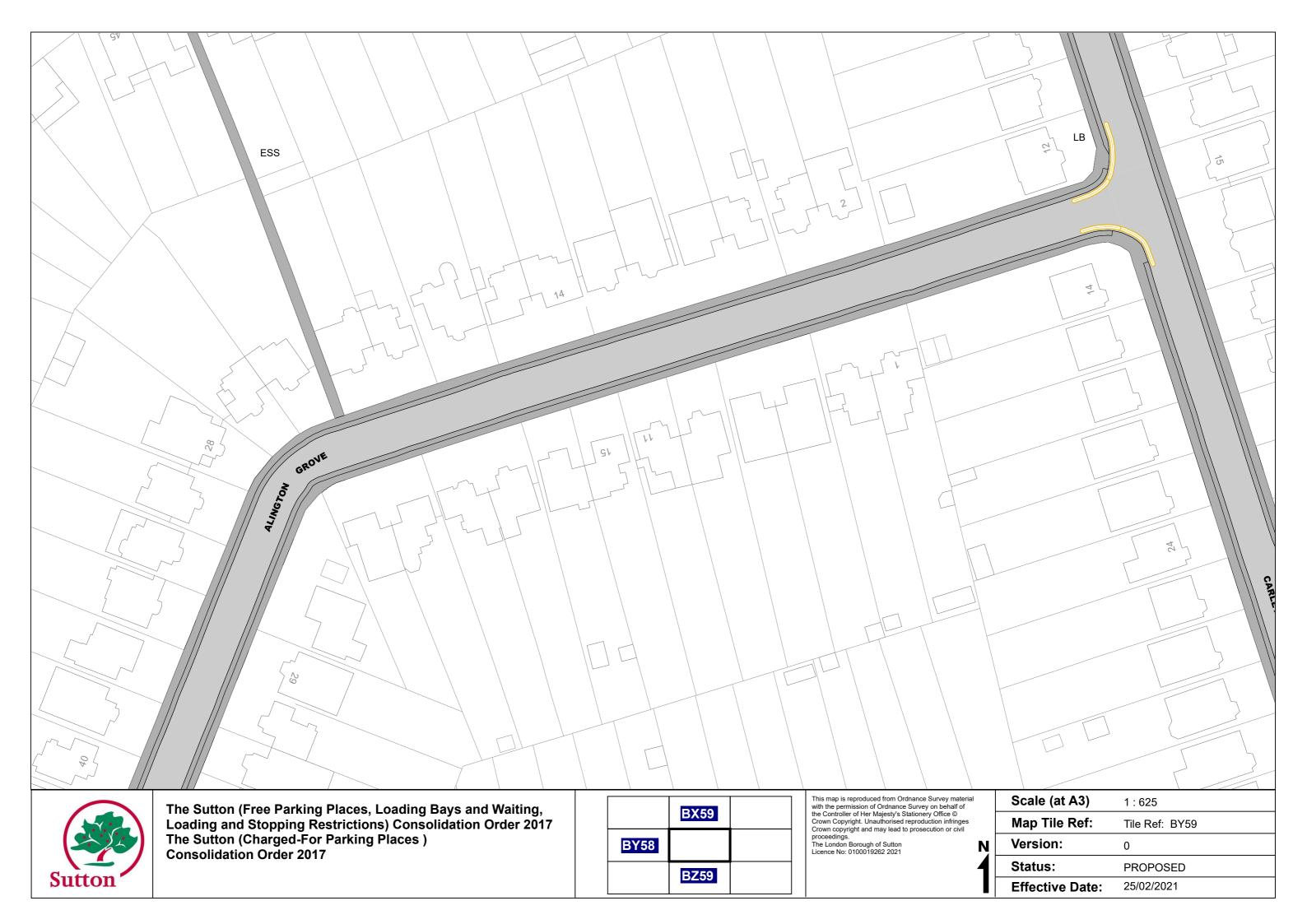


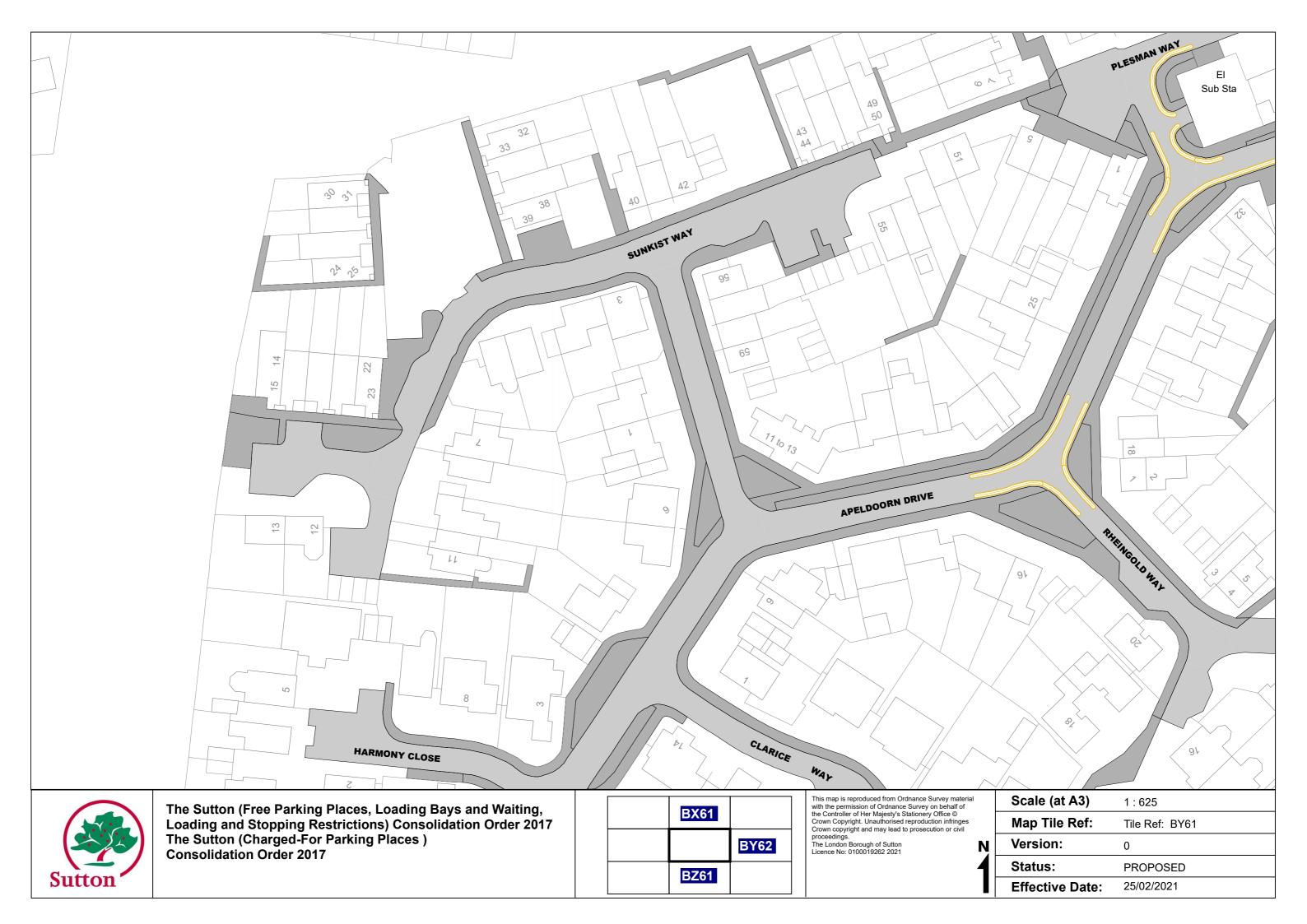


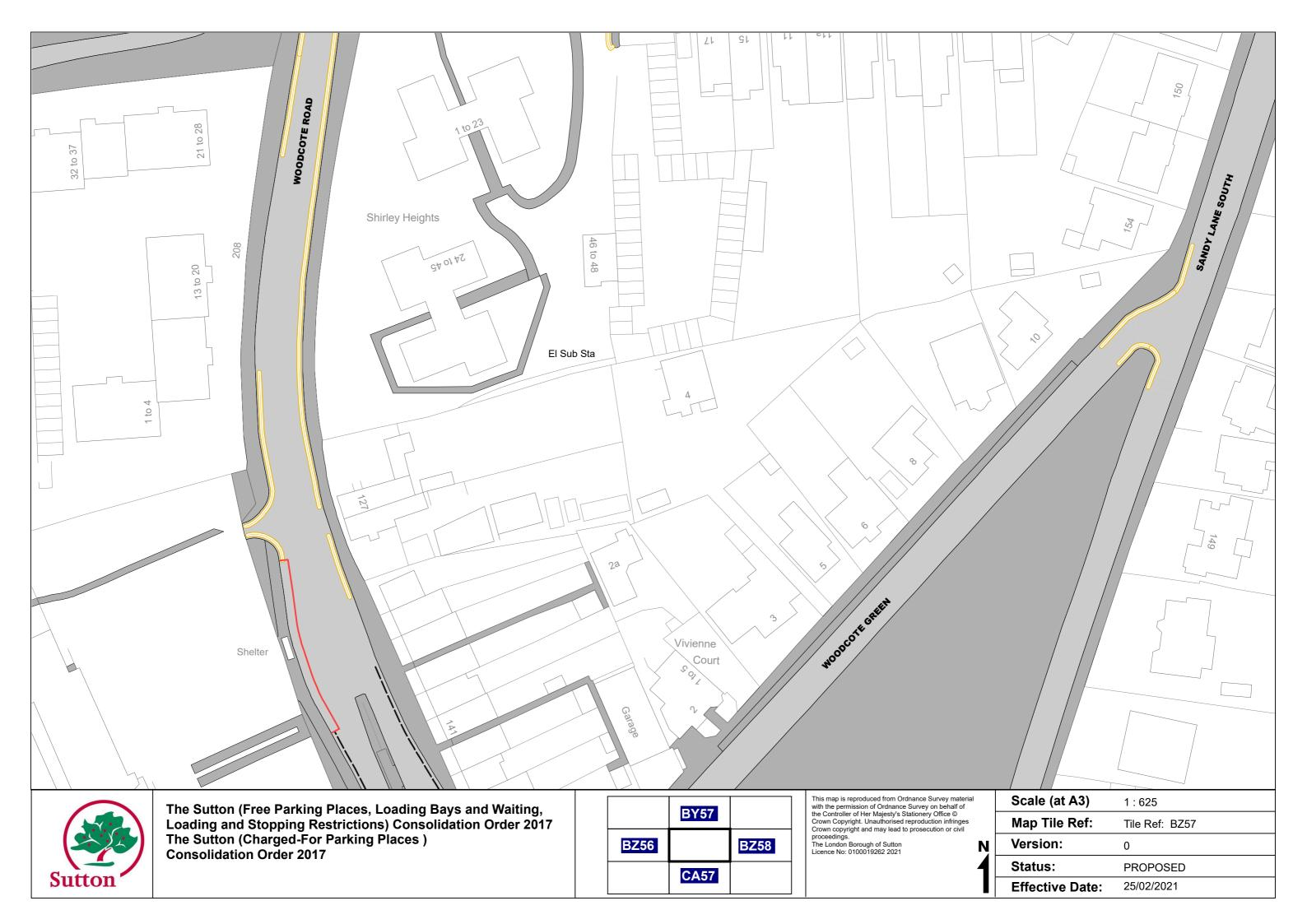


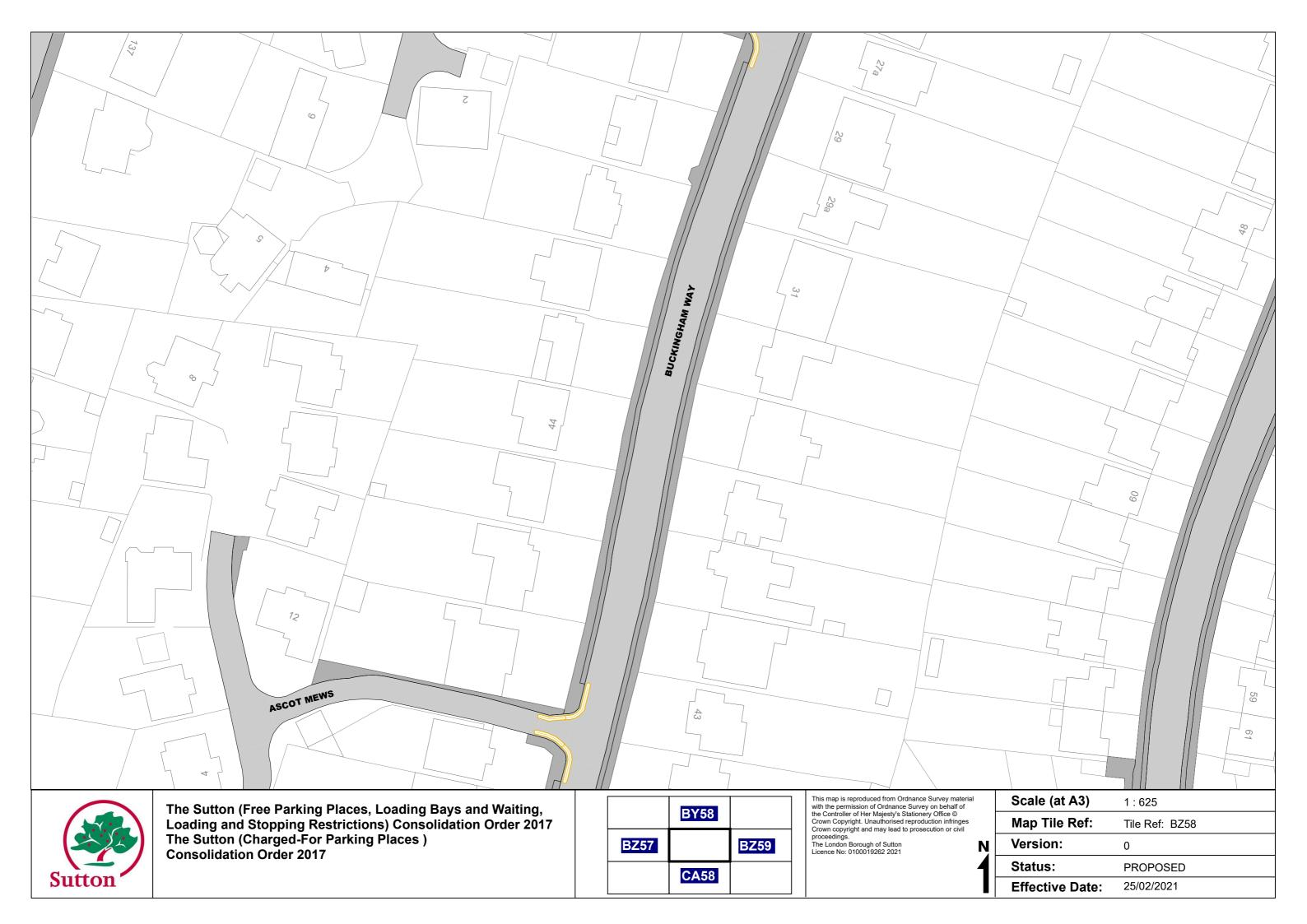


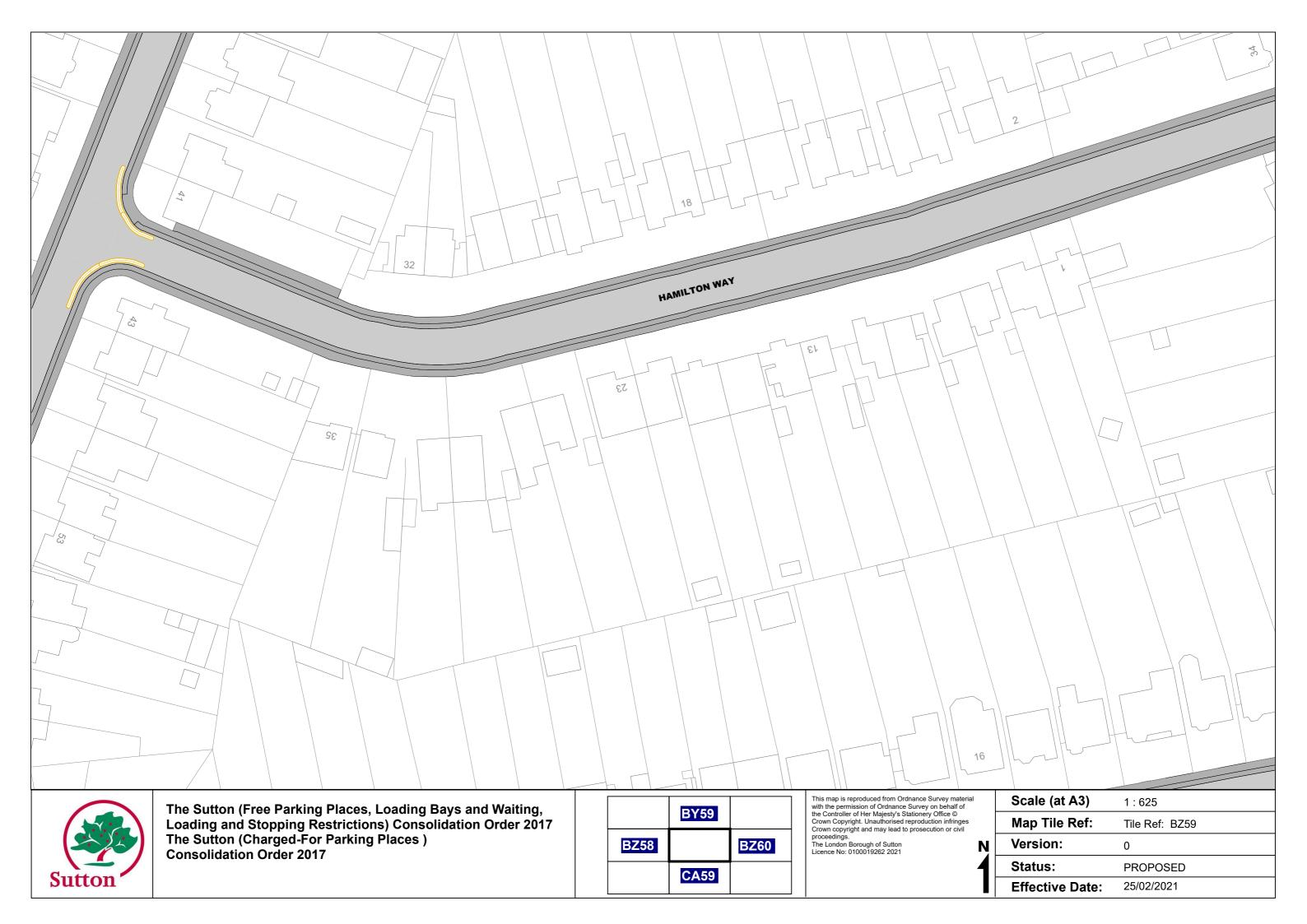


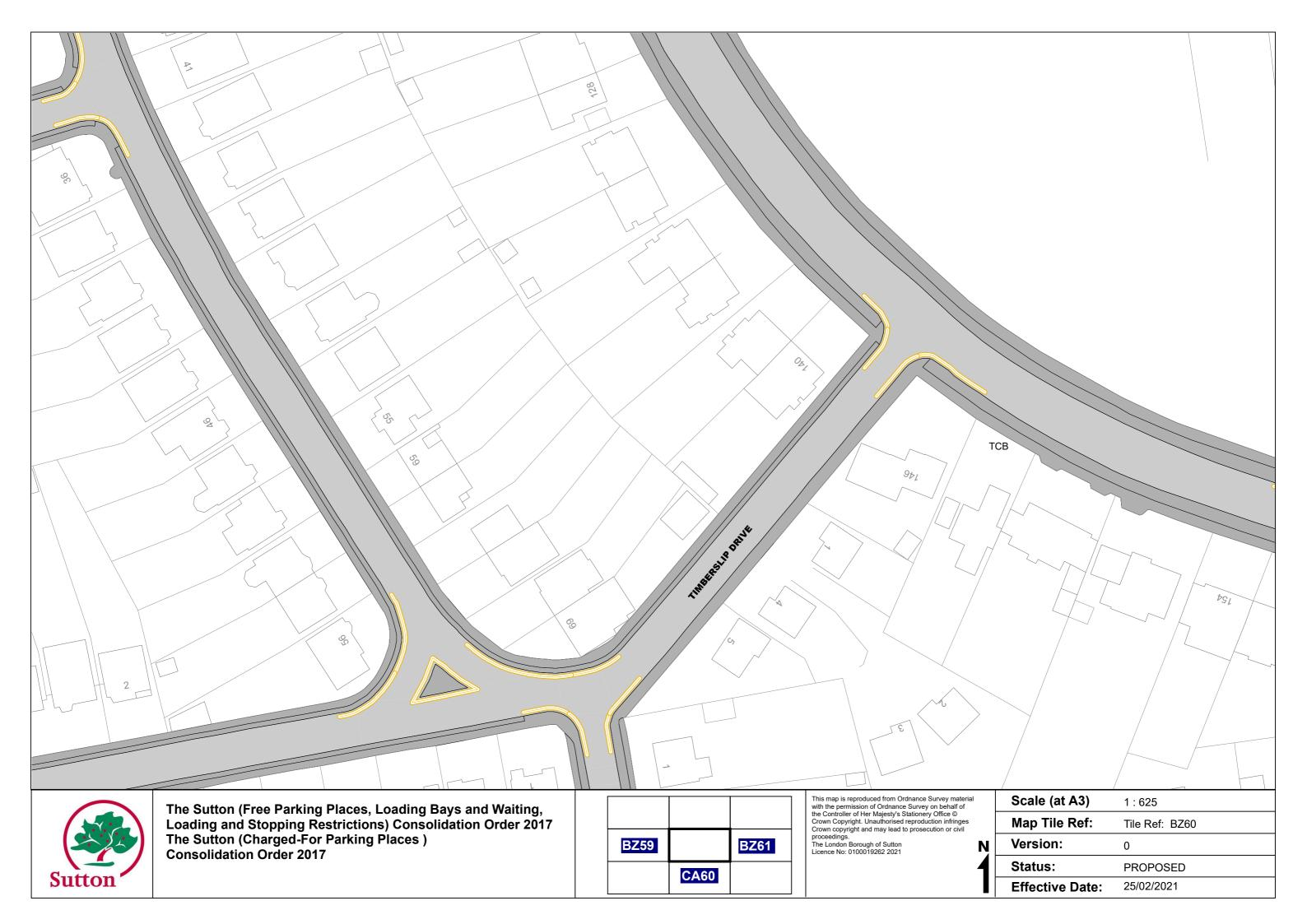


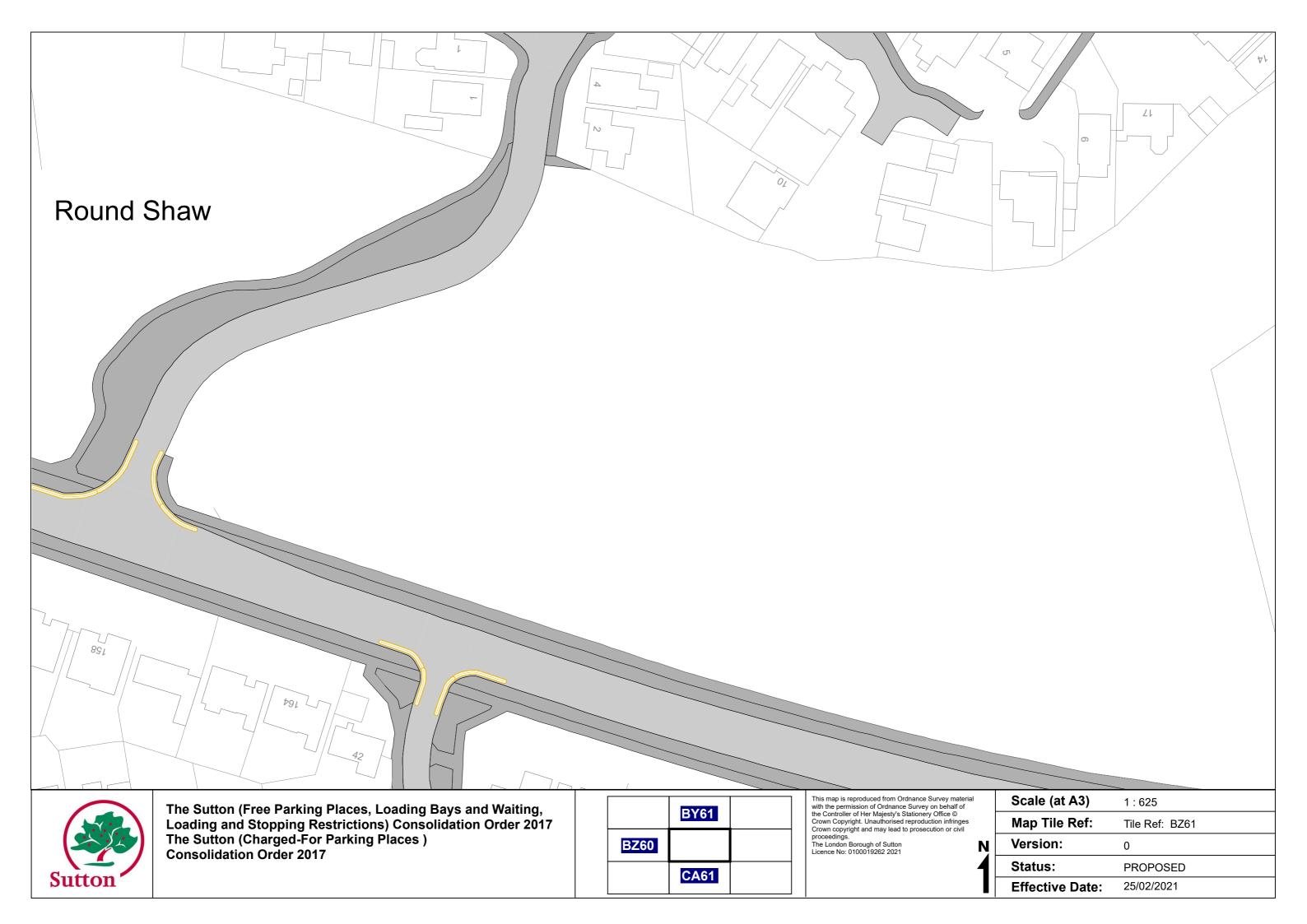


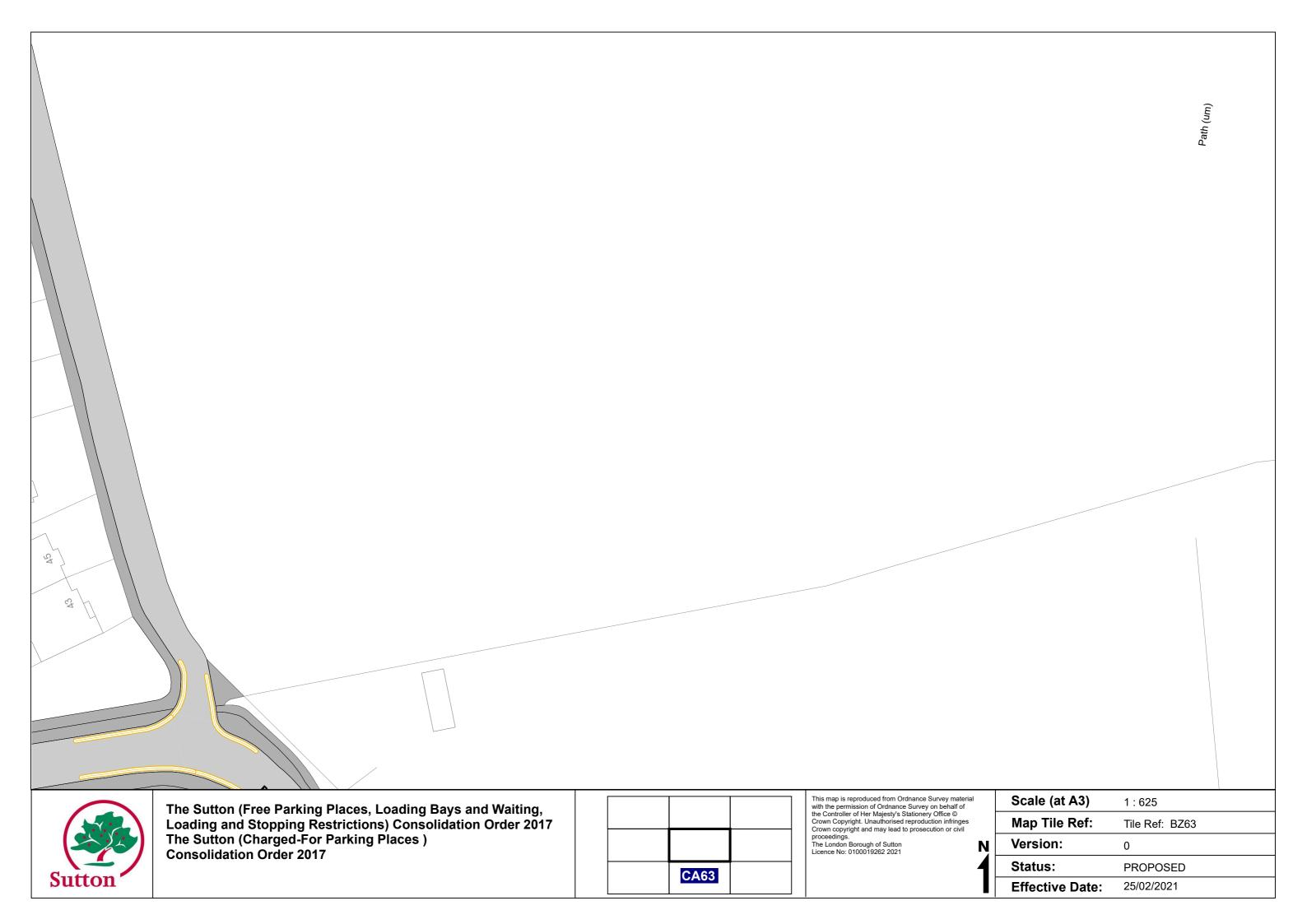


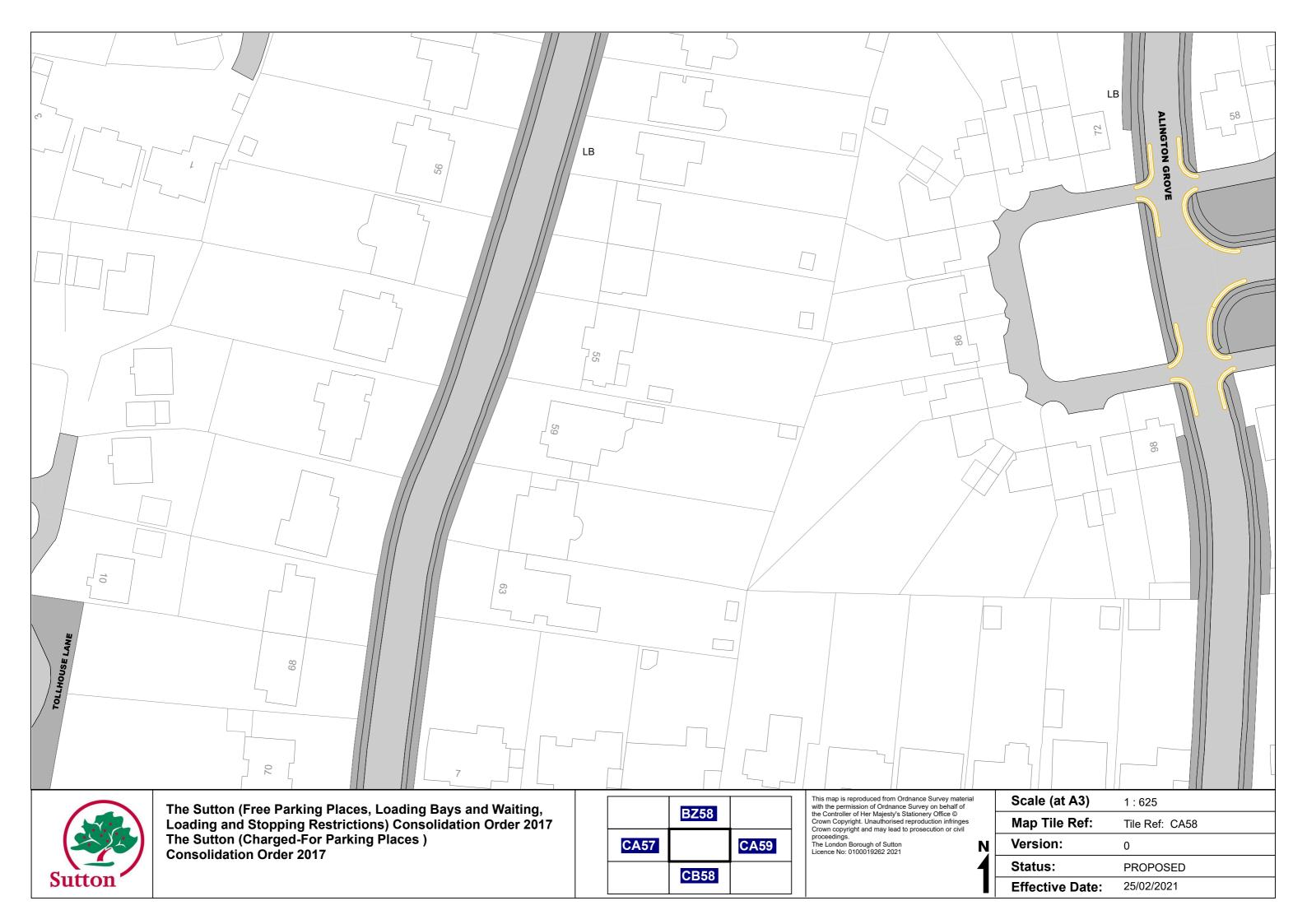


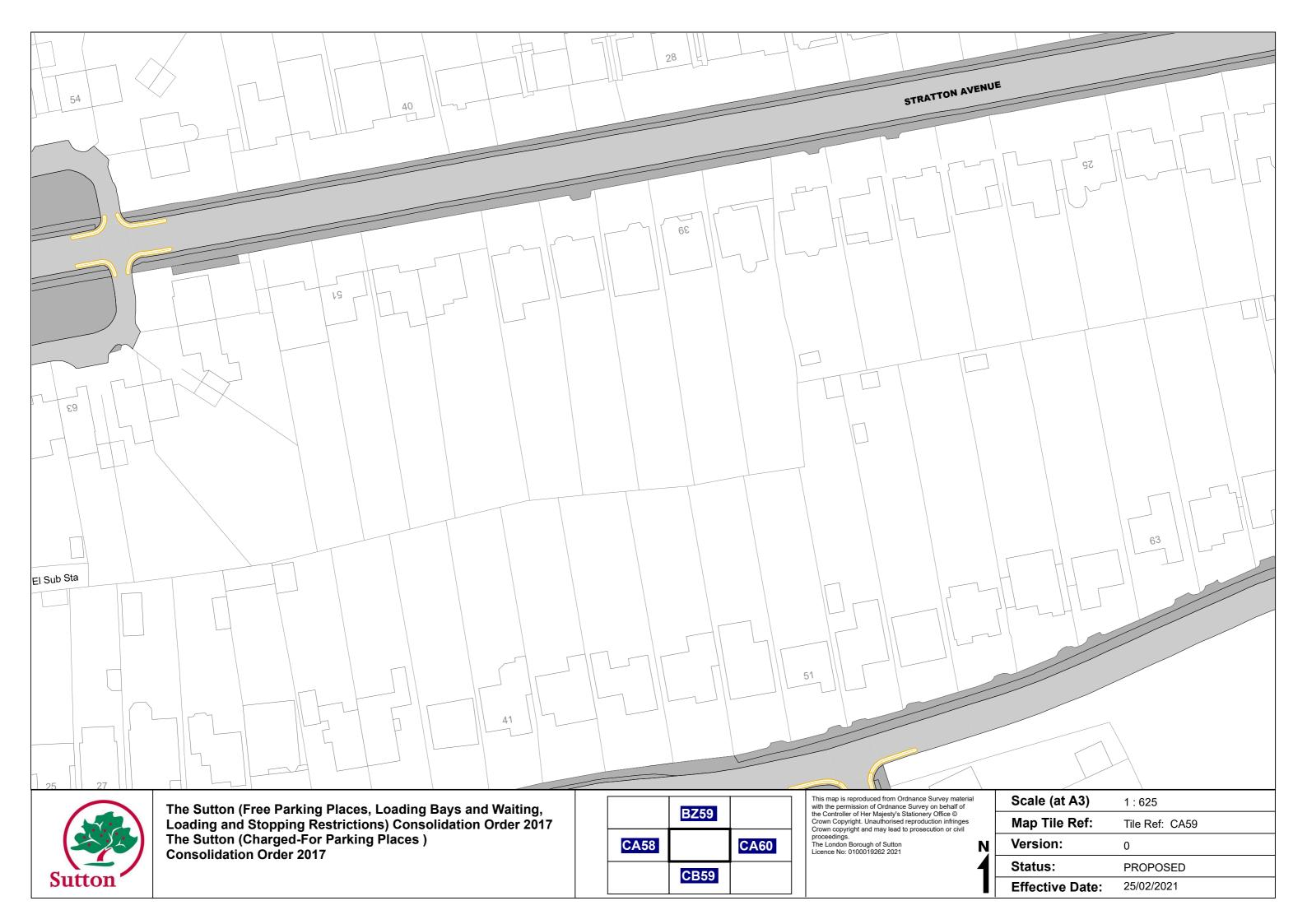


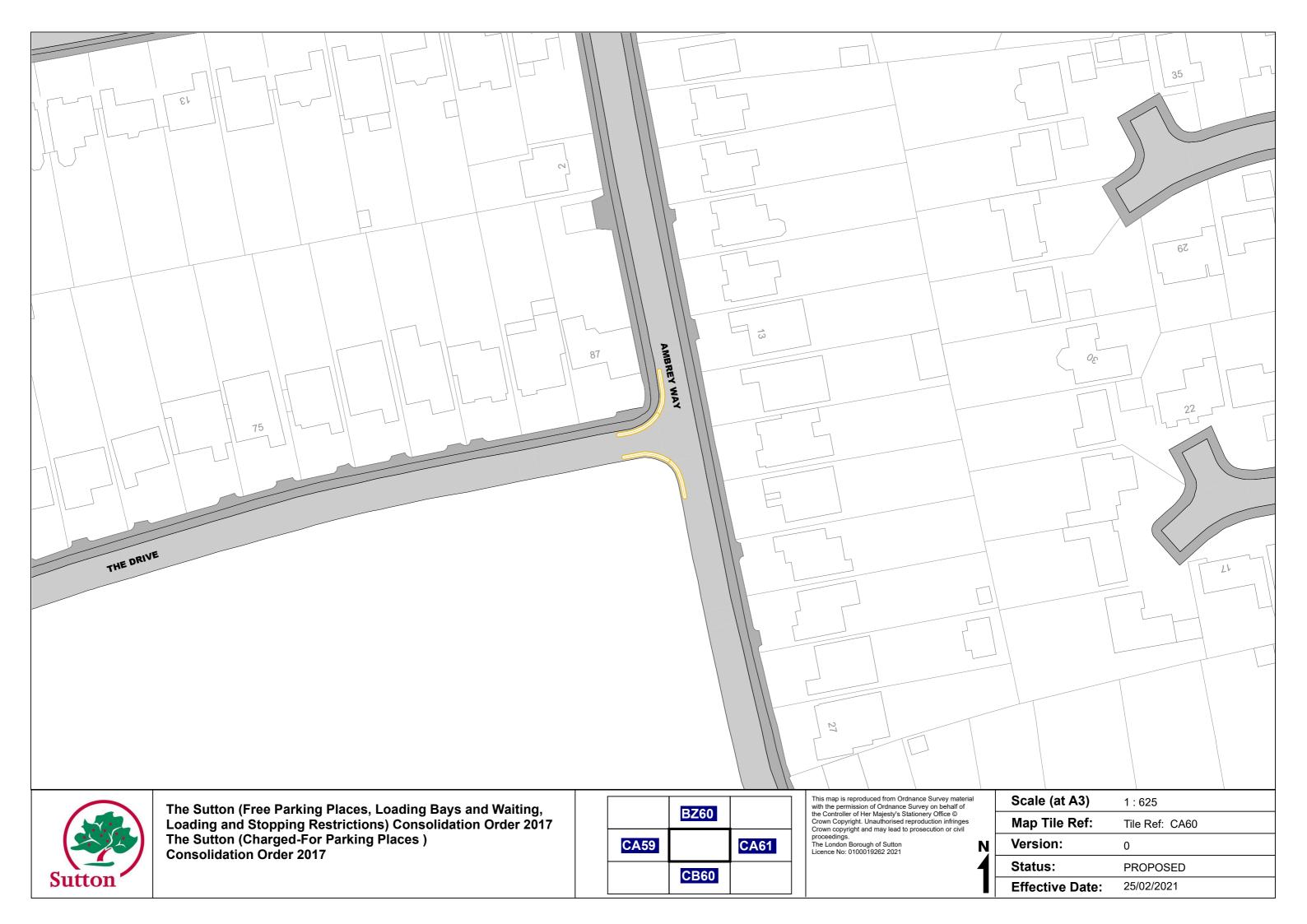


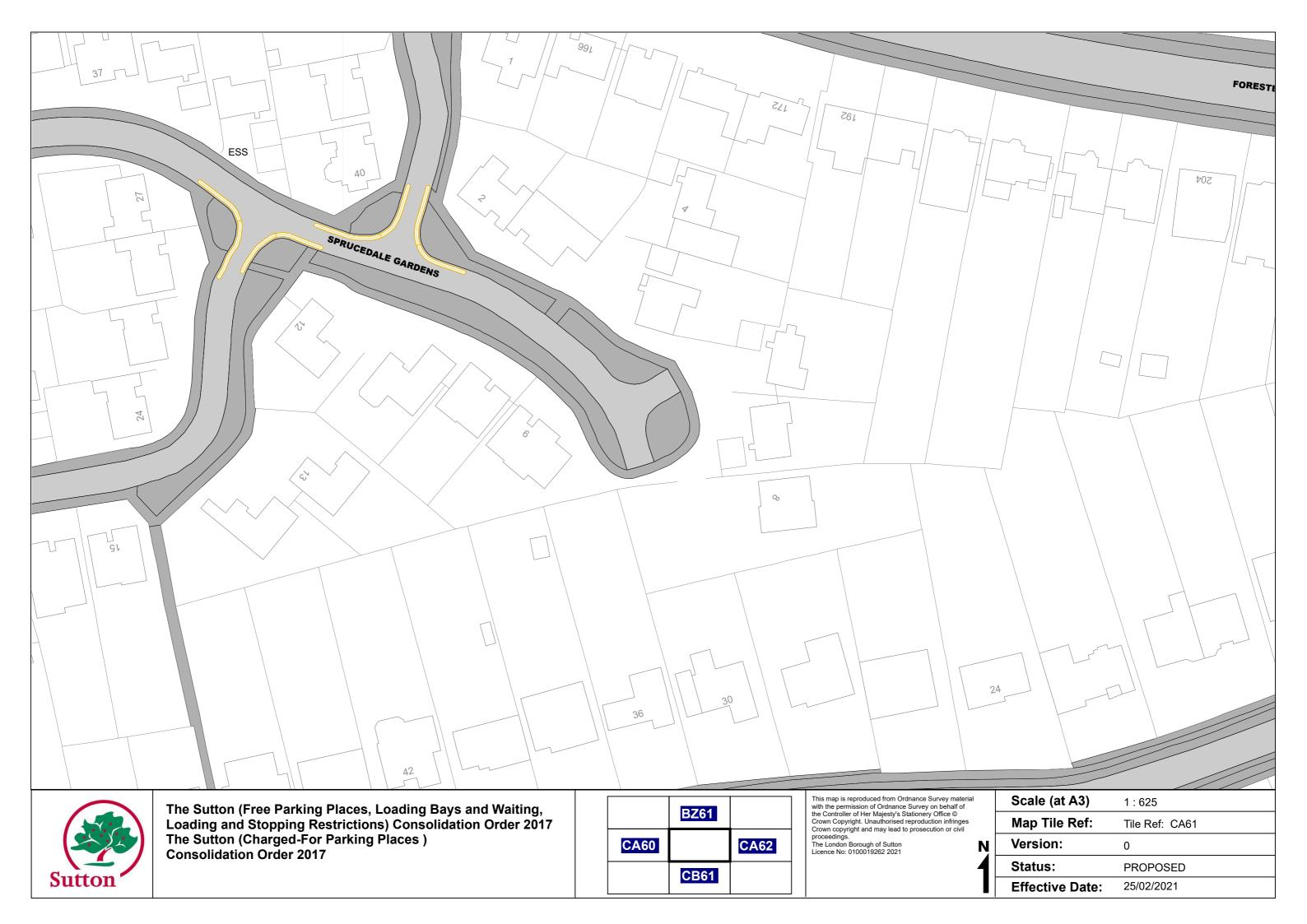


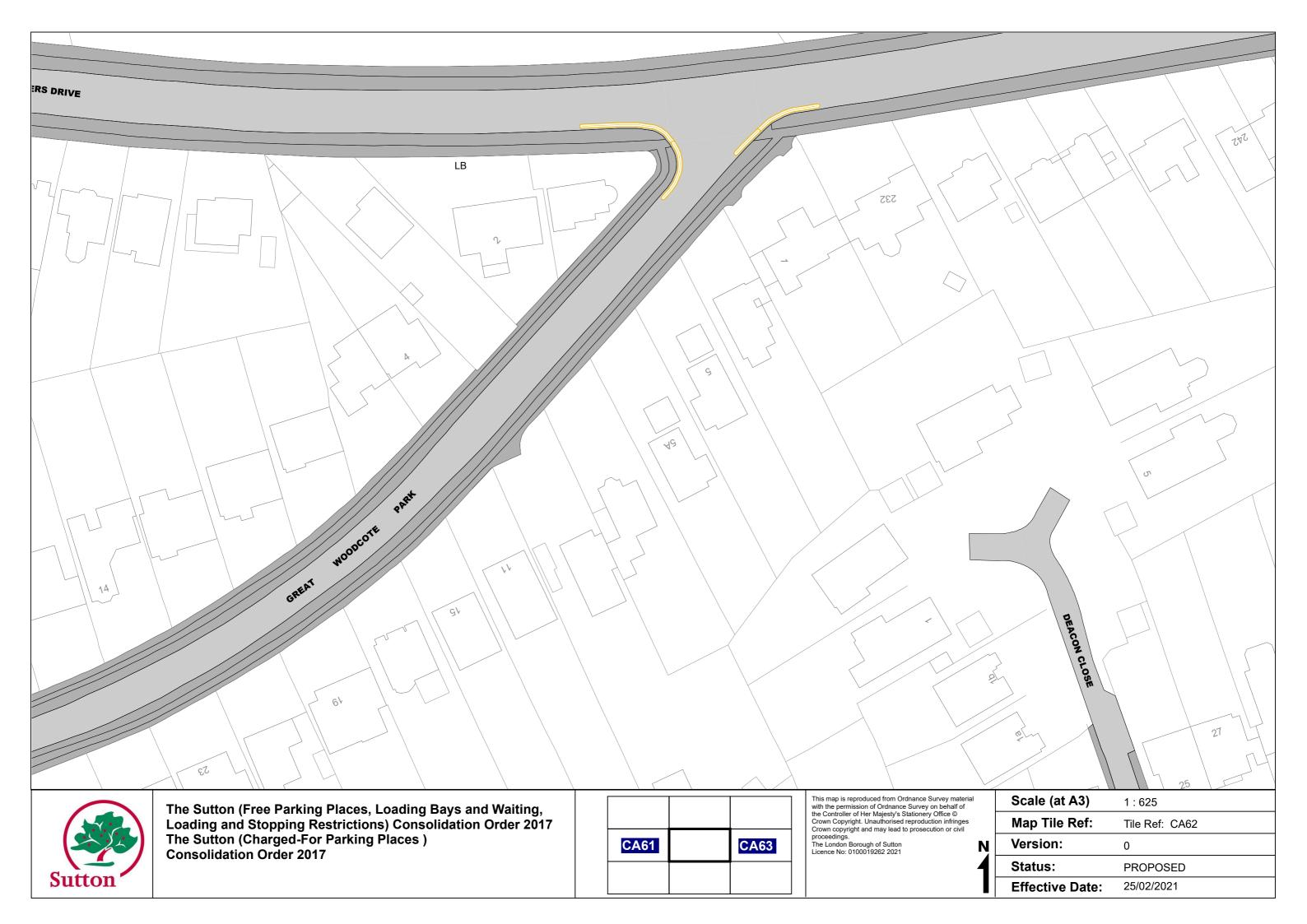


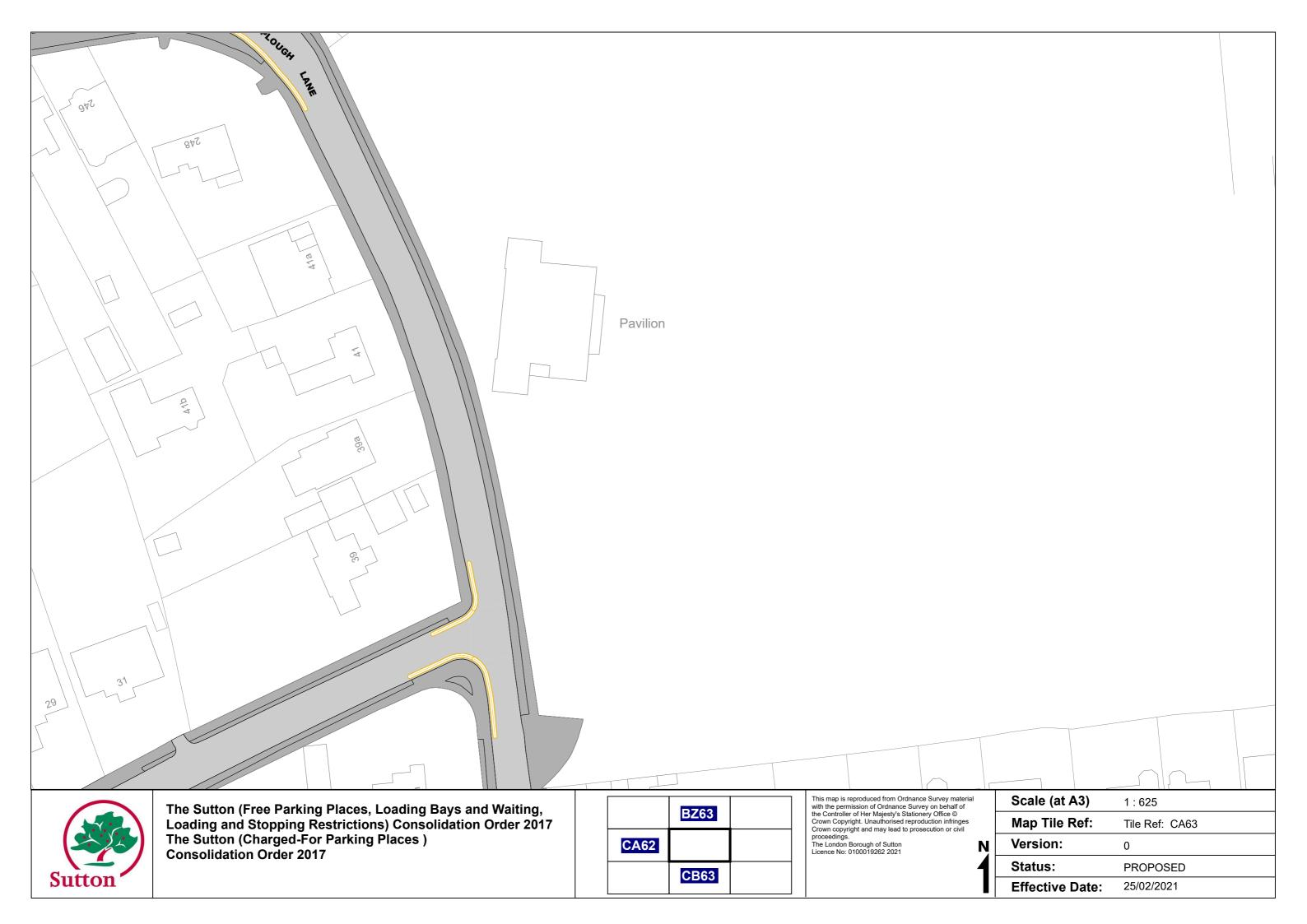




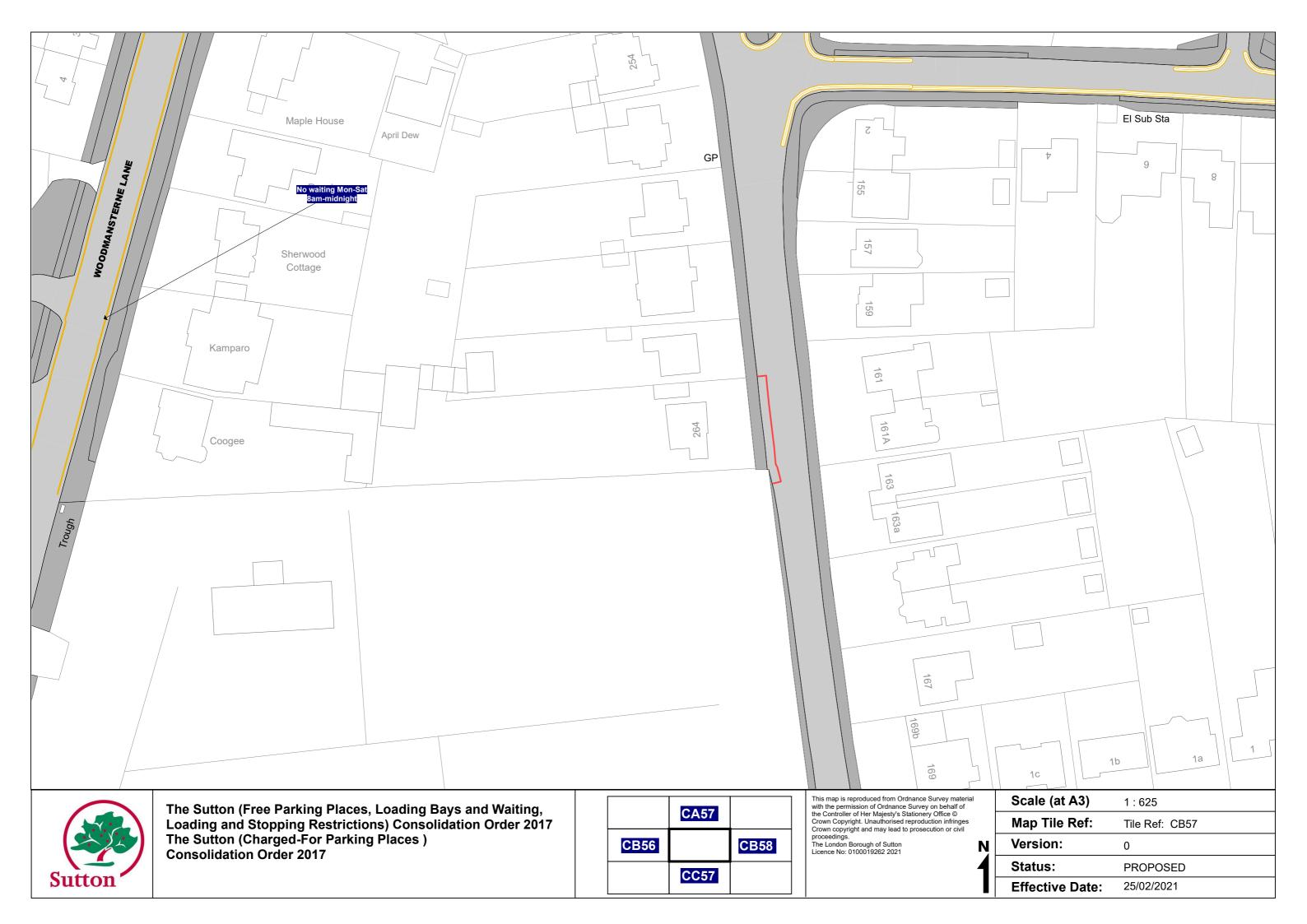


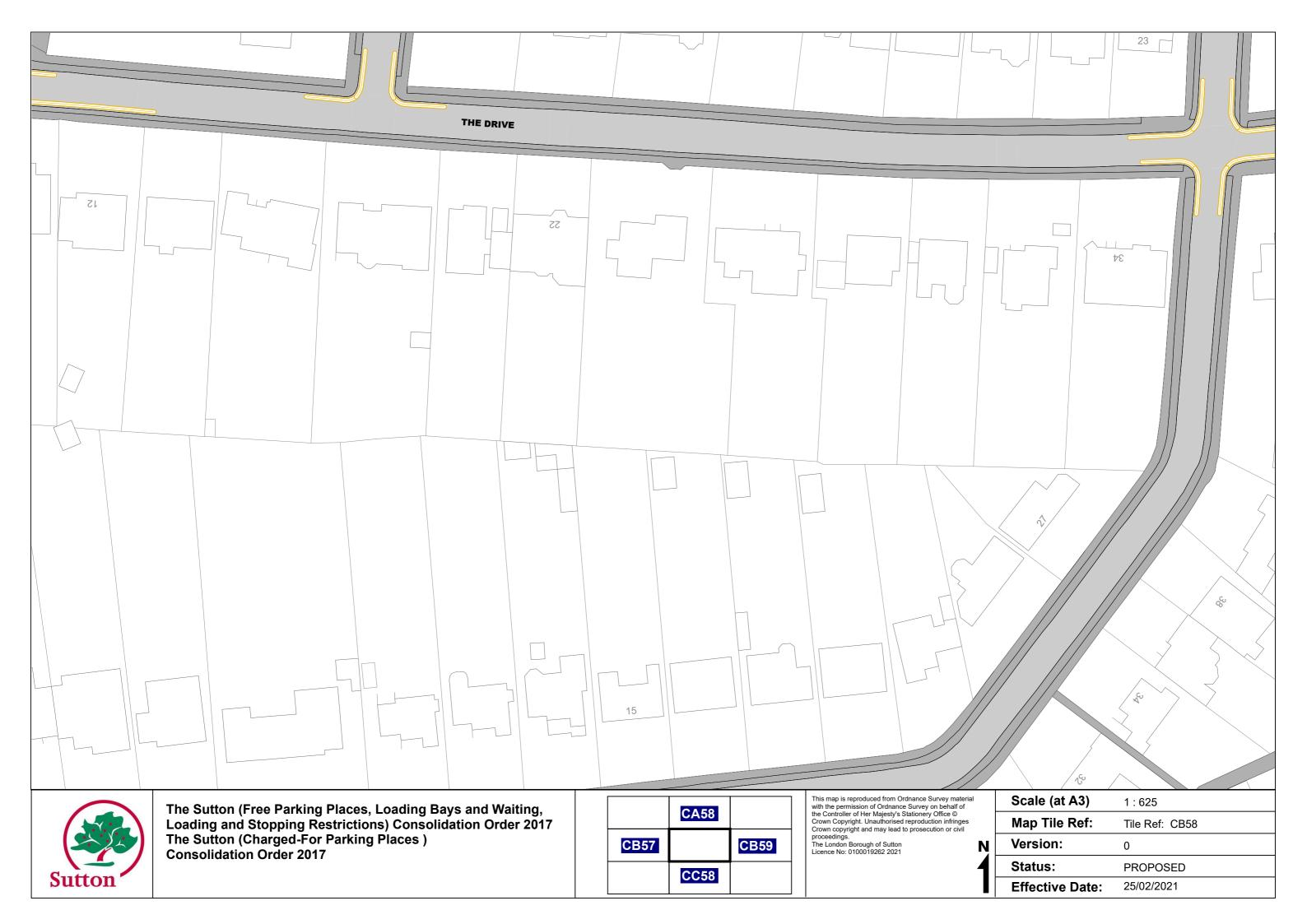


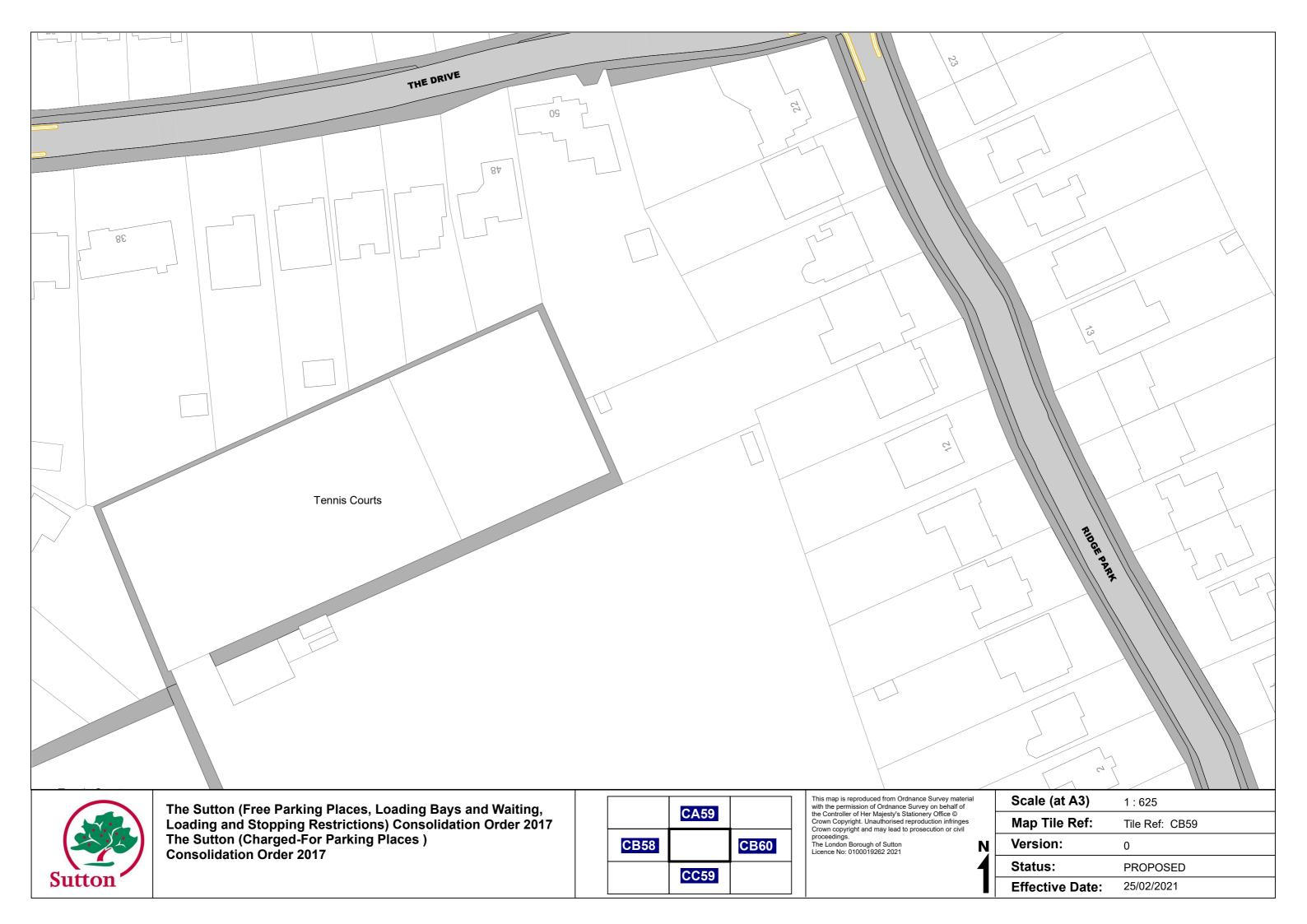


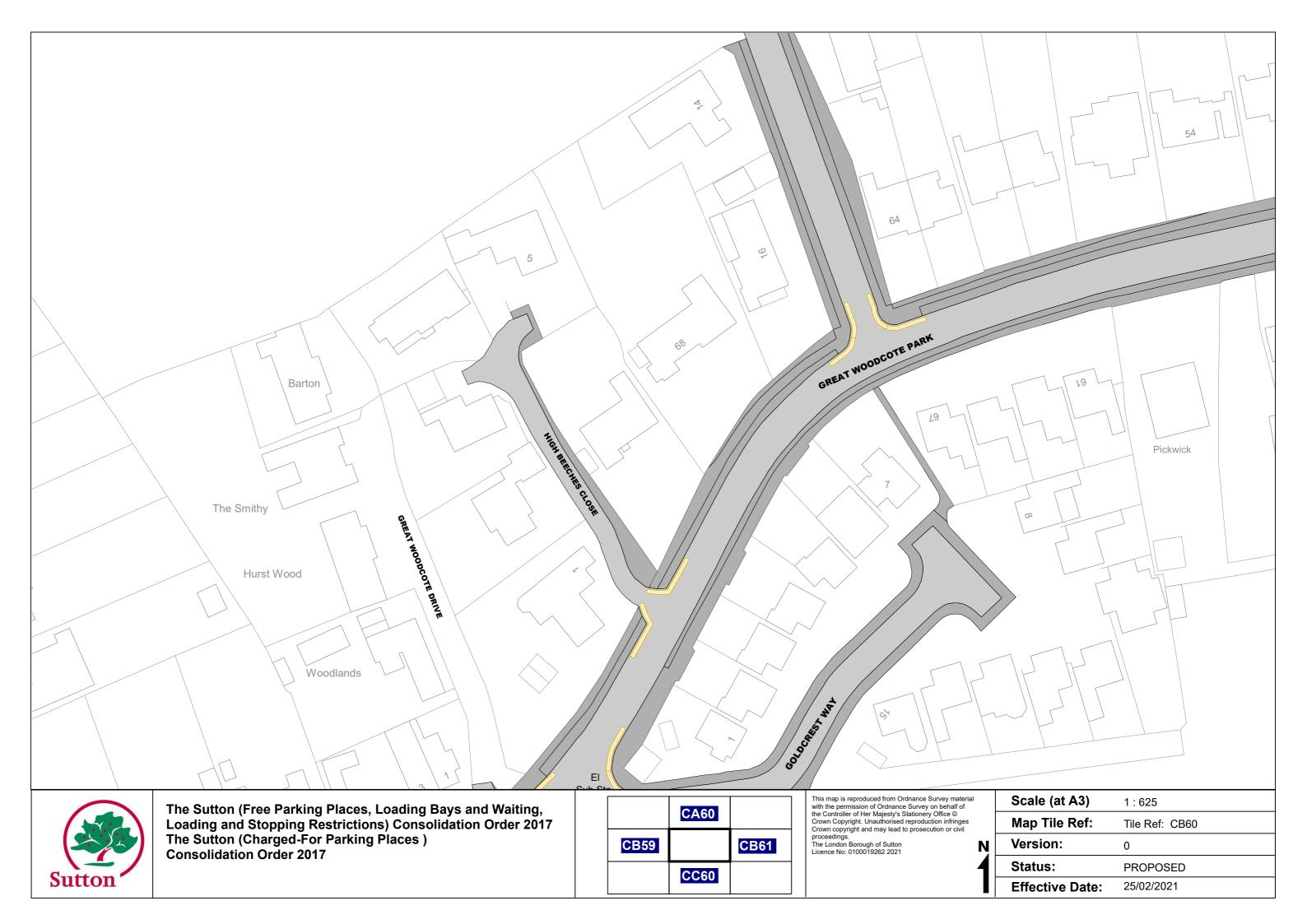


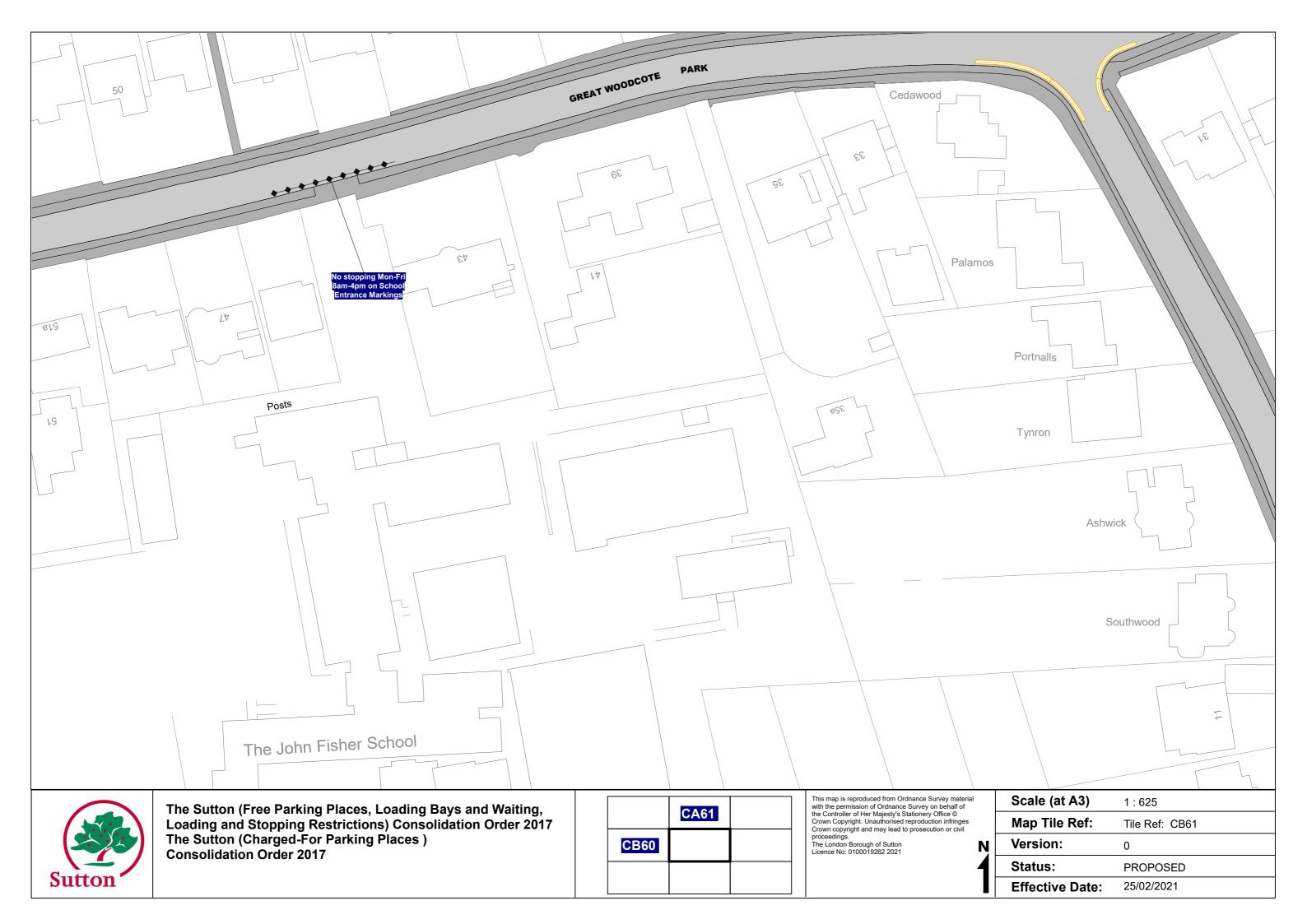


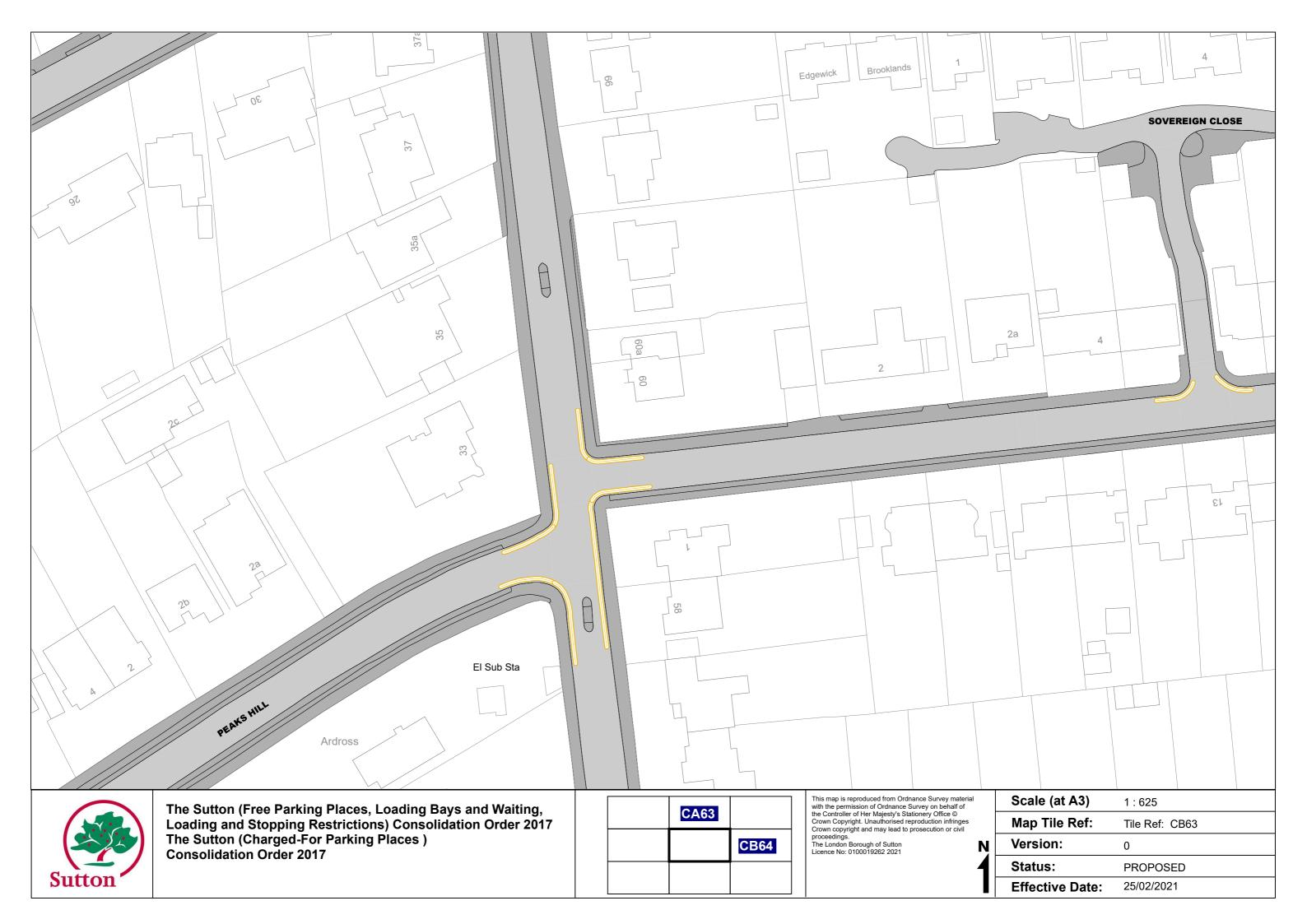


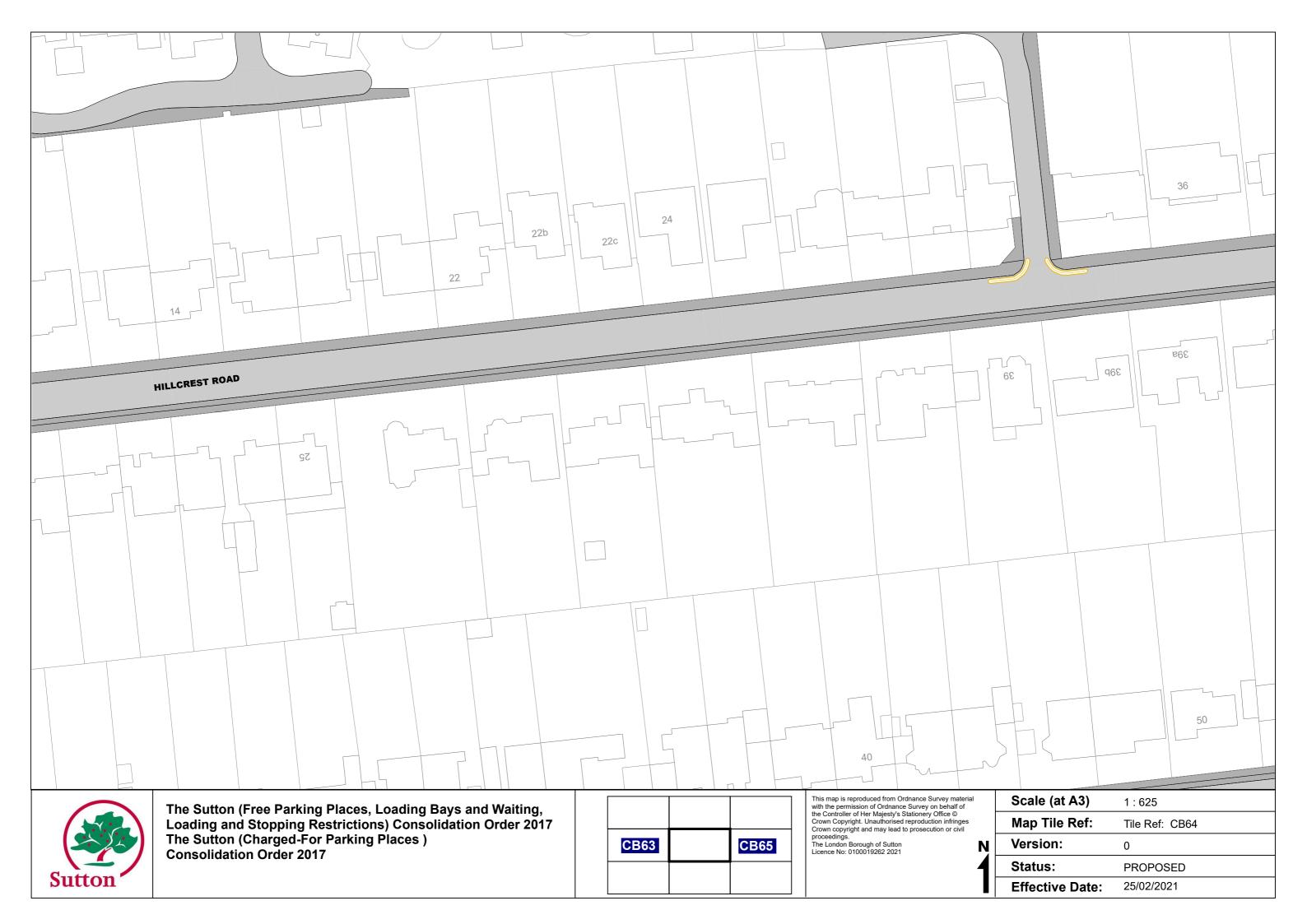


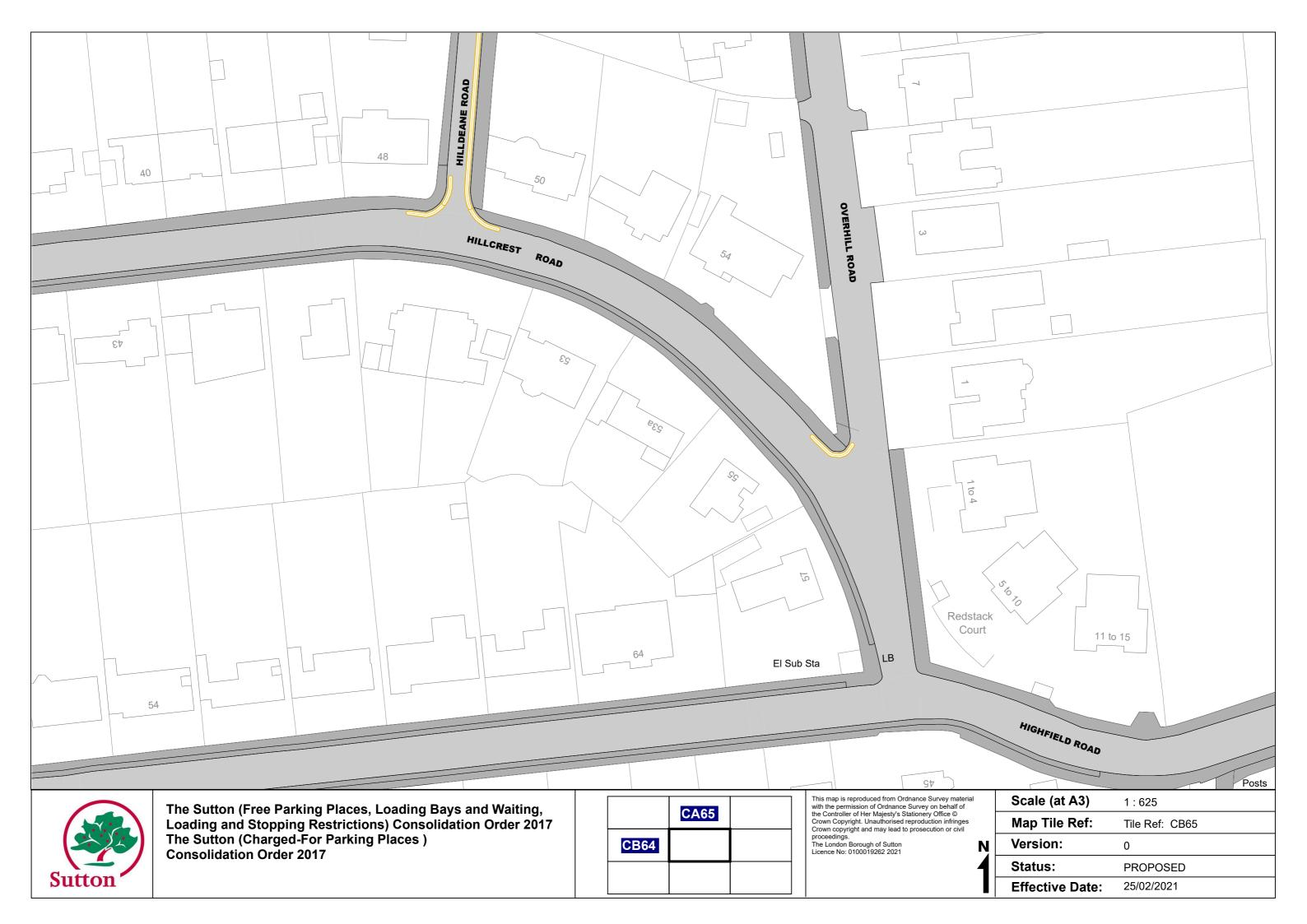




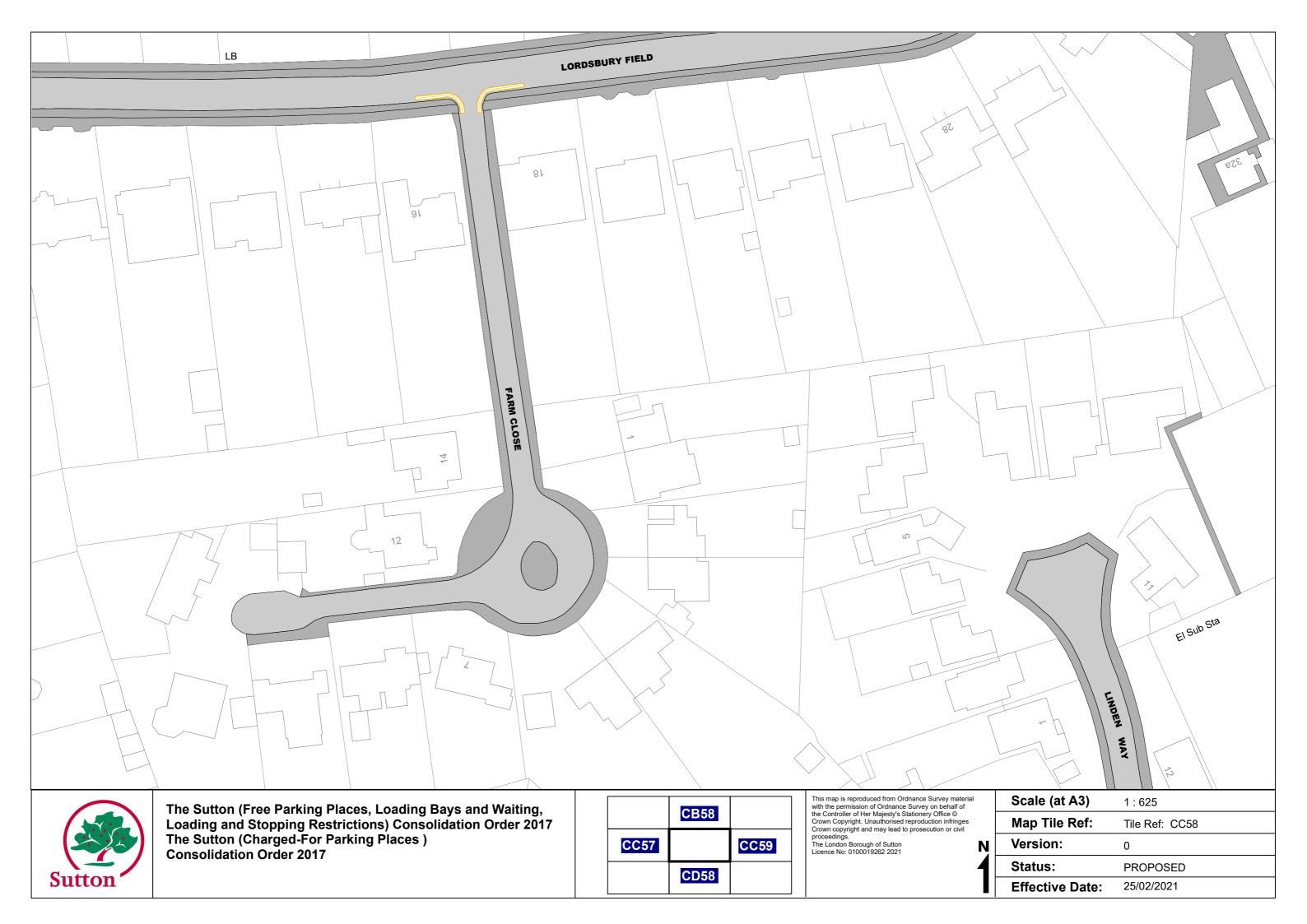


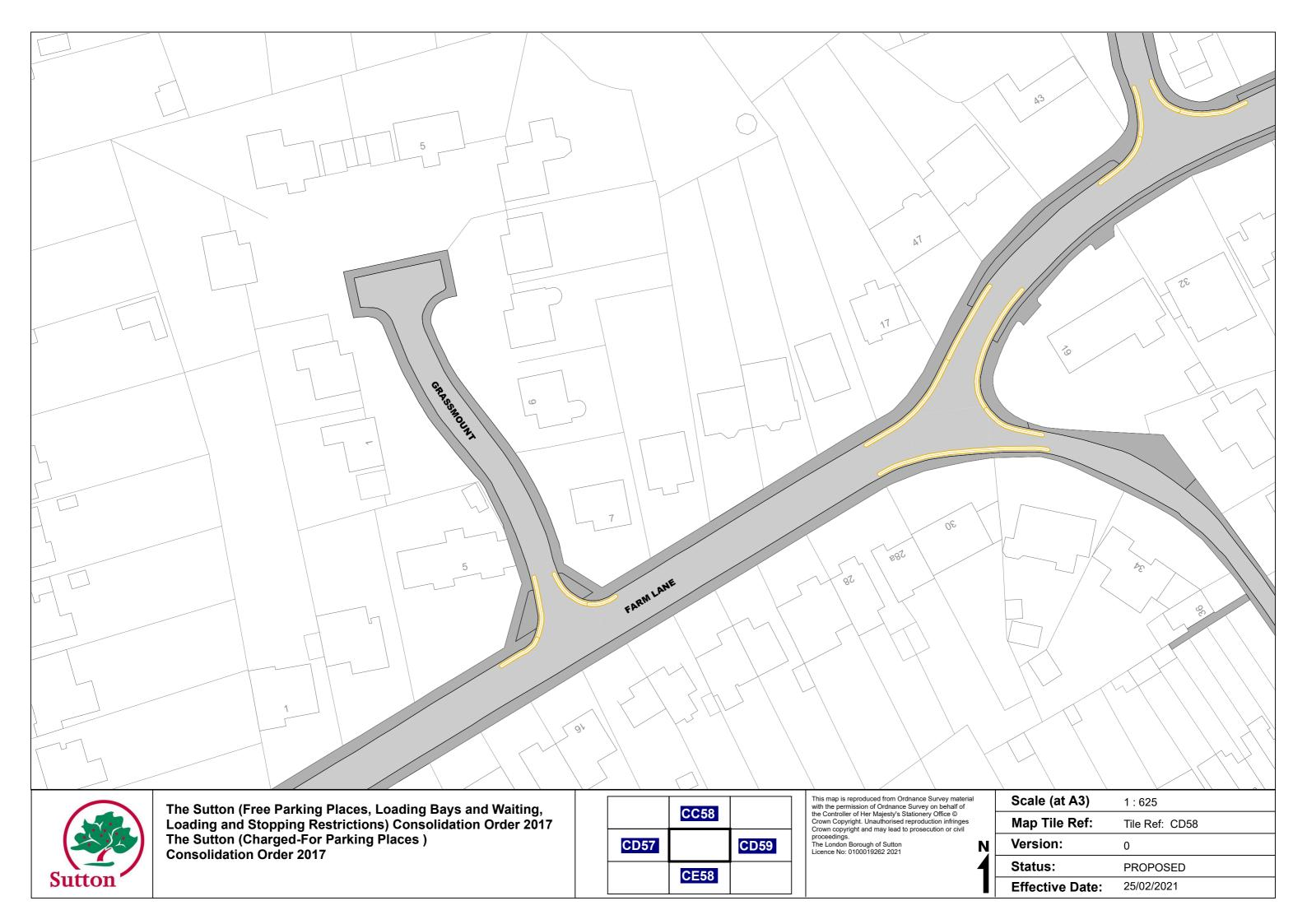












Order Items	Ambulance Bay		Permit Holders Only Zone Mon-Sat 8am-6:30pm Zone A		Motorcycle Parking Only
	Bus Parking Place		Permit Holders Only Mon-Fri 10am-6pm Zone BH		Taxi Rank
	Disabled Badge Holders Only		Permit Holders Only Mon-Sat 8am - 6:30pm Zone B		Car Club Bay Only
	Limited Waiting Bays		Permit Holders Only Mon-Sat 8am - 6:30pm Zone G		Electric Vehicle Recharging Point
	No Waiting		Permit Holders Only Mon-Sat 8am - 6:30pm Zone R		
	No Waiting Mon-Fri 11am - 12pm		Permit Holders Only 8am - 6:30pm Zone WP1		
++++++	No Waiting Mon-Fri 9am - 10am		Shared Use		
	No Waiting Mon-Sat 8:30am - 6:30pm	<del></del>	Permit Holders or Pay & Display 8am-6:30pm Zone WP1	Inventory Items	
	No Waiting Mon-Sat 8am - 6:30pm	<del></del>	Permit Holders or Pay & Display Mon-Fri 8am-9am and 4pm-6:30pm and Sat 8am-6:30pm Zone B and Pay & Display Mon-Fri 9am-4pm		Bus Stop or Stand
×	No Waiting 8am - 6:30pm Throughout the Week		Permit Holders or Pay & Display Mon-Fri 8am-9am and 4pm-6:30pm and Sat 8am-6:30pm Zone G and Pay & Display Mon-Fri 9am-4pm		Free Parking Bay
	No Waiting At Any Time	нннннн	Permit Holders or Pay & Display Mon-Sat 8am-6:30pm Zone G	******	No Stopping on School Entrance Markings
	Loading Places		Pedestrian Zone		Crossing
+ + + + + +	No Loading		Permit Parking Areas	***********	Zebra Crossing  Certain restrictions have been individually
	No Loading At Any Time		Restricted Zone		labelled on map schedules
	ORDER TITLES:				



The London Borough of Sutton (Charged-for Parking Places) Order 2017

The London Borough of Sutton (Free Parking Places, Loading Places and Waiting, Loading and Stopping Restrictions) Order 2017

Updated version comes into effect on \*\* Month 202\*

Road Name	Map Tile
Abinger Close	BQ62
Alington Grove	BY59, BZ59, CA58, CB58
Ambrey Way	BZ60, CA60, CB60
Ascot Mews	BZ58
Avro Way	BV62
Buckingham Way	BX58, BY58, BZ58, CB58
Carleton Avenue	BX59, BY59, BZ60
Church Hill	CA63
Church Road	CB61
Cobham Close	BU61
Cosdach Avenue	BU59
Daimler Way	BU62, BV62
Defiant Way	BU61
Farm Lane	CD58
Foresters Drive	BT59, BO59, BW60, BX60, BZ60, BZ61, CA62, BZ63
Garden Close	BQ61, BQ62
Grassmount	CD58
Great Woodcote Park	CB60, CB61, CA62
Hamilton Way	BZ59, BZ60
Hengist Way	BU61
Hillcrest Road	CB63, CB64, CB65
Hilldeane Road	CA65, CB65
Ingleby Way	BX58, BY58, BX59, BX60
Lancastrian Road	BW62
Lordsbury Field	CB58, CC58, CC57
Mallard Way	BY58, BZ58
McIntosh Close	BU61, BU62
Merebank Lane	BN64, BO64, BP64
Mollison Drive	BR62, BS62, BT62, BU62, BV62, BW62, BW61, BW60
Mollison Square	BW61
Peaks Hill	CB63
Plough Lane	BZ63, CA63, CB63
Redford Avenue	BR61, BS61, BU61, BU62, BV62
Ridge Park	CA59, CB59
Sandy Lane South	BT59, BU59, BV59, BW58, BX58, BZ57
Shaw Way	BU61
Southview Gardens	BW58
Sprucedale Gardens	BZ61, CA61
Stafford Road	BS57, BS58, BR59, BR60, BP64
Stratton Avenue	CA58, CA59, BZ60
The Drive	CB57, CB58, CB59, CA59, CA60

The Mead	BS61
The Newlands	BX58, BW60
The Ridge	CD58
Timberslip Drive	BZ60
Woodcote Green	BZ57
Woodcote Road	BT56, BU56, BU57, BV57, BW57, BX57, BY57, BZ57