LONDON BOROUGH OF SUTTON

(Reference SuttMap 1098 Stonecot Ward)

The Sutton (Charged-For Parking Places) (Amendment No. **) Order 202*

The Sutton (Free Parking Places, Loading Places and Waiting, Loading and Stopping Restrictions) (Amendment No. **) Order 202*

DOCUMENTS FOR INSPECTION

- 1. A copy of the Public Notice of Proposal to appear in Sutton Guardian and the London Gazette Thursday 25 February 2021.
- 2. The Council's statement of reasons for proposing the Orders
- 3. The Draft Orders including map tiles
- 4. Park Map Legend
- 5. Road Name and Map Tile List



LONDON BOROUGH OF SUTTON

THE LONDON BOROUGH OF SUTTON (CHARGED-FOR PARKING PLACES) (AMENDMENT NO. *) ORDER 202*

THE LONDON BOROUGH OF SUTTON (FREE PARKING PLACES, LOADING BAYS, WAITING, LOADING AND STOPPING RESTRICTIONS) (AMENDMENT NO. *) ORDER 202*

REF - (SuttMap 1098 Stonecot Ward)

- NOTICE IS HEREBY GIVEN that the Council of the London Borough of Sutton proposes to make the above-mentioned Orders under the Road Traffic Regulation Act 1984 as amended.
- 2. The general effect of the Orders will be to introduce or amend in certain locations the following parking and waiting changes
 - (a) no waiting at any time (double yellow lines) restrictions.
 - at each junction between
 - o Morley Road and Ridge Road
 - Burleigh Road and Ridge Road
 - Thompson Close and Barrington Road
 - Hepworth Court and Barrington Road
 - Morden Way and Forest Road both junctions
 - o Glenthorne Gardens and southern arm of Glenthorne Gardens
 - o Glenthorne Gardens and Forest Road
 - Romany Gardens and Forest Road
 - Ardleigh Gardens and Morden Way
 - o Romany Gardens and Morden Way both junctions
 - Elm Road West and Woodstock Avenue
 - Oakdene Mews and Ash Road
 - Poplar Road and Ash Road
 - Selwood Road and Gillian Park Road
 - o Gillian Park Road and Tonfield Road
 - entrance to Sutton Cemetery and Ridge Road
 - Warner Avenue and Hamilton Avenue
 - Watson Avenue and Hamilton Avenue
 - o Brocks Drive and Hamilton Avenue
 - Caversham Avenue and Henley Avenue
 - Chertsey Drive and Henley Avenue
 - north side of Chertsev Drive and Brocks Drive
 - o Hamilton Avenue and Gander Green Lane
 - o Kimpton Road and Gander Green Lane
 - o Kew Crescent and Windsor Avenue
 - Sherborne Road and Barrington Road
 - Molesey Drive and Brocks Drive both junctions
 - Egham Crescent and Sunbury Road
 - Sunbury Road and Henley Avenue
 - The Meads and Henley Avenue
 - Windsor Avenue and Henley Avenue
 - on
 - Elm Road West across rear access road to Epsom Road and Woodstock Avenue
 - o both sides of Woodstock Rise outside Nos 1 and 2
 - the east side of Sutton Common Road outside No 482
 - o the inside kerb of Morden Way outside No 14 and No 68
 - the south side of Forest Road outside No 42

- the inside kerb of Selwood Road outside No 18
- both sides of Sutton Common Road south of Ridge Road outside No 358 and 329
- o the south side of **Sherborne Road** along No 229 Sutton Common Road
- the west side on Sutton Common Road outside No 223
- both sides of Sutton Common Road outside No 250
- Sutton Common Road across entrance to garages south of No 237 and outside No. 235
- o the inner kerb of **Poplar Road** outside No 19 and 21
- o the inner kerb of **Ash Road** opposite Oakdene Mews
- o both side of **Ridge Road** outside Nos 121 and 123
- Ridge Road outside No 89
- both sides of Morley Road on the bend outside Nos 5 17
- the inner kerb of Glenthorne Close outside No 11
- o both sides of **Tonfield Road** along No 361 and 363 Sutton Common Road
- north east side of Sutton Common Road between No 360 and 396 and on the south west side outside No 337 and 339
- o Gander Green Lane opposite Kimpton Road
- Willow Walk to accommodate relocated bollards
- Walton Avenue outside No 3
- Windsor Avenue opposite Kingston Avenue
- Frogmore Gardens outside No 192 Henley Avenue and No 2 Frogmore Gardens
- both sides of Kingston Avenue outside No 67
- north side of Windsor Avenue outside No 70 and No 64
- o both sides of **Molesey Drive** along No 38a Kingston Avenue
- o north east side of **Hamilton Avenue** outside No 192 and 198-200
- o south west side of Hamilton Avenue outside No 109
- reduction on both sides of Westbourne Avenue alongside No 103 and 105 Hamilton Avenue
- on Willow Walk at the south-eastern end
- Four Seasons Crescent extending from Kimpton Road
- o adjacent to No. 2 Sandiford Road in Kimpton Road
- Sandiford Road outside Nos. 9 and 12
- (b) no waiting (single yellow line) restrictions operating Monday to Saturday between 8am and 6.30pm
 - on the northern side of **Woodstock Avenue** outside No 20 to 36
 - on the northern side of Woodstock Avenue between No 44 to 62
 - on both sides of Gander Green Lane adjoining existing double yellow lines between Nos 327 and 353
 - on both sides of Gander Green Lane from the Red Route to the double yellow lines at junction with Windsor Avenue
- (c) no waiting (single yellow line) restrictions operating Monday to Friday between 9am and 5.30pm on the north east side of **Willow Walk** south east of Kimpton Road
- (d) limited time parking bay operating Monday to Saturday between 8am and 6.30pm maximum stay 1 hour no return within 2 hours on the east side of **Sutton Common Road** outside Nos. 252 to 256
- (e) goods vehicles only loading bay operating at any time on the west side of **Minden Road** outside Nos 6 and 8
- (f) amend the map-based tiles to the schedule attached to The Sutton (Charged for Parking Places) Order 2017 and to The Sutton (Free Parking Places, Loading Places and Waiting, Loading and Stopping Restrictions) Order 2017 to match conditions as they exist on site.

- 3. Copies of the proposed Orders, of the Council's Statement of Reasons for proposing to make the Orders and plans showing the locations and the effects of the proposals may be inspected at the Council's Civic Offices, St Nicholas Way, Sutton, Surrey, SM1 1EA. Copies can also be obtained by calling 020 8770 5000.
- 4. If you would like to make comments on the proposals you can do so by filling in an on-line consultation response form which can be found on our web pages www.sutton.gov.uk/parkingstrategy under "Traffic Management Order" and Reference "GA3 SuttMap 1098 Wards".

Alternatively please send them to The Parking Strategy Team, Highways and Transport, Kingston and Sutton Shared Environment Service, London Borough of Sutton, 24 Denmark Road, Carshalton, Surrey, SM5 2JG by 18 March 2021 please quote the following reference "SuttMap 1098 Stonecot Ward".

Mervyn Bartlett Group Manager Highways and Transport



25 February 2021

Note: Persons responding to the proposed Orders should be aware that the Council may be legally obliged to disclose the information provided to third parties.

GA3 Statutory Consultation - Statement of Reasons

In accordance with the Sutton Borough Council's Parking Strategy 2016 and following a number of public consultations seeking views from the public the following proposals are being advertised for the statutory formal Traffic Management Order consultations.

New Permit Parking Areas (PPA) and Controlled Parking Zones (CPZ) in the following areas:

- WP1 CPZ (Longfellow Road area) operating Mon-Sun (all week), 8am-6.30pm
- WP2 PPA (Moreton Road area) operating Mon-Fri, 8am-6.30pm
- A CPZ extension (Lingfield Road) operating Mon-Sat, 8am-6.30pm

Loading restriction blips on existing double yellow line locations Various waiting restrictions
Limited time waiting bays
Footway parking bays
Loading bays
Disabled bays
Solo Motorcycle Only bays

The above PPA & CPZ proposals are to establish and maintain a fair system of parking prioritising local residents over non-residential / commuter parking during the times specified above. These schemes allow residents and their visitors to utilise these areas using the appropriate permits during the times of operation. Within the WP1 CPZ proposals pay & display bays have also been provided at certain locations to help facilitate the local attractors in the area.

At any time Waiting restrictions are proposed at all main junctions throughout the Geographical Area under consultation. Additional "at any time" waiting restrictions and time specific restrictions are proposed in locations where obstruction, congestion and access issues are apparent.

Limited time waiting bays are introduced near local shops to provide a fair system of parking prioritising local residents and non-residential / commuter parking during specific times.

Footway parking bays have been proposed in specific locations to help aid access.

Loading bays are proposed to facilitate local shops or industrial businesses providing a specific location to load / unload their goods.

Disabled parking bays have been proposed in locations such as Churches and local attractors to better facilitate blue badge holders.

A Solo Motorcycle bay has been proposed near a motorcycle training centre to better facilitate this business.

Properties eligible for vehicle permits and visitor permits are those specified in the schedule of eligibility indicated in the respective Traffic Management Order and the latest permit charges as displayed on the Council's website.



TRAFFIC MANAGEMENT ORDER 202*

The Sutton (Charged-For Parking Places) (Amendment No. *) Order 202*

Made: **th ***** 202*

Coming into force: **th ***** 202*

The Council of The London Borough of Sutton, having consulted with the Commissioner of the Metropolitan Police, in exercise of the powers conferred by the Road Traffic Regulation Act 1984 as amended, and all other powers so enabling hereby make the following Order;

<u>Citation and commencement</u>

1. This Order may be cited as The Sutton (Charged-For Parking Places)
(Amendment No.*) Order 202* and shall come into force on ** Month 202*.

Amendments

- 2. Without prejudice to the validity of anything done or to the liability incurred in respect of any act or omission before the coming into operation of this Order The Sutton (Charged-For-Parking Places) Order 2017 (the 2017 Order) shall have effect as though:-
 - a) the items represented on the map tiles in Schedule to this Order shall replace those map tiles as listed in the appropriate Schedule to the 2017 Order.

Substitution of map tiles

- 3. (1) Without prejudice to the validity of anything done or to any liability incurred in respect of any act or omission before the coming into operation of this Order, the Order of 2017 shall have effect as though:
 - (a) for the map tiles attached to that Order and specified in column 1 of the Schedule to this Order, there were substituted the map tiles attached to this Order and specified in relation thereto in column 2 of that Schedule; and
 - (b) for the revision numbers specified in Schedule 2 to that Order of 2017 in relation to the map tiles referred to in sub-paragraph (a) above there

- were substituted the revision numbers given in column 2 of the Schedule to this Order in relation to the corresponding map tiles.
- (2) The substitution of any map tile referred to in Article 2(a) of this Order will have the effect of revoking any provision provided or designated by a previous version of that map tile and not incorporated into the latest version.

Dated this **th day of ****** 202*

Mervyn Bartlett Group Manager - Highways & Transport

SCHEDULE (see Article 2(a))

.

Map tile attached to the Order of 2017	Map tile attached to this Order
1	2
AX40 Revision 0	AX40 Revision *
AY39 Revision 0	AY39 Revision *
AY40 Revision 0	AY40 Revision *
AZ39 Revision 0	AZ39 Revision *
AZ41 Revision 0	AZ41 Revision *
AZ42 Revision 1	AZ42 Revision *
BA40 Revision 0	BA40 Revision *
BA41 Revision 0	BA41 Revision *
BA42 Revision 0	BA42 Revision *
BB39 Revision 0	BB39 Revision *
BB40 Revision 0	BB40 Revision *
BB41 Revision 1	BB41 Revision *
BB42 Revision 0	BB42 Revision *
BC38 Revision 0	BC38 Revision *
BC39 Revision 1	BC39 Revision *
BC40 Revision 0	BC40 Revision *
BC42 Revision 0	BC42 Revision *
BD37 Revision 0	BD37 Revision *
BD39 Revision 0	BD39 Revision *
BD40 Revision 0	BD40 Revision *
BD41 Revision 0	BD41 Revision *
BD42 Revision 0	BD42 Revision *
BE37 Revision 0	BE37 Revision *
BE38 Revision 0	BE38 Revision *
BE41 Revision 0	BE41 Revision *
BF38 Revision 0	BF38 Revision *
BF39 Revision 1	BF39 Revision *
BF40 Revision 2	BF40 Revision *

BG37 Revision 2	BG37 Revision *
BG38 Revision 2	BG38 Revision *
BG39 Revision 0	BG39 Revision *
BH37 Revision 0	BH37 Revision *
BH38 Revision 1	BH38 Revision *
BH39 Revision 0	BH39 Revision *
BH40 Revision 1	BH40 Revision *
BI37 Revision 0	BI37 Revision *
BI39 Revision 0	BI39 Revision *
BI40 Revision 1	BI40 Revision *
BJ38 Revision 0	BJ38 Revision *
BJ39 Revision 1	BJ39 Revision *
BJ40 Revision 0	BJ40 Revision *
BK37 Revision 0	BK37 Revision *
BK38 Revision 0	BK38 Revision *

EXPLANATORY NOTE

(This note is not part of the Order)

The purpose of this Order is to accommodate the provisions of **The Sutton (Free Parking Places, Loading Places and Waiting, Loading and Stopping Restrictions) (Amendment No.** **) **Order 20****, the general effect of which will be to introduce or amend in certain locations the following parking and waiting changes:-

- (a) no waiting at any time (double yellow lines) restrictions.
 - at each junction between
 - o Morley Road and Ridge Road
 - Burleigh Road and Ridge Road
 - Thompson Close and Barrington Road
 - Hepworth Court and Barrington Road
 - Morden Way and Forest Road both junctions
 - Glenthorne Gardens and southern arm of Glenthorne Gardens
 - o Glenthorne Gardens and Forest Road
 - Romany Gardens and Forest Road
 - Ardleigh Gardens and Morden Way
 - Romany Gardens and Morden Way both junctions
 - Elm Road West and Woodstock Avenue
 - Oakdene Mews and Ash Road
 - Poplar Road and Ash Road
 - Selwood Road and Gillian Park Road
 - Gillian Park Road and Tonfield Road
 - entrance to Sutton Cemetery and Ridge Road
 - Warner Avenue and Hamilton Avenue
 - Watson Avenue and Hamilton Avenue
 - Brocks Drive and Hamilton Avenue
 - Caversham Avenue and Henley Avenue
 - Chertsey Drive and Henley Avenue
 - o north side of Chertsey Drive and Brocks Drive
 - Hamilton Avenue and Gander Green Lane
 - Kimpton Road and Gander Green Lane
 - Kew Crescent and Windsor Avenue
 - Sherborne Road and Barrington Road
 - Molesey Drive and Brocks Drive both junctions
 - Egham Crescent and Sunbury Road
 - Sunbury Road and Henley Avenue
 - The Meads and Henley Avenue
 - Windsor Avenue and Henley Avenue
 - on
 - Elm Road West across rear access road to Epsom Road and Woodstock Avenue
 - both sides of Woodstock Rise outside Nos 1 and 2
 - the east side of Sutton Common Road outside No 482
 - the inside kerb of Morden Way outside No 14 and No 68
 - the south side of Forest Road outside No 42
 - the inside kerb of Selwood Road outside No 18
 - both sides of Sutton Common Road south of Ridge Road outside No 358 and 329
 - o the south side of **Sherborne Road** along No 229 Sutton Common Road
 - the west side on Sutton Common Road outside No 223
 - o both sides of **Sutton Common Road** outside No 250

- Sutton Common Road across entrance to garages south of No 237 and outside No. 235
- the inner kerb of Poplar Road outside No 19 and 21
- the inner kerb of Ash Road opposite Oakdene Mews
- both side of Ridge Road outside Nos 121 and 123
- Ridge Road outside No 89
- both sides of Morley Road on the bend outside Nos 5 17
- the inner kerb of Glenthorne Close outside No 11
- o both sides of **Tonfield Road** along No 361 and 363 Sutton Common Road
- north east side of Sutton Common Road between No 360 and 396 and on the south west side outside No 337 and 339
- o Gander Green Lane opposite Kimpton Road
- Willow Walk to accommodate relocated bollards
- Walton Avenue outside No 3
- Windsor Avenue opposite Kingston Avenue
- Frogmore Gardens outside No 192 Henley Avenue and No 2 Frogmore Gardens
- both sides of Kingston Avenue outside No 67
- north side of Windsor Avenue outside No 70 and No 64
- o both sides of **Molesey Drive** along No 38a Kingston Avenue
- north east side of Hamilton Avenue outside No 192 and 198-200
- o south west side of **Hamilton Avenue** outside No 109
- reduction on both sides of Westbourne Avenue alongside No 103 and 105 Hamilton Avenue
- on Willow Walk at the south-eastern end
- Four Seasons Crescent extending from Kimpton Road
- o adjacent to No. 2 Sandiford Road in Kimpton Road
- Sandiford Road outside Nos. 9 and 12
- (b) no waiting (single yellow line) restrictions operating Monday to Saturday between 8am and 6.30pm
 - on the northern side of Woodstock Avenue outside No 20 to 36
 - on the northern side of **Woodstock Avenue** between No 44 to 62
 - on both sides of Gander Green Lane adjoining existing double yellow lines between Nos 327 and 353
 - on both sides of Gander Green Lane from the Red Route to the double yellow lines at junction with Windsor Avenue
- (c) no waiting (single yellow line) restrictions operating Monday to Friday between 9am and 5.30pm on the north east side of **Willow Walk** south east of Kimpton Road
- (d) limited time parking bay operating Monday to Saturday between 8am and 6.30pm maximum stay 1 hour no return within 2 hours on the east side of **Sutton Common Road** outside Nos. 252 to 256
- (e) goods vehicles only loading bay operating at any time on the west side of **Minden Road** outside Nos 6 and 8
- (f) amend the map-based tiles to the schedule attached to The Sutton (Charged for Parking Places) Order 2017 and to The Sutton (Free Parking Places, Loading Places and Waiting, Loading and Stopping Restrictions) Order 2017 to match conditions as they exist on site.



202* No. *

The Sutton (Free Parking Places, Loading Places and Waiting, Loading and Stopping Restrictions) (Amendment No. *) Order 202*

Made: **th ****** 202*

Coming into force: **th ****** 202*

The Council of The London Borough of Sutton, having consulted with the Commissioner of the Metropolitan Police, in exercise of the powers conferred by the Road Traffic Regulation Act 1984 as amended, and all other powers so enabling hereby make the following Order;

Citation and commencement

1. This Order may be cited as **The Sutton (Free Parking Places, Loading Places and Waiting, Loading and Stopping Restrictions) (Amendment No.*) Order 202*** and shall come into force on ** **Month 202***.

Amendments

- Without prejudice to the validity of anything done or to the liability incurred in respect of any act or omission before the coming into operation of this Order The Sutton (Free Parking Places, Loading Places and Waiting, Loading, and Stopping Restrictions) Order 2017 (the 2017 Order) shall have effect
 - a) the items represented on the map tiles in the Schedule to this Order shall replace those map tiles as listed in the appropriate Schedule to the 2017 Order.

Substitution of map tiles

- 3. (1) Without prejudice to the validity of anything done or to any liability incurred in respect of any act or omission before the coming into operation of this Order, the Order of 2017 shall have effect as though:
- (a) for the map tiles attached to that Order and specified in column 1 of the Schedule to this Order, there were substituted the map tiles attached to this Order and specified in relation thereto in column 2 of that Schedule; and

- (b) for the revision numbers specified in Schedule 2 to that Order of 2017 in relation to the map tiles referred to in sub-paragraph (a) above there were substituted the revision numbers given in column 2 of the Schedule to this Order in relation to the corresponding map tiles.
- (2) The substitution of any map tile referred to in Article 2(a) of this Order will have the effect of revoking any provision provided or designated by a previous version of that map tile and not incorporated into the latest version

Dated this **th day of ****** 202*

Mervyn Bartlett Group Manager - Highways & Transport

SCHEDULE (see Article 2(a))

Map tile attached to the Order of 2017	Map tile attached to this Order
1	2
AX40 Revision 0	AX40 Revision *
AY39 Revision 0	AY39 Revision *
AY40 Revision 0	AY40 Revision *
AZ39 Revision 0	AZ39 Revision *
AZ41 Revision 0	AZ41 Revision *
AZ42 Revision 1	AZ42 Revision *
BA40 Revision 0	BA40 Revision *
BA41 Revision 0	BA41 Revision *
BA42 Revision 0	BA42 Revision *
BB39 Revision 0	BB39 Revision *
BB40 Revision 0	BB40 Revision *
BB41 Revision 1	BB41 Revision *
BB42 Revision 0	BB42 Revision *
BC38 Revision 0	BC38 Revision *
BC39 Revision 1	BC39 Revision *
BC40 Revision 0	BC40 Revision *
BC42 Revision 0	BC42 Revision *
BD37 Revision 0	BD37 Revision *
BD39 Revision 0	BD39 Revision *
BD40 Revision 0	BD40 Revision *
BD41 Revision 0	BD41 Revision *
BD42 Revision 0	BD42 Revision *
BE37 Revision 0	BE37 Revision *
BE38 Revision 0	BE38 Revision *
BE41 Revision 0	BE41 Revision *
BF38 Revision 0	BF38 Revision *
BF39 Revision 1	BF39 Revision *
BF40 Revision 2	BF40 Revision *
BG37 Revision 2	BG37 Revision *

BG38 Revision 2	BG38 Revision *
BG39 Revision 0	BG39 Revision *
BH37 Revision 0	BH37 Revision *
BH38 Revision 1	BH38 Revision *
BH39 Revision 0	BH39 Revision *
BH40 Revision 1	BH40 Revision *
BI37 Revision 0	BI37 Revision *
BI39 Revision 0	BI39 Revision *
BI40 Revision 1	BI40 Revision *
BJ38 Revision 0	BJ38 Revision *
BJ39 Revision 1	BJ39 Revision *
BJ40 Revision 0	BJ40 Revision *
BK37 Revision 0	BK37 Revision *
BK38 Revision 0	BK38 Revision *

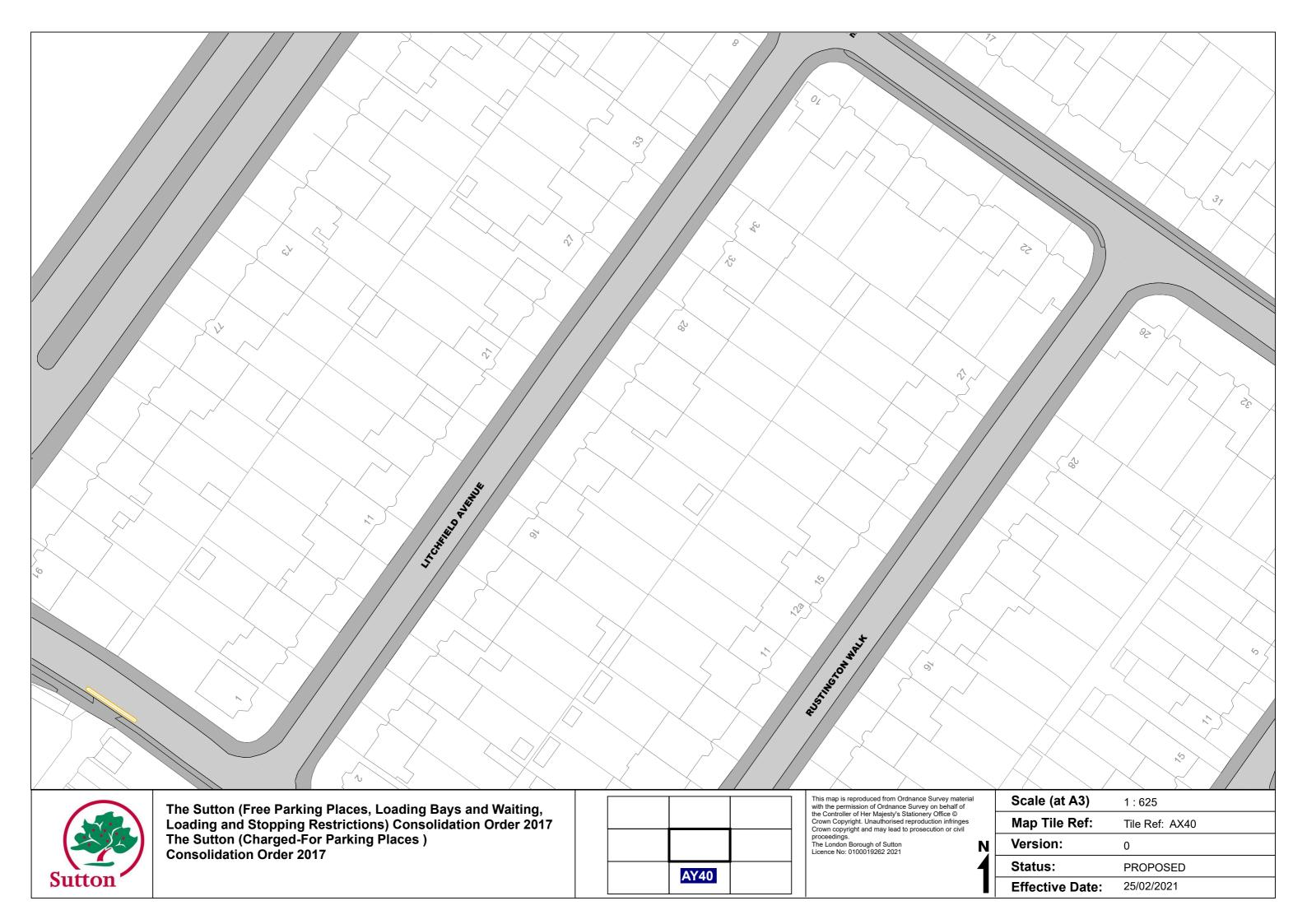
EXPLANATORY NOTE

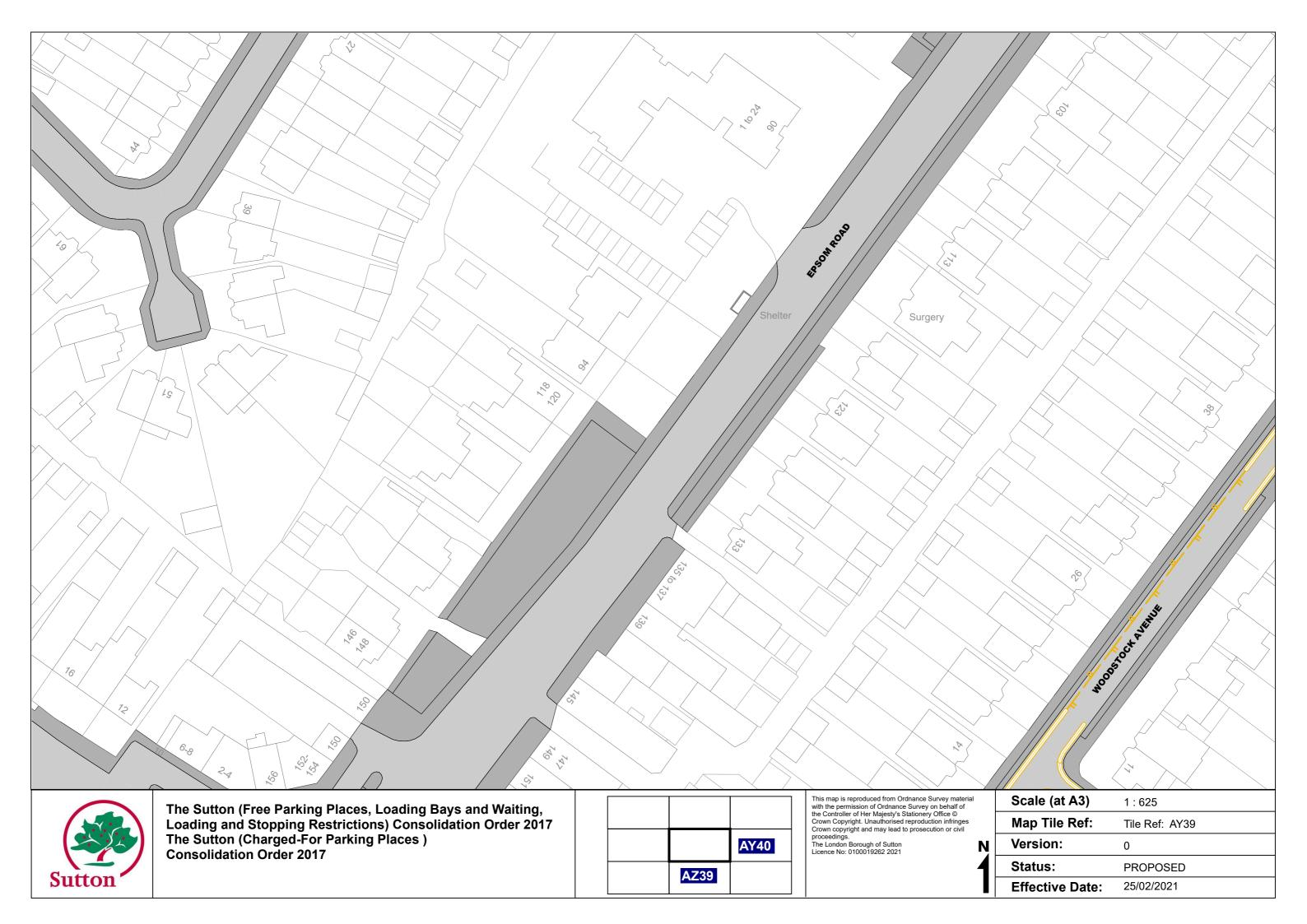
(This note is not part of the Order)

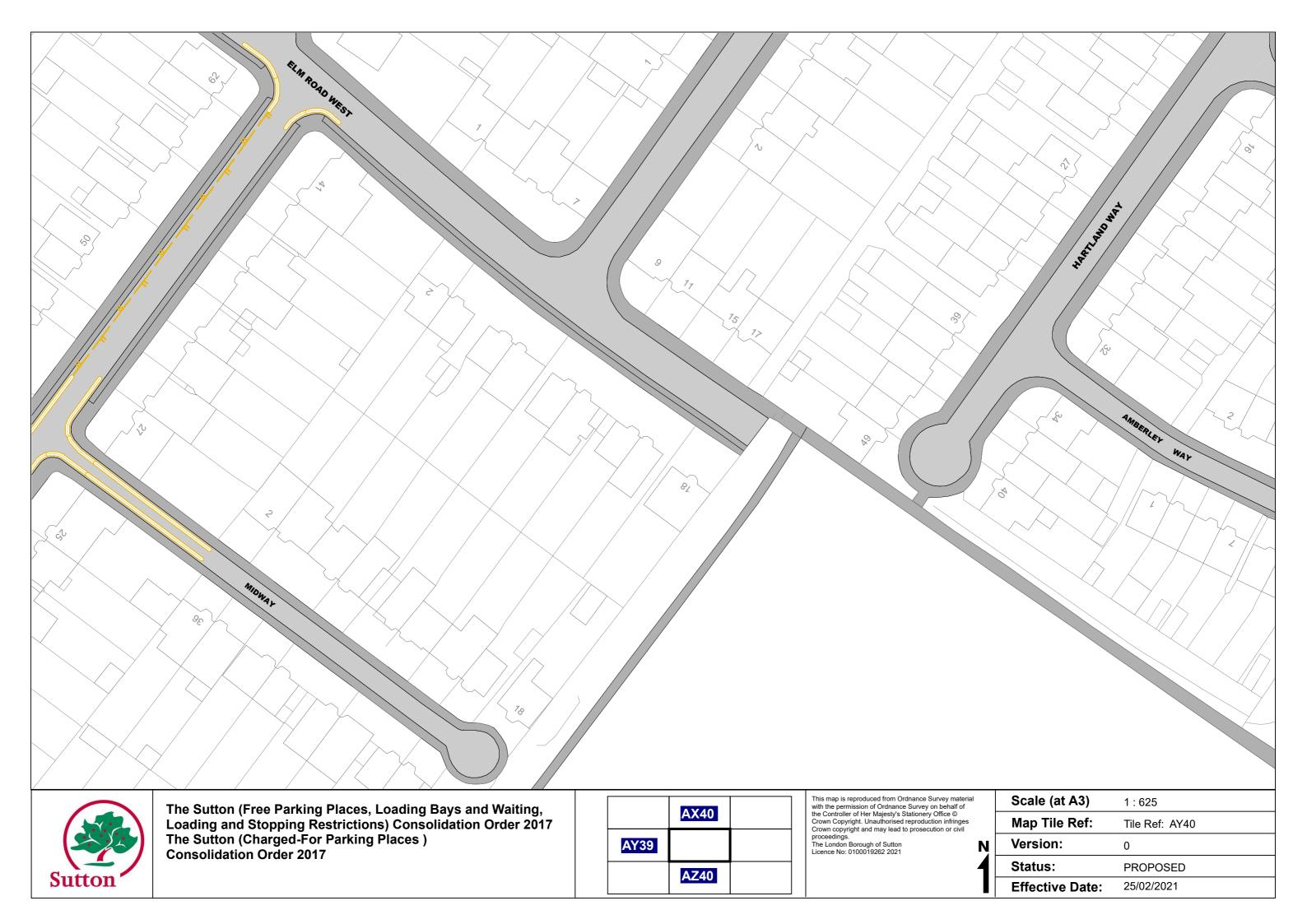
The purpose of this Order is to replace certain map tiles attached to **The Sutton (Free Parking Places, Loading Places and Waiting, Loading and Stopping Restrictions) Order 2017** the general effect of which will be to introduce or amend in certain locations the following parking and waiting changes:-

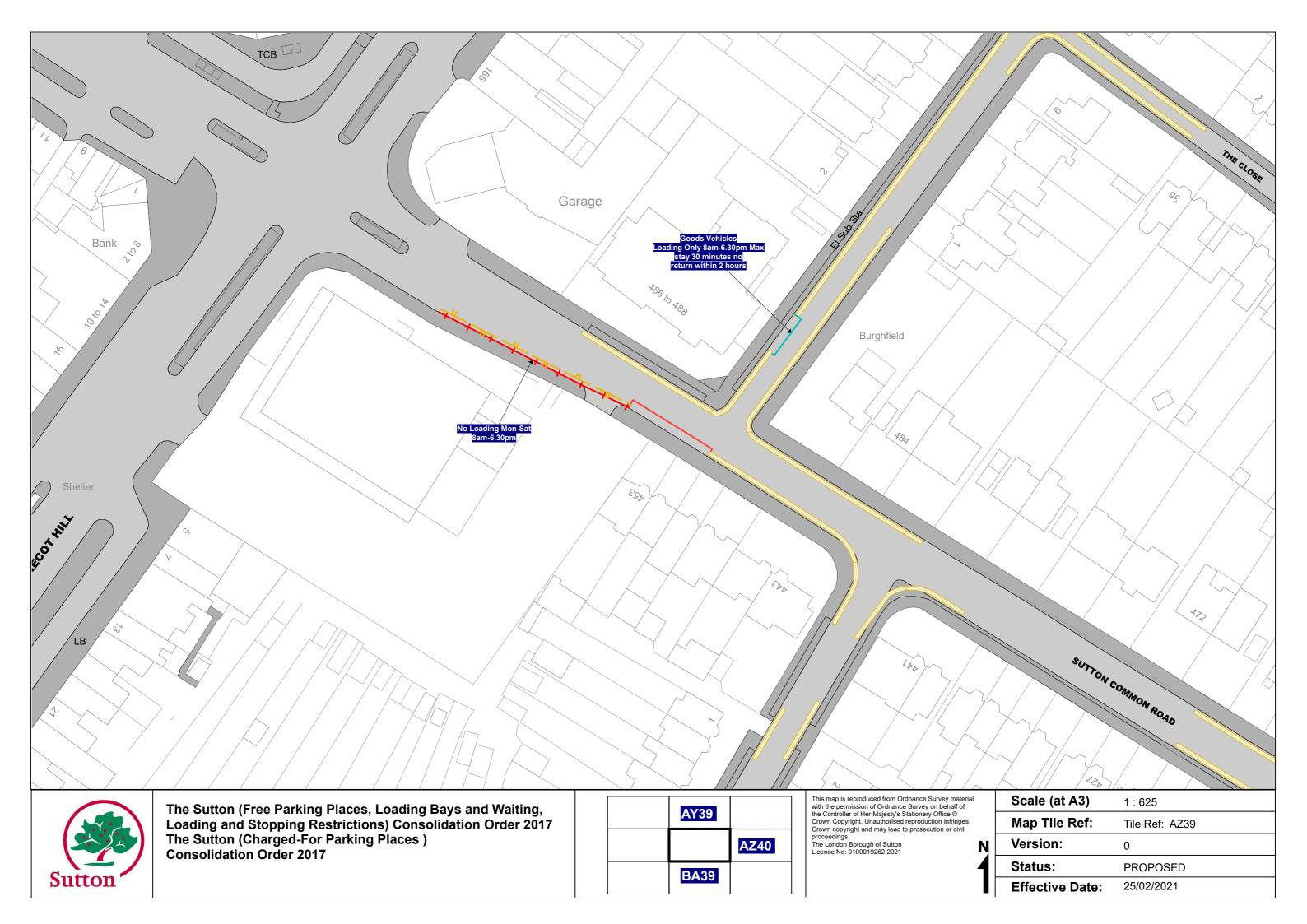
- (a) no waiting at any time (double yellow lines) restrictions.
 - at each junction between
 - o Morley Road and Ridge Road
 - Burleigh Road and Ridge Road
 - Thompson Close and Barrington Road
 - Hepworth Court and Barrington Road
 - Morden Way and Forest Road both junctions
 - Glenthorne Gardens and southern arm of Glenthorne Gardens
 - o Glenthorne Gardens and Forest Road
 - Romany Gardens and Forest Road
 - Ardleigh Gardens and Morden Way
 - o Romany Gardens and Morden Way both junctions
 - Elm Road West and Woodstock Avenue
 - Oakdene Mews and Ash Road
 - o Poplar Road and Ash Road
 - Selwood Road and Gillian Park Road
 - Gillian Park Road and Tonfield Road
 - entrance to Sutton Cemetery and Ridge Road
 - Warner Avenue and Hamilton Avenue
 - Watson Avenue and Hamilton Avenue
 - Brocks Drive and Hamilton Avenue
 - Caversham Avenue and Henley Avenue
 - Chertsey Drive and Henley Avenue
 - o north side of Chertsey Drive and Brocks Drive
 - Hamilton Avenue and Gander Green Lane
 - Kimpton Road and Gander Green Lane
 - Kew Crescent and Windsor Avenue
 - Sherborne Road and Barrington Road
 - Molesey Drive and Brocks Drive both junctions
 - Egham Crescent and Sunbury Road
 - Sunbury Road and Henley Avenue
 - The Meads and Henley Avenue
 - Windsor Avenue and Henley Avenue
 - on
 - Elm Road West across rear access road to Epsom Road and Woodstock Avenue
 - both sides of Woodstock Rise outside Nos 1 and 2
 - the east side of Sutton Common Road outside No 482
 - the inside kerb of Morden Way outside No 14 and No 68
 - the south side of Forest Road outside No 42
 - the inside kerb of Selwood Road outside No 18
 - both sides of Sutton Common Road south of Ridge Road outside No 358 and 329
 - o the south side of **Sherborne Road** along No 229 Sutton Common Road
 - o the west side on **Sutton Common Road** outside No 223
 - both sides of Sutton Common Road outside No 250.

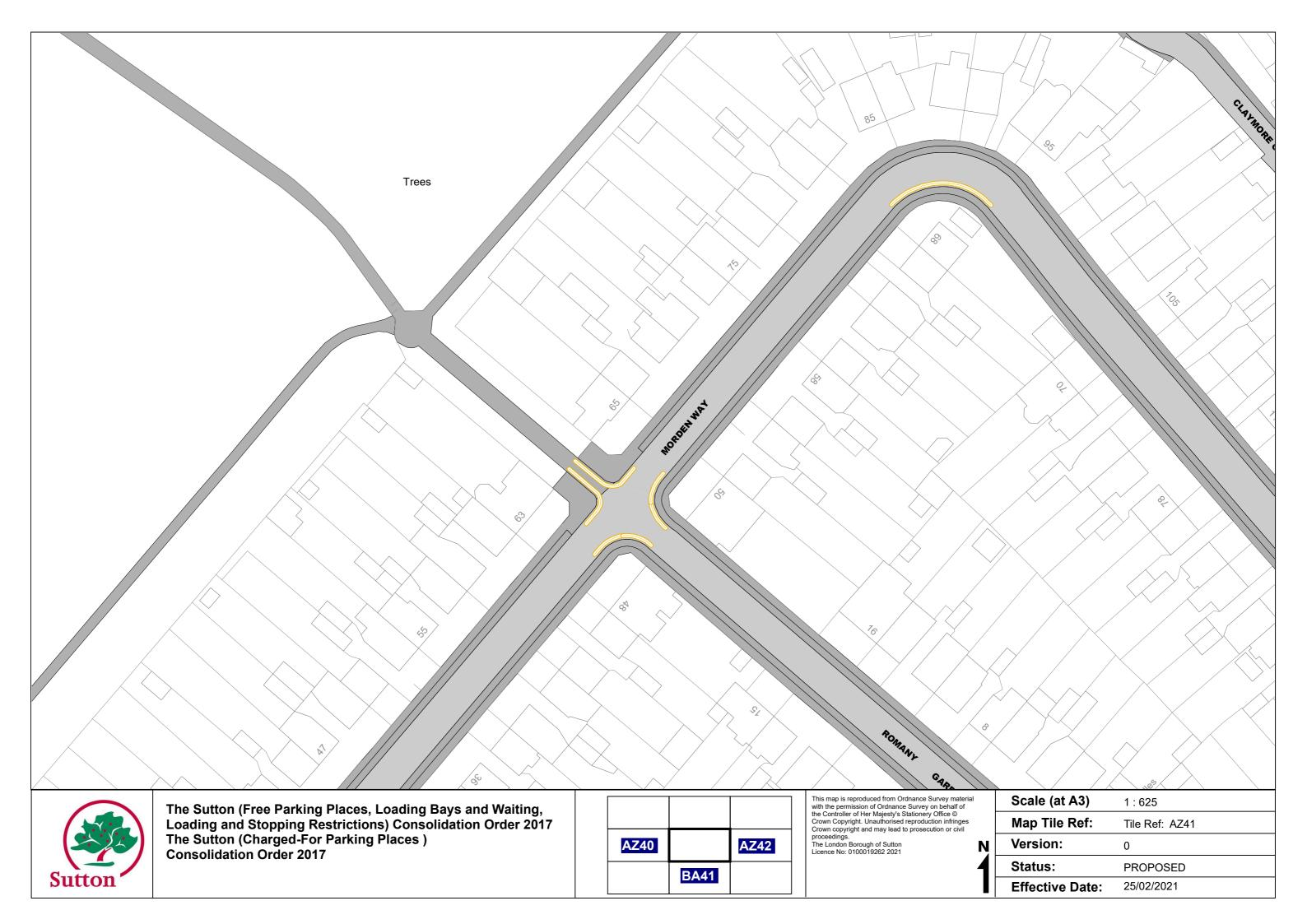
- Sutton Common Road across entrance to garages south of No 237 and outside No. 235
- the inner kerb of Poplar Road outside No 19 and 21
- the inner kerb of Ash Road opposite Oakdene Mews
- both side of Ridge Road outside Nos 121 and 123
- Ridge Road outside No 89
- both sides of Morley Road on the bend outside Nos 5 17
- the inner kerb of Glenthorne Close outside No 11
- both sides of Tonfield Road along No 361 and 363 Sutton Common Road
- north east side of Sutton Common Road between No 360 and 396 and on the south west side outside No 337 and 339
- Gander Green Lane opposite Kimpton Road
- Willow Walk to accommodate relocated bollards
- Walton Avenue outside No 3
- Windsor Avenue opposite Kingston Avenue
- Frogmore Gardens outside No 192 Henley Avenue and No 2 Frogmore Gardens
- both sides of Kingston Avenue outside No 67
- north side of Windsor Avenue outside No 70 and No 64
- o both sides of **Molesey Drive** along No 38a Kingston Avenue
- north east side of Hamilton Avenue outside No 192 and 198-200
- o south west side of **Hamilton Avenue** outside No 109
- reduction on both sides of Westbourne Avenue alongside No 103 and 105 Hamilton Avenue
- on Willow Walk at the south-eastern end
- Four Seasons Crescent extending from Kimpton Road
- o adjacent to No. 2 Sandiford Road in Kimpton Road
- Sandiford Road outside Nos. 9 and 12
- (b) no waiting (single yellow line) restrictions operating Monday to Saturday between 8am and 6.30pm
 - on the northern side of Woodstock Avenue outside No 20 to 36
 - on the northern side of **Woodstock Avenue** between No 44 to 62
 - on both sides of Gander Green Lane adjoining existing double yellow lines between Nos 327 and 353
 - on both sides of Gander Green Lane from the Red Route to the double yellow lines at junction with Windsor Avenue
- (c) no waiting (single yellow line) restrictions operating Monday to Friday between 9am and 5.30pm on the north east side of **Willow Walk** south east of Kimpton Road
- (d) limited time parking bay operating Monday to Saturday between 8am and 6.30pm maximum stay 1 hour no return within 2 hours on the east side of **Sutton Common Road** outside Nos. 252 to 256
- (e) goods vehicles only loading bay operating at any time on the west side of **Minden Road** outside Nos 6 and 8
- (f) amend the map-based tiles to the schedule attached to The Sutton (Charged for Parking Places) Order 2017 and to The Sutton (Free Parking Places, Loading Places and Waiting, Loading and Stopping Restrictions) Order 2017 to match conditions as they exist on site.

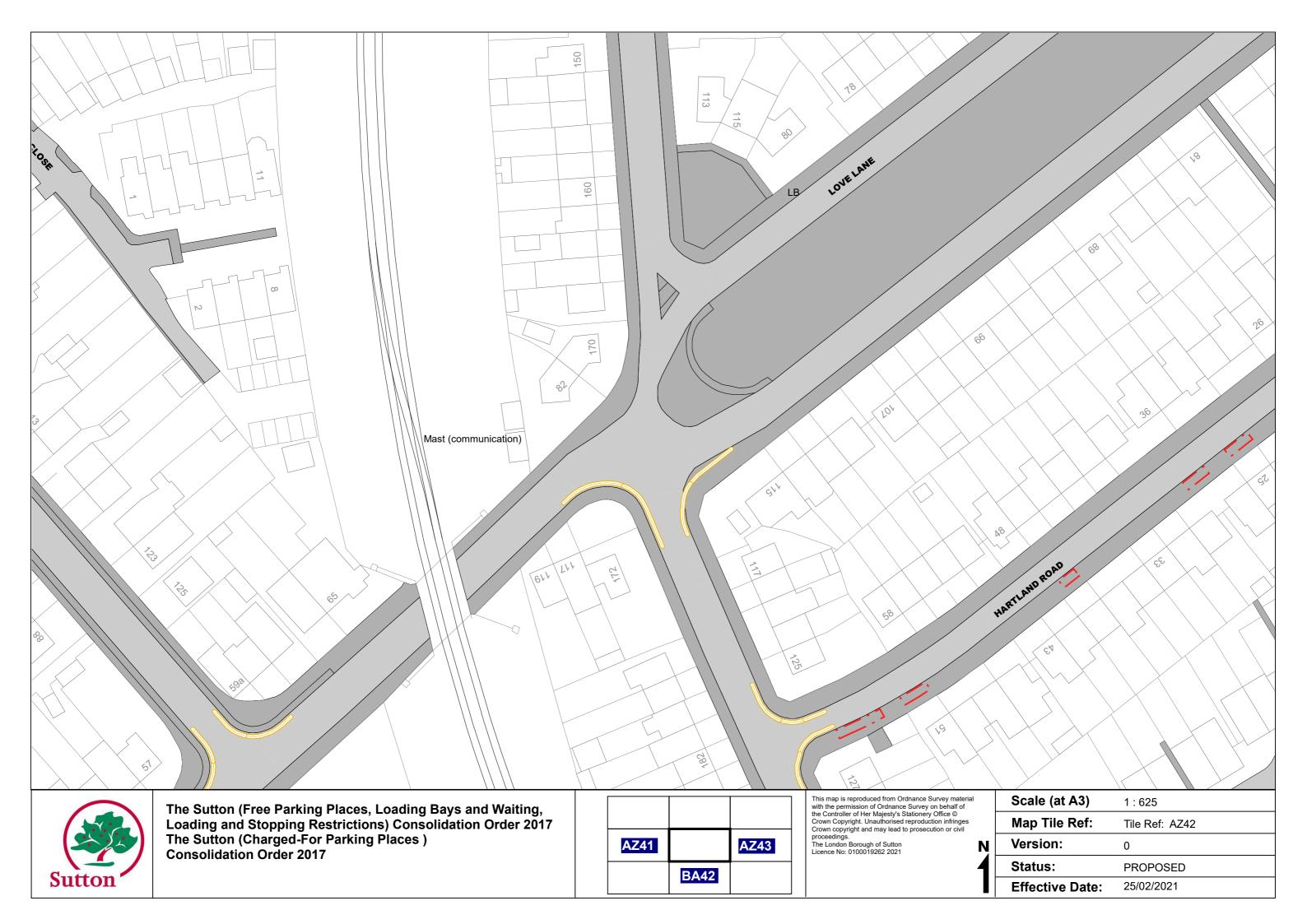


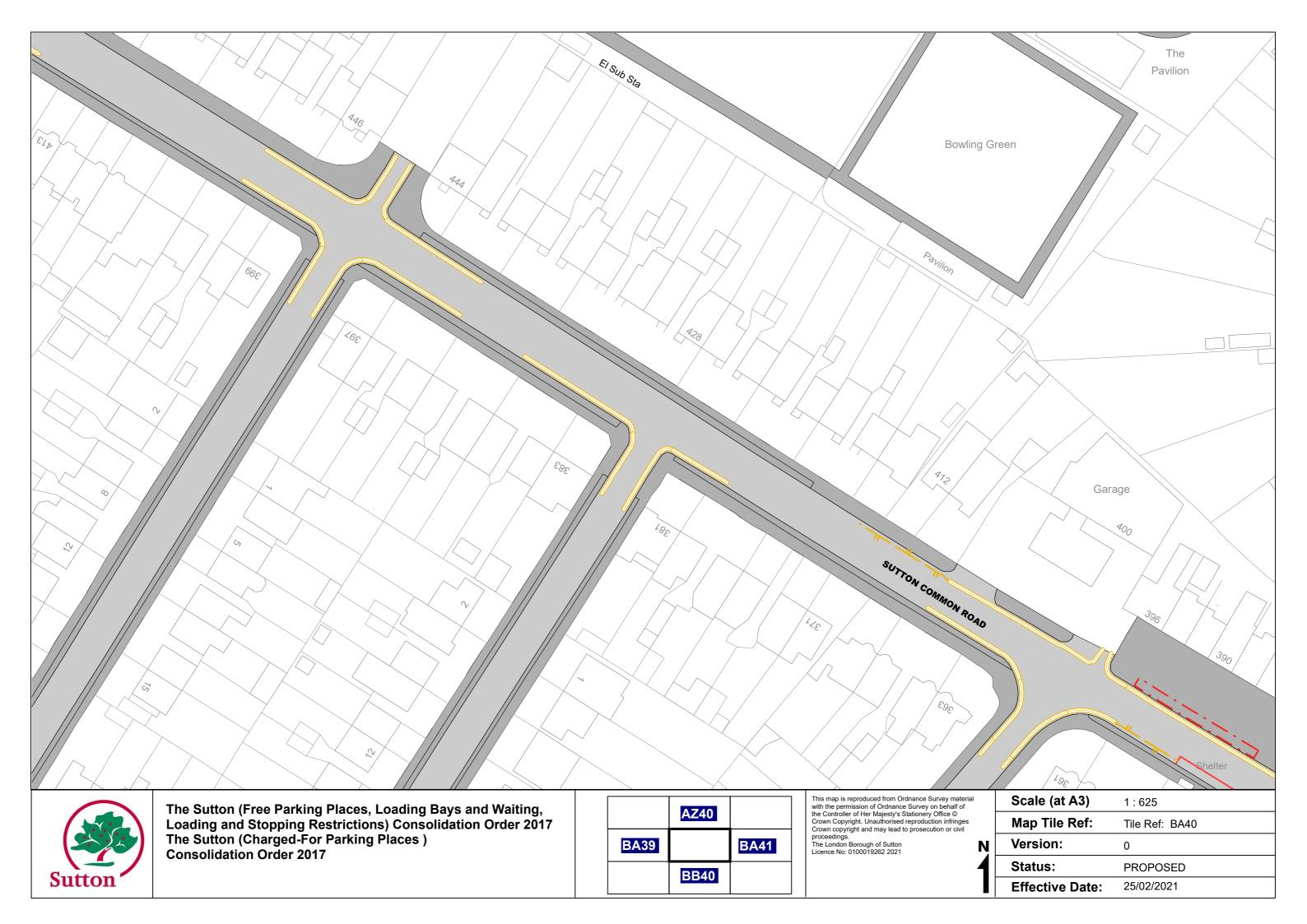


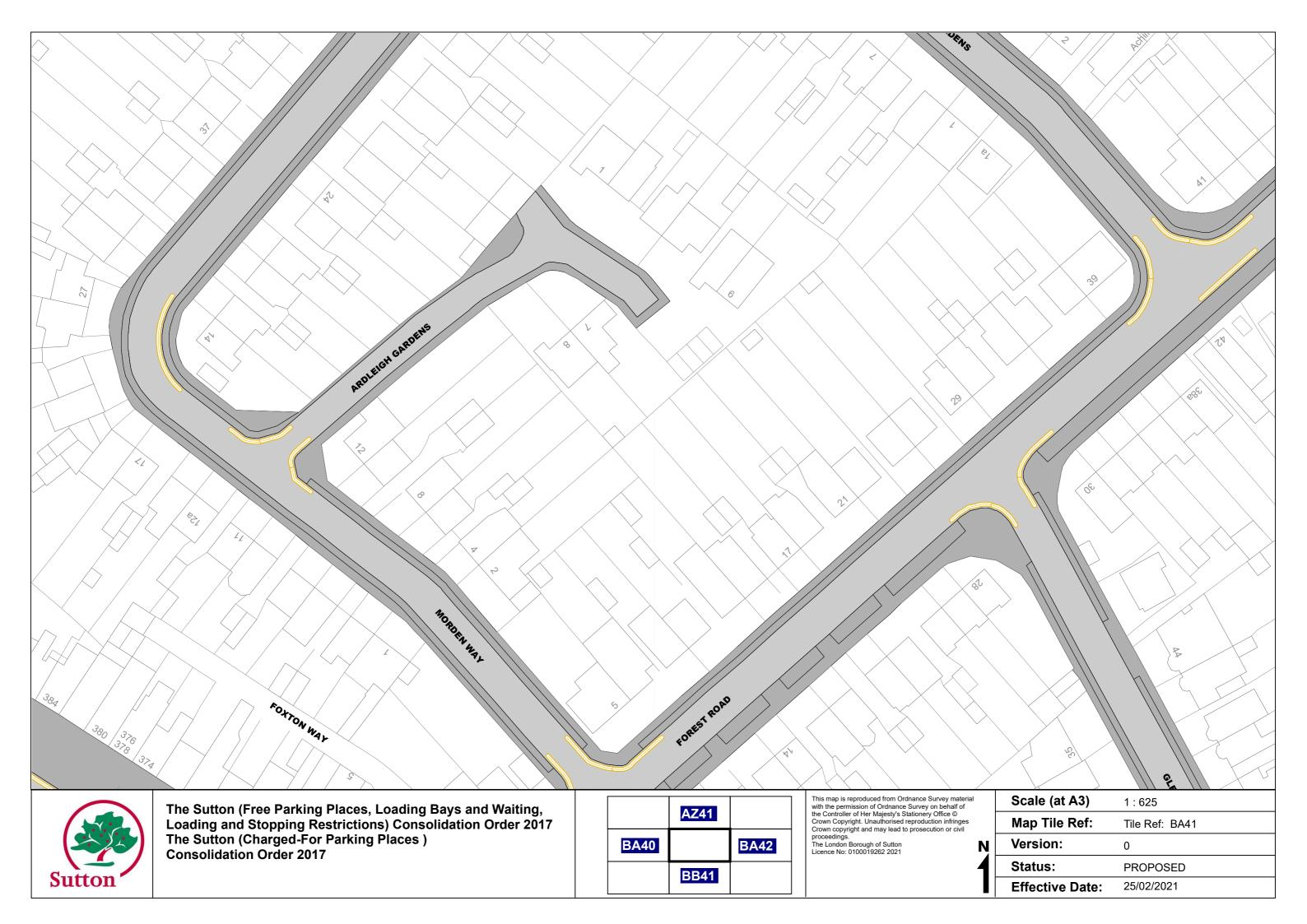


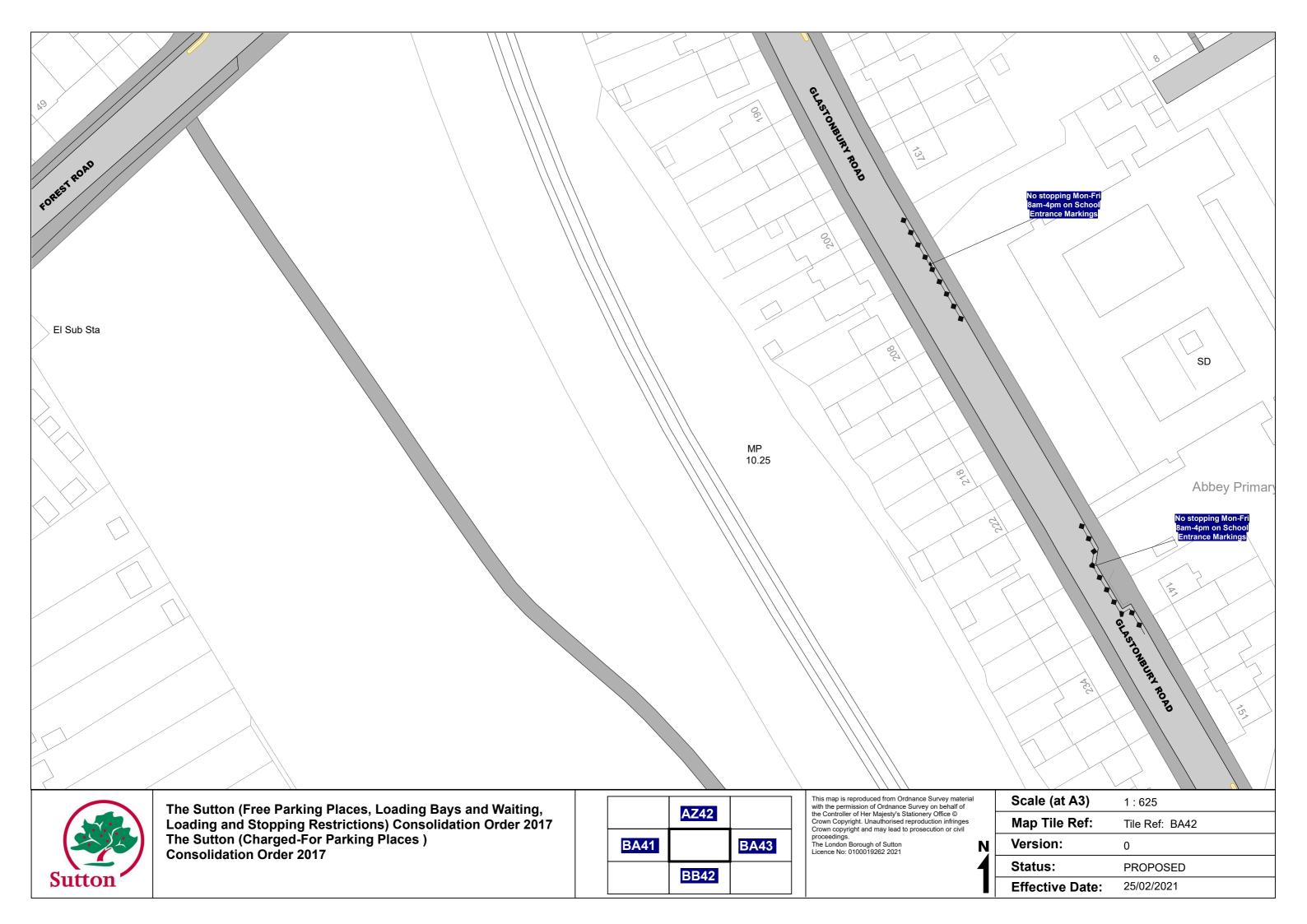


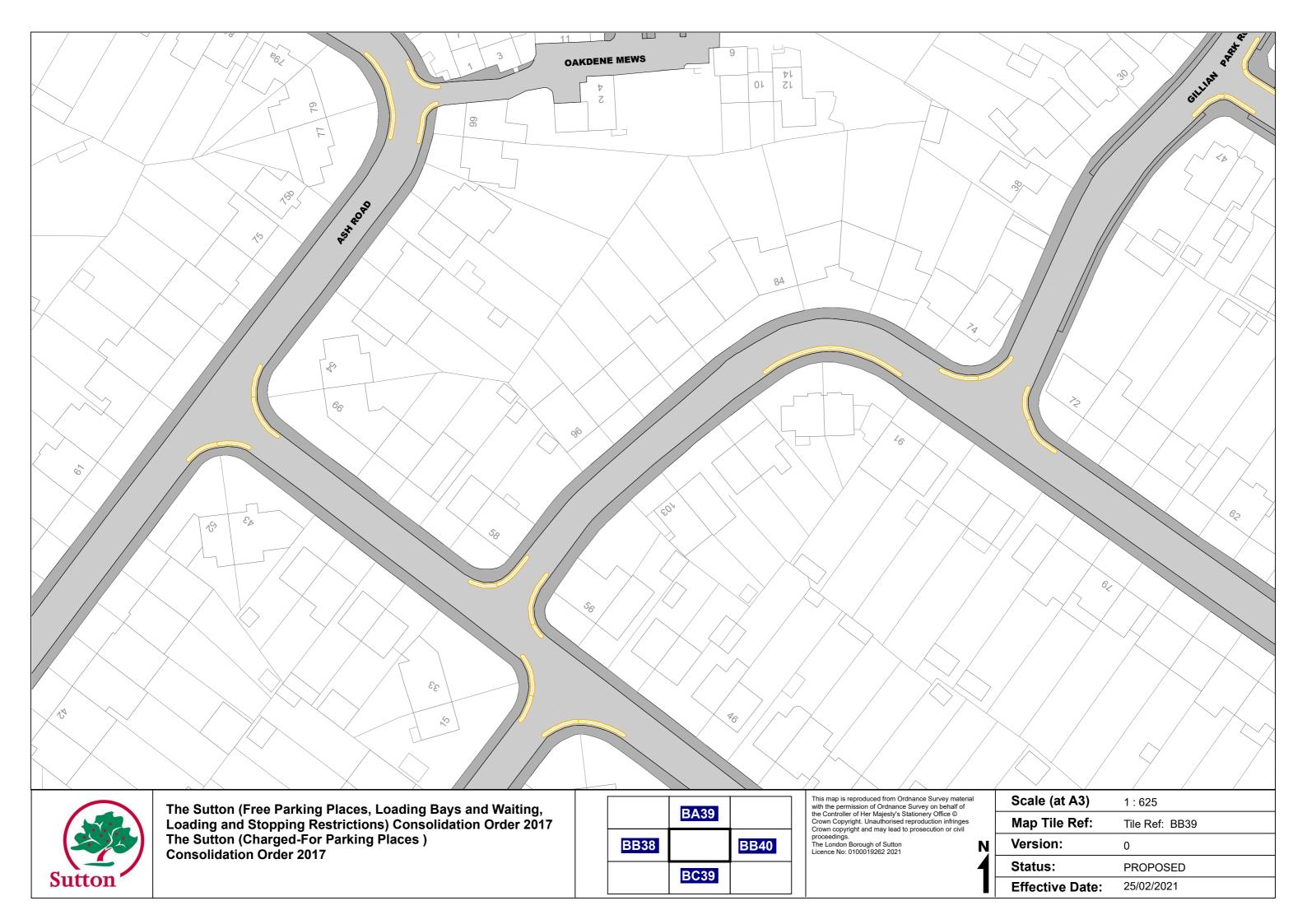


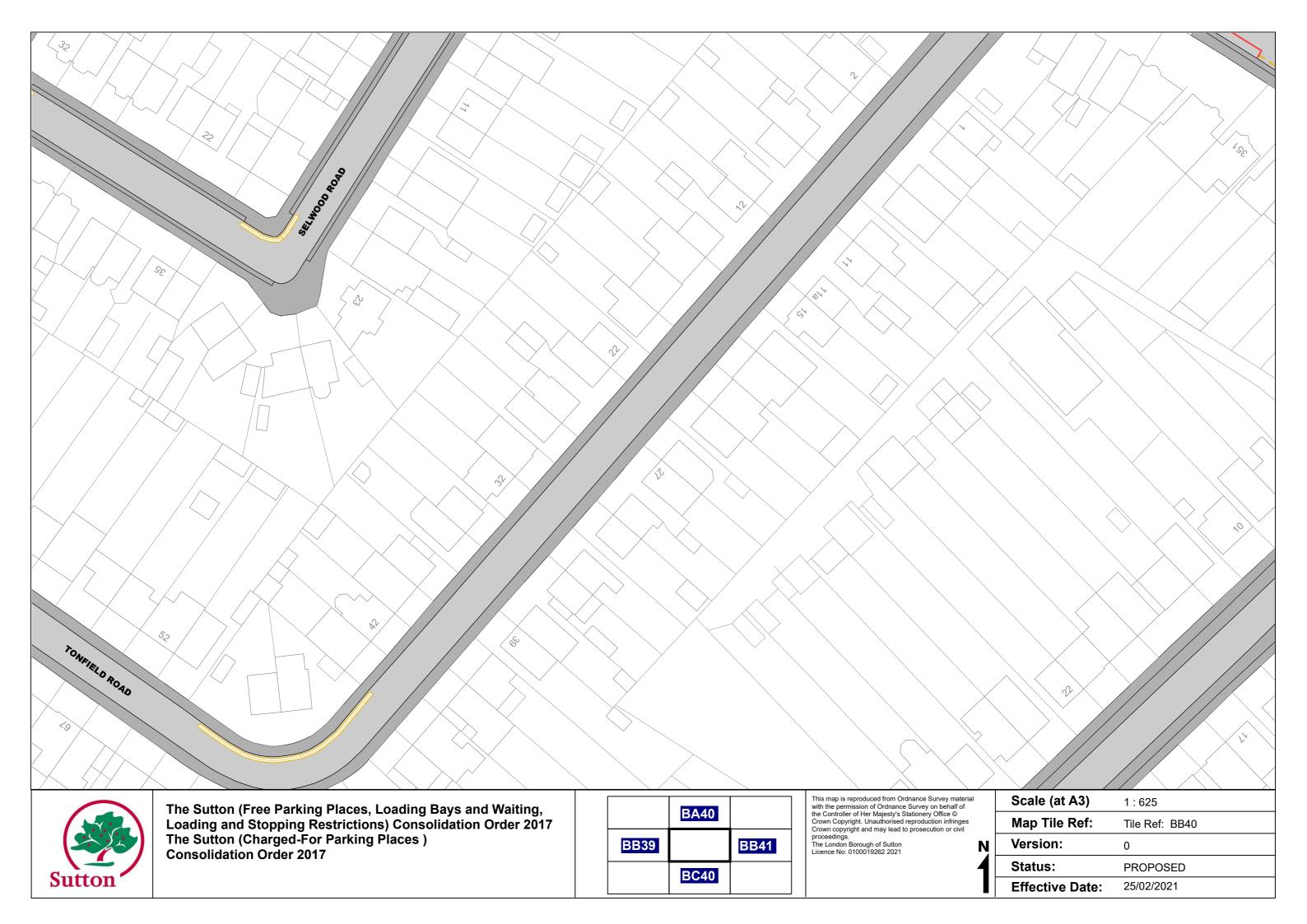


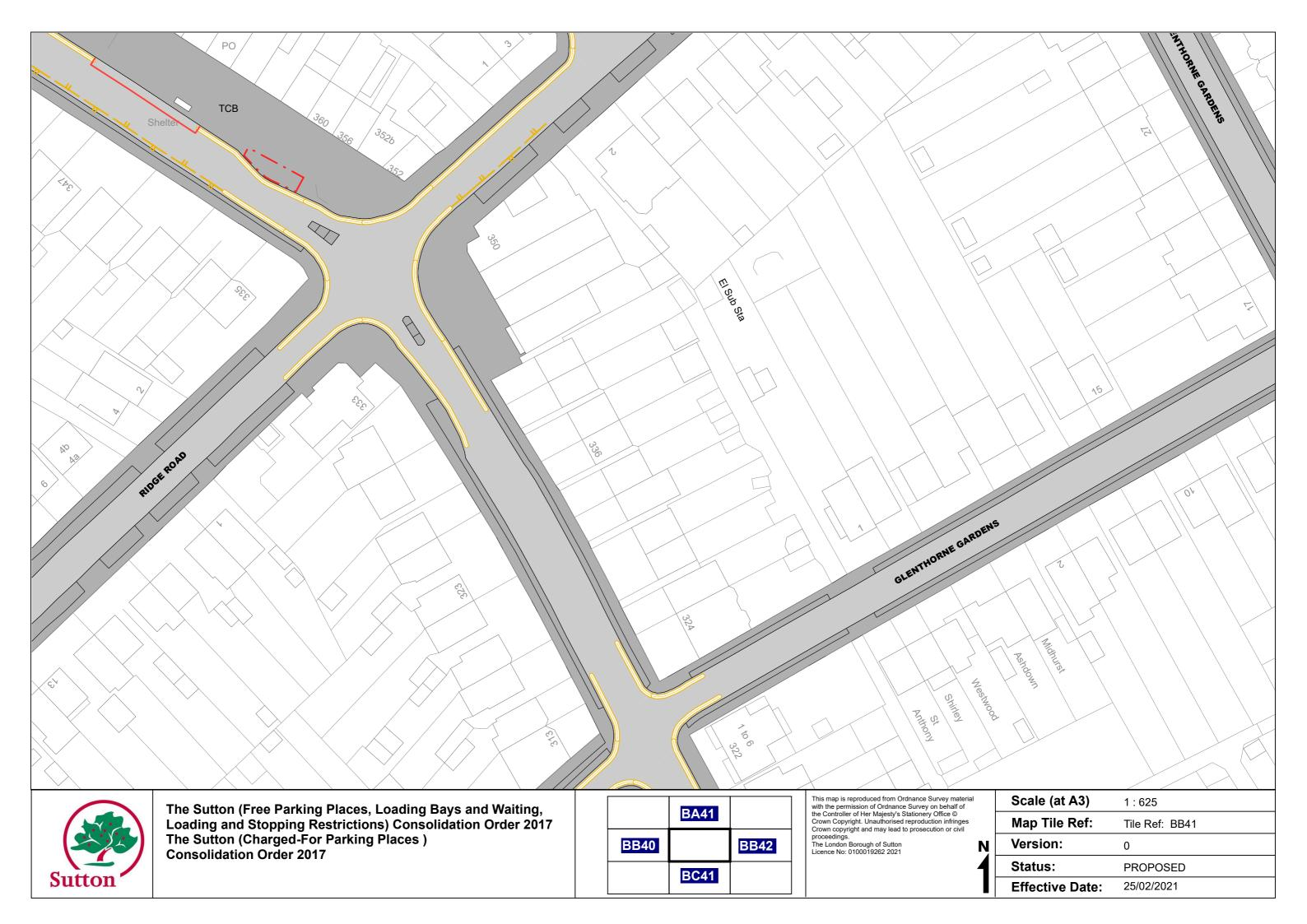


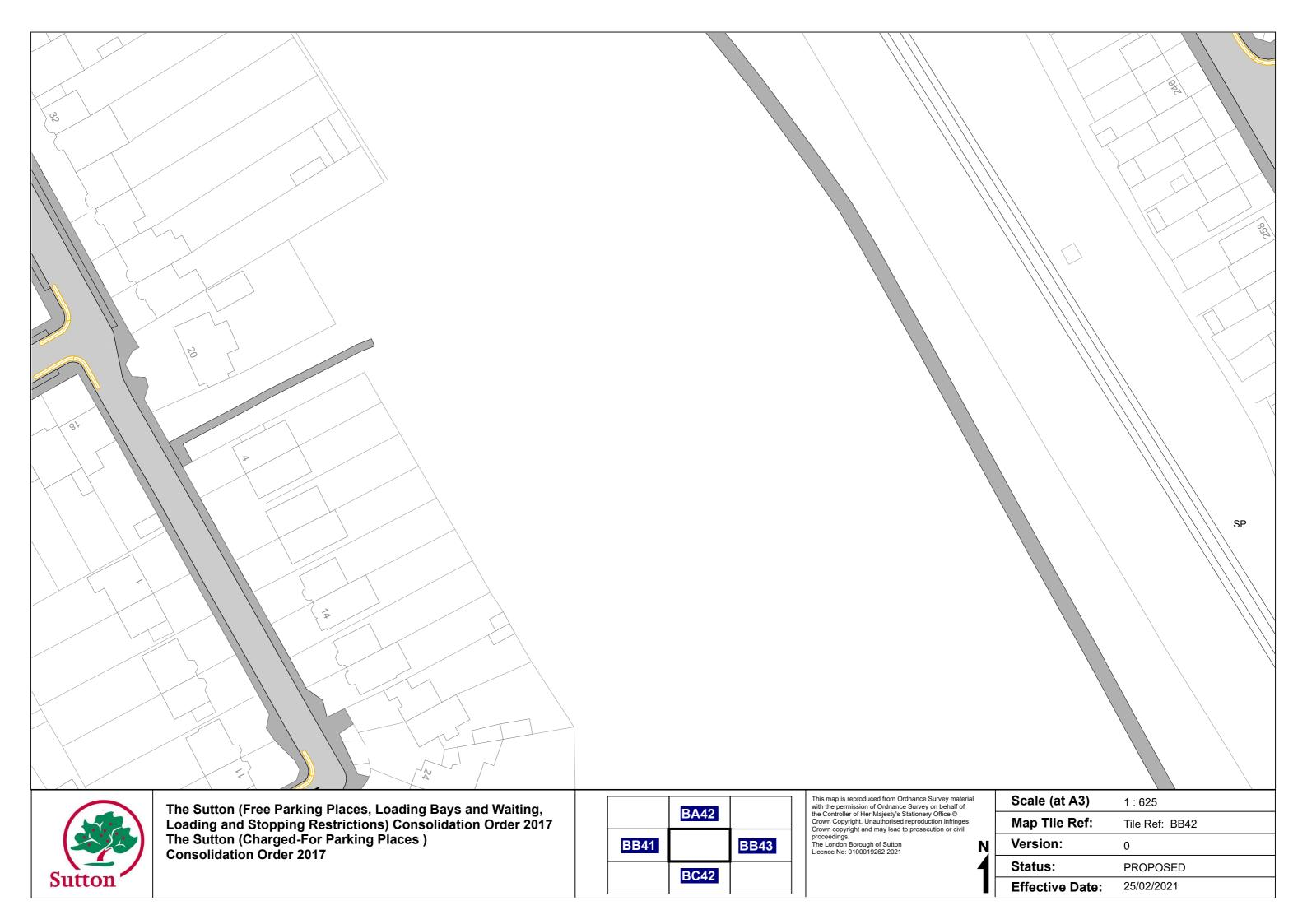


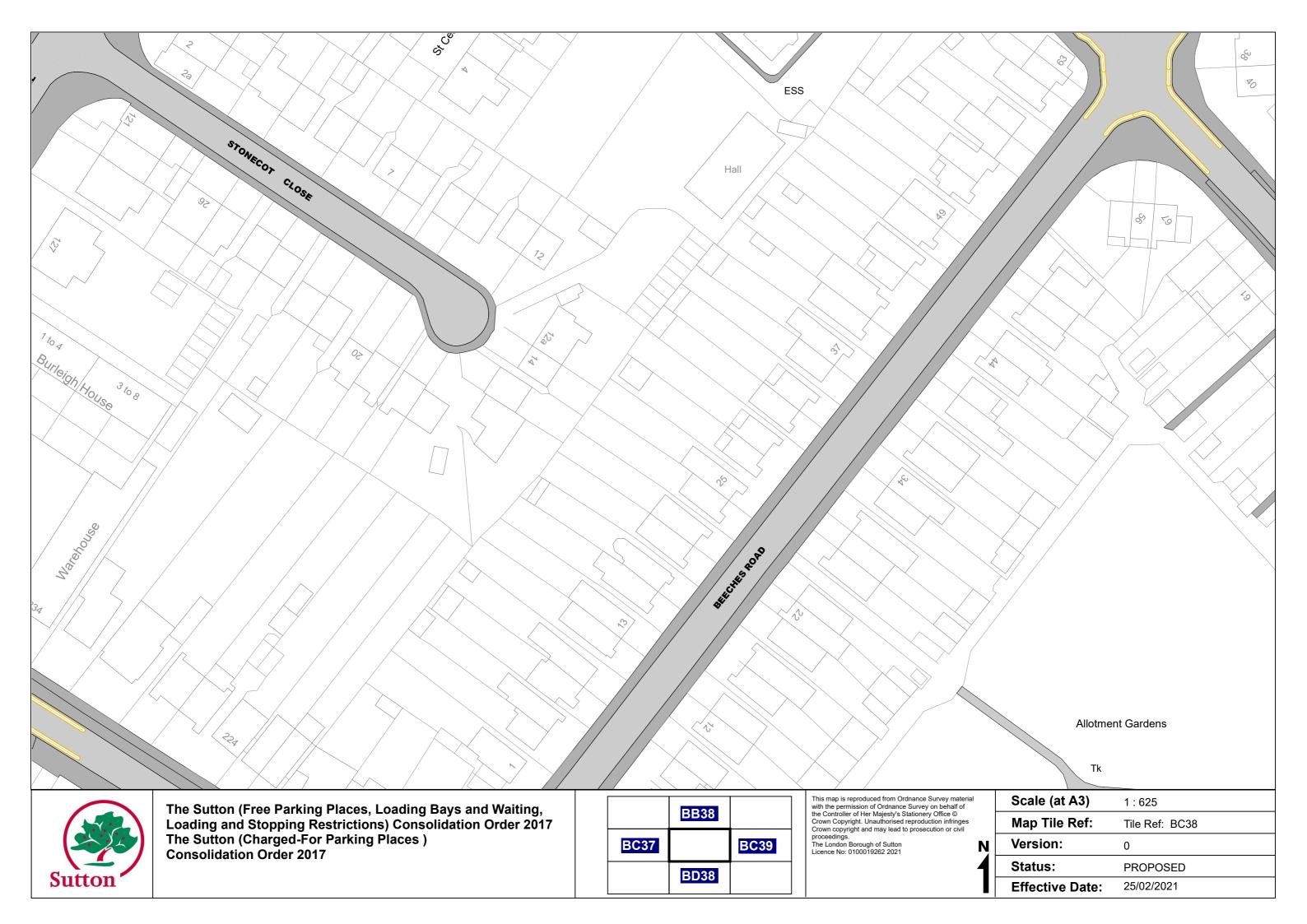


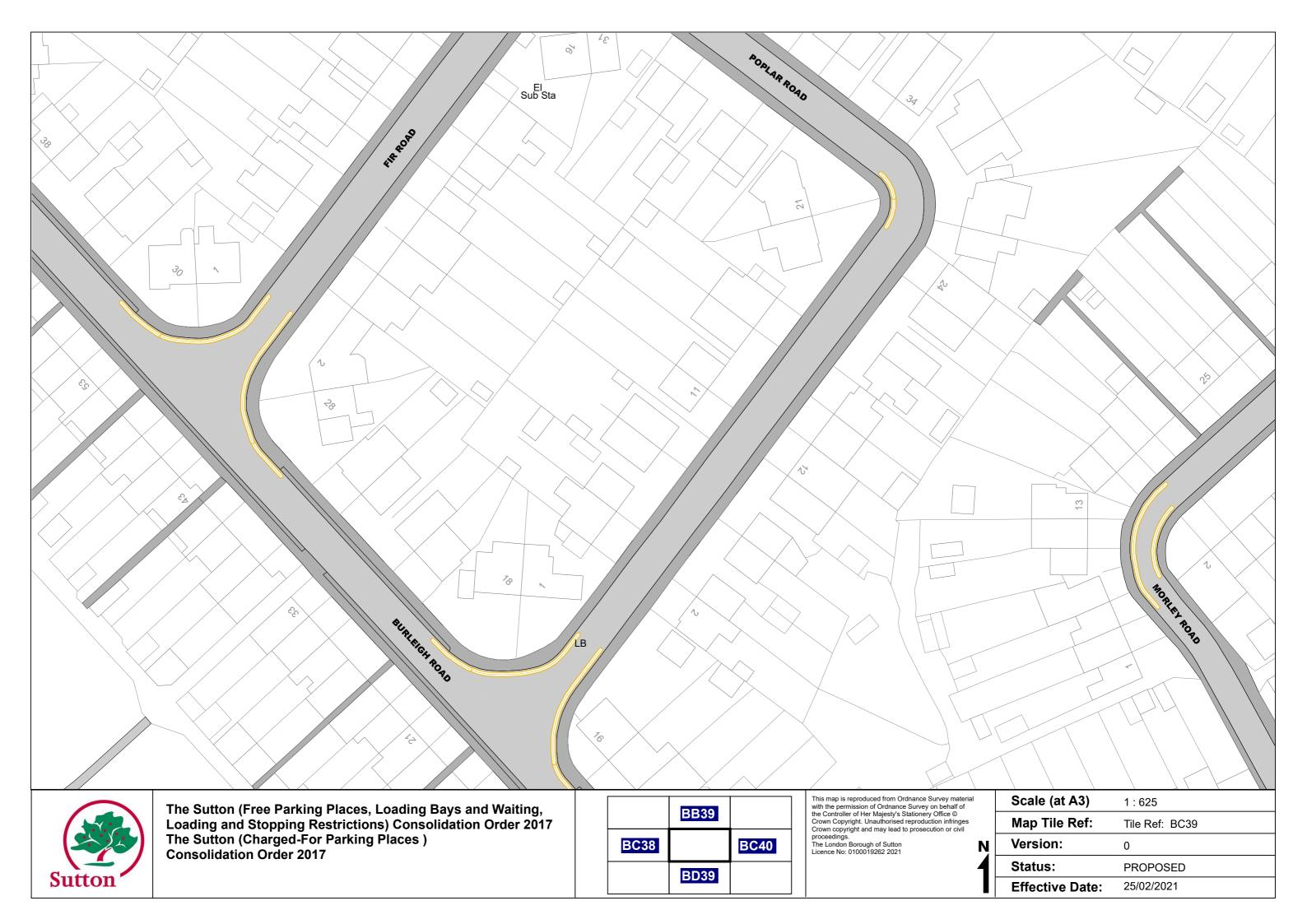


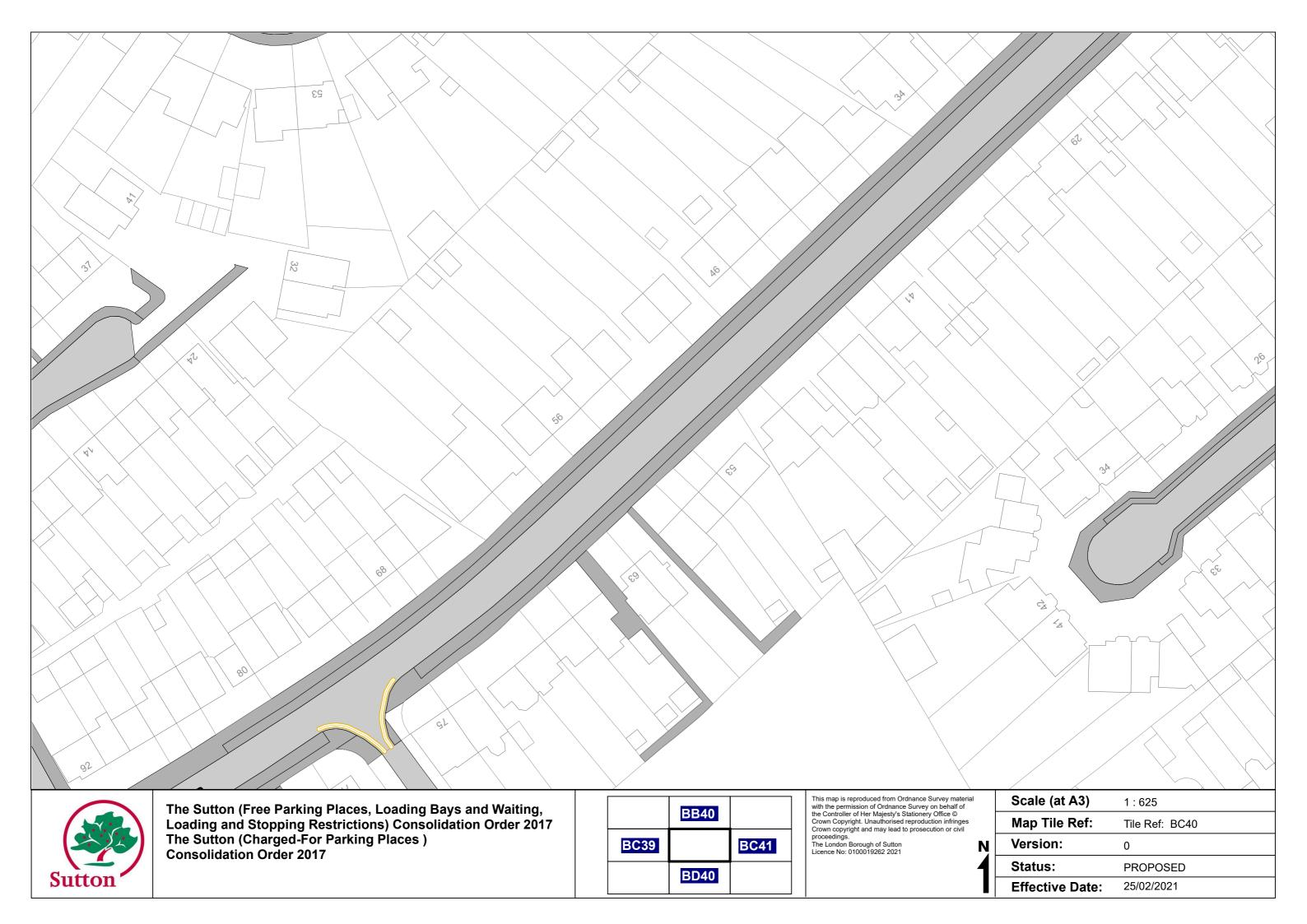


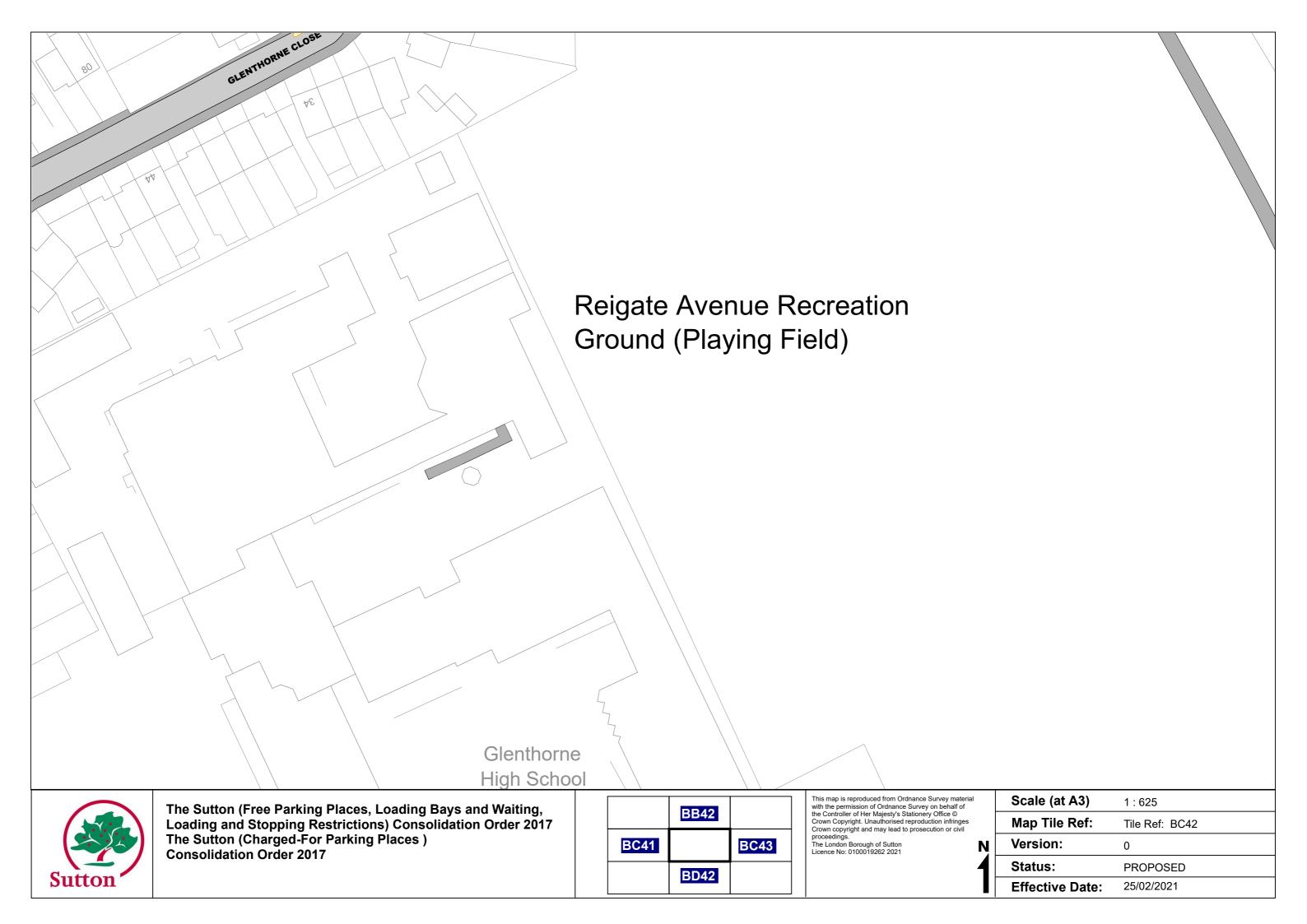


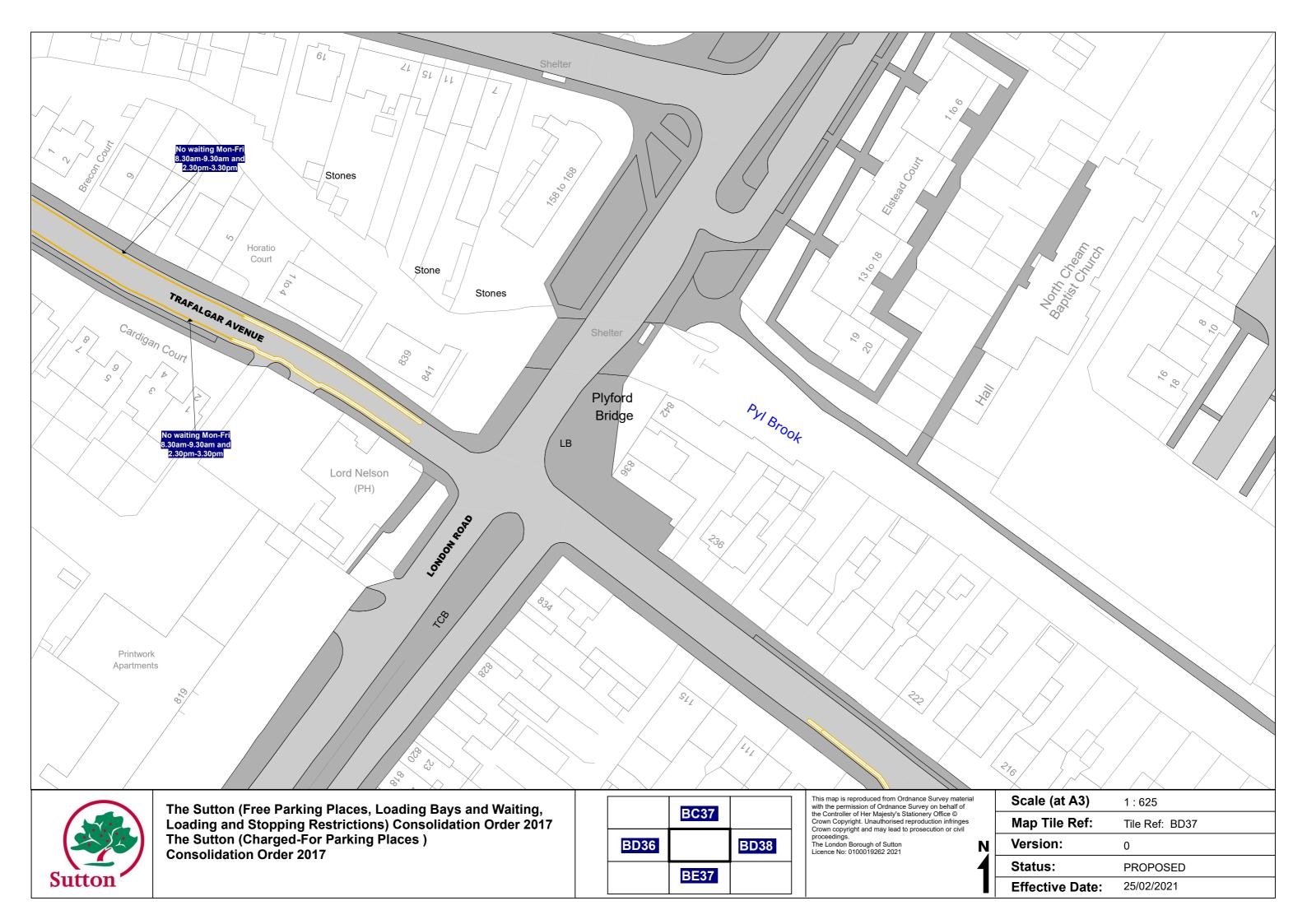


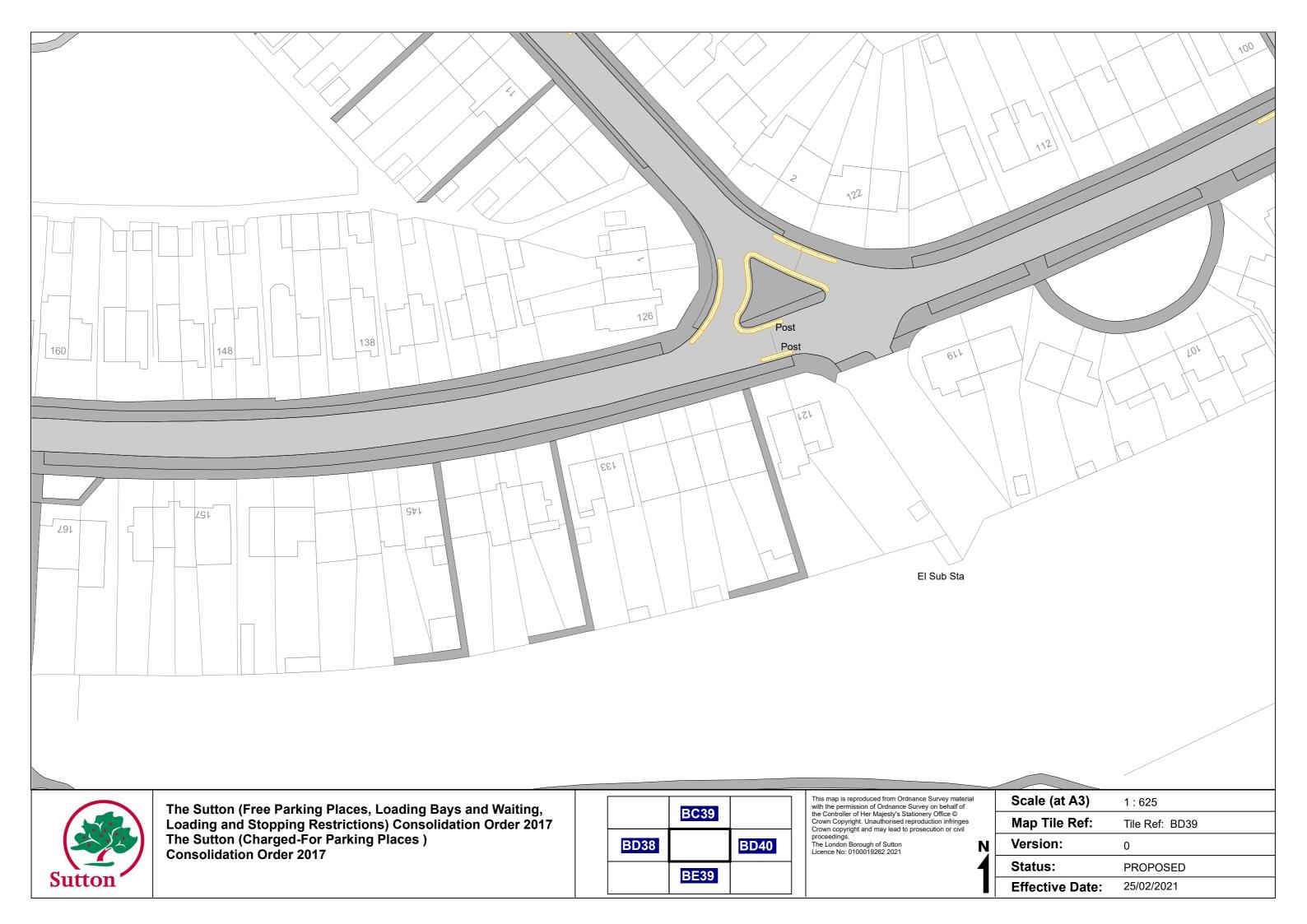


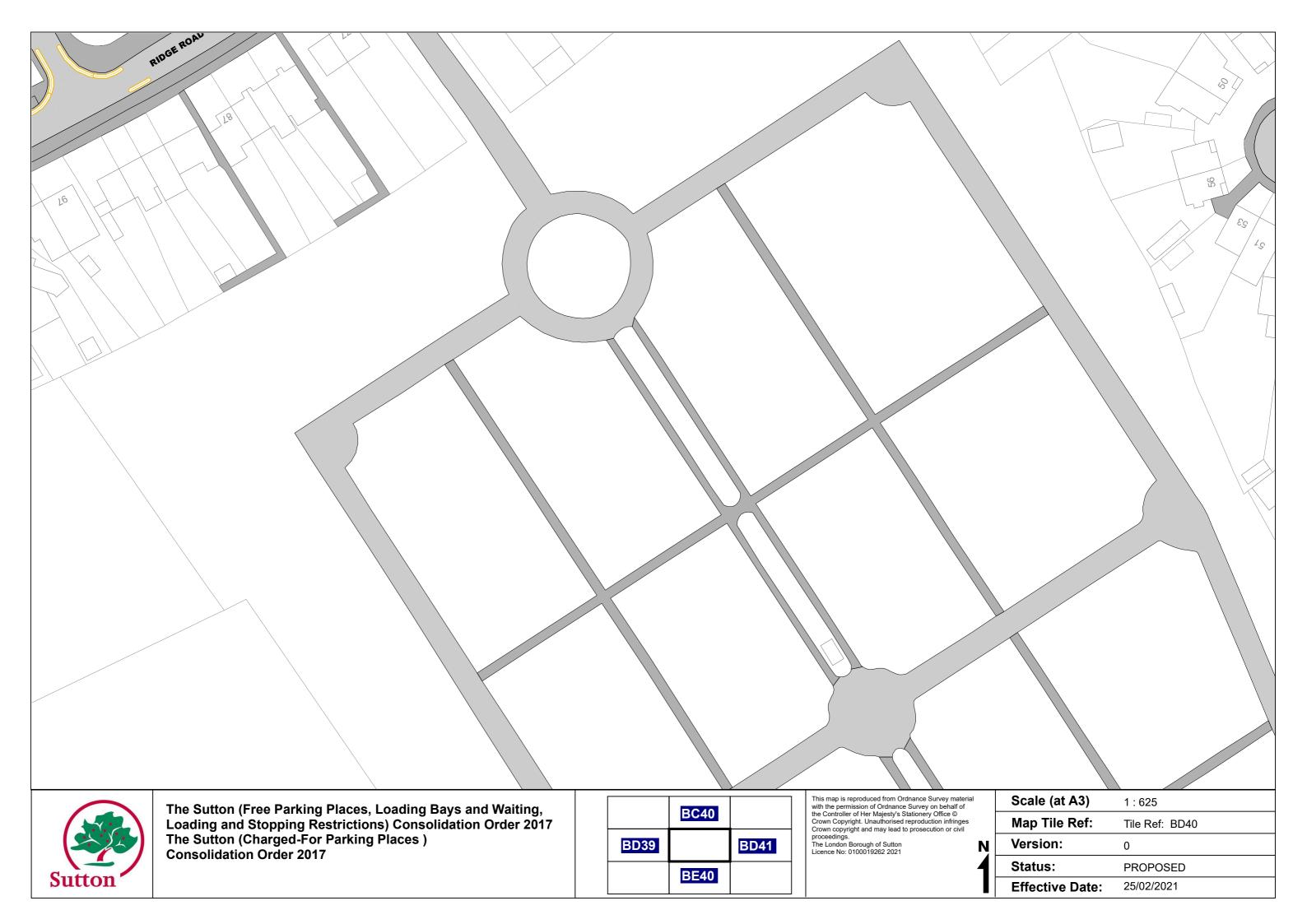


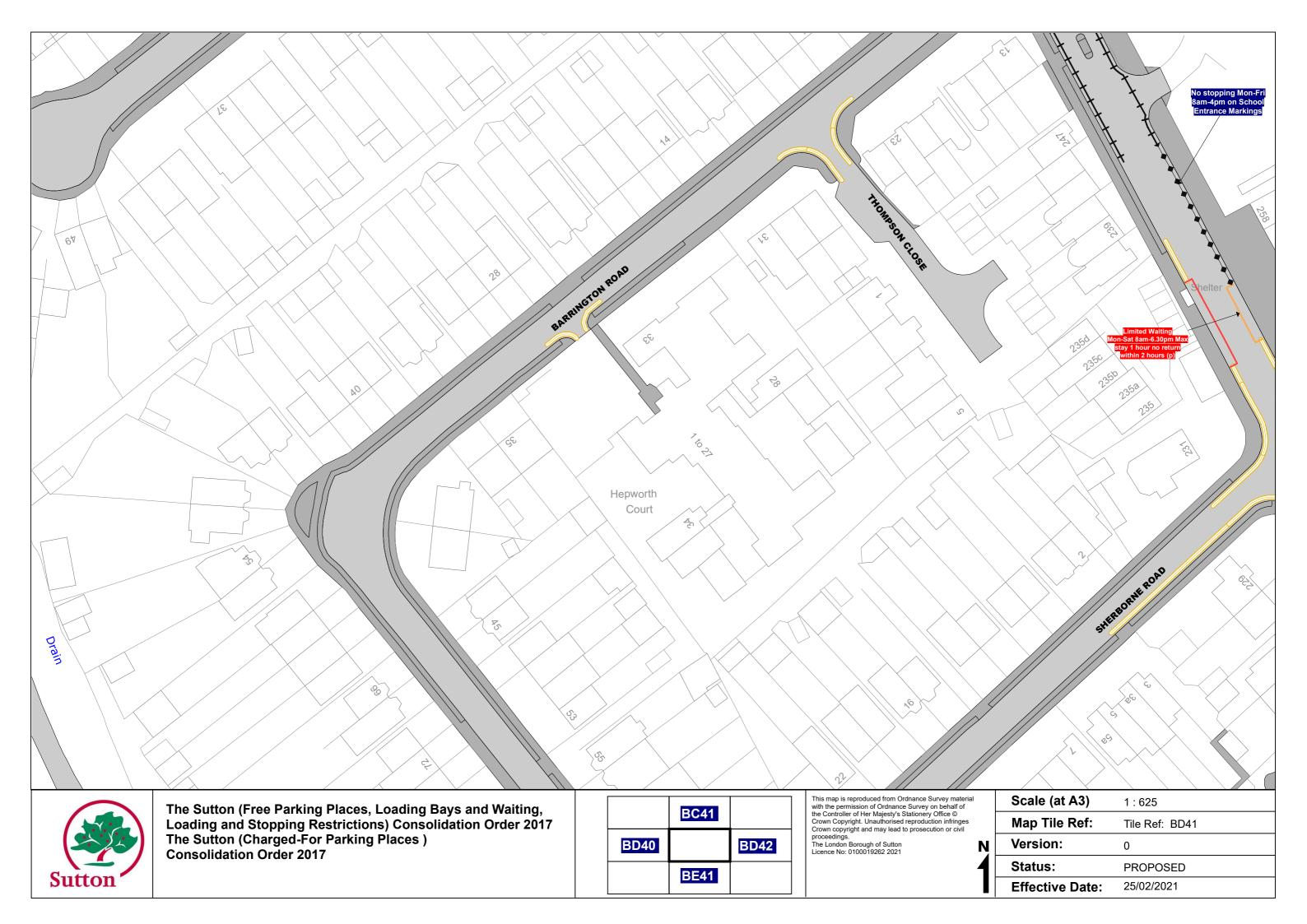


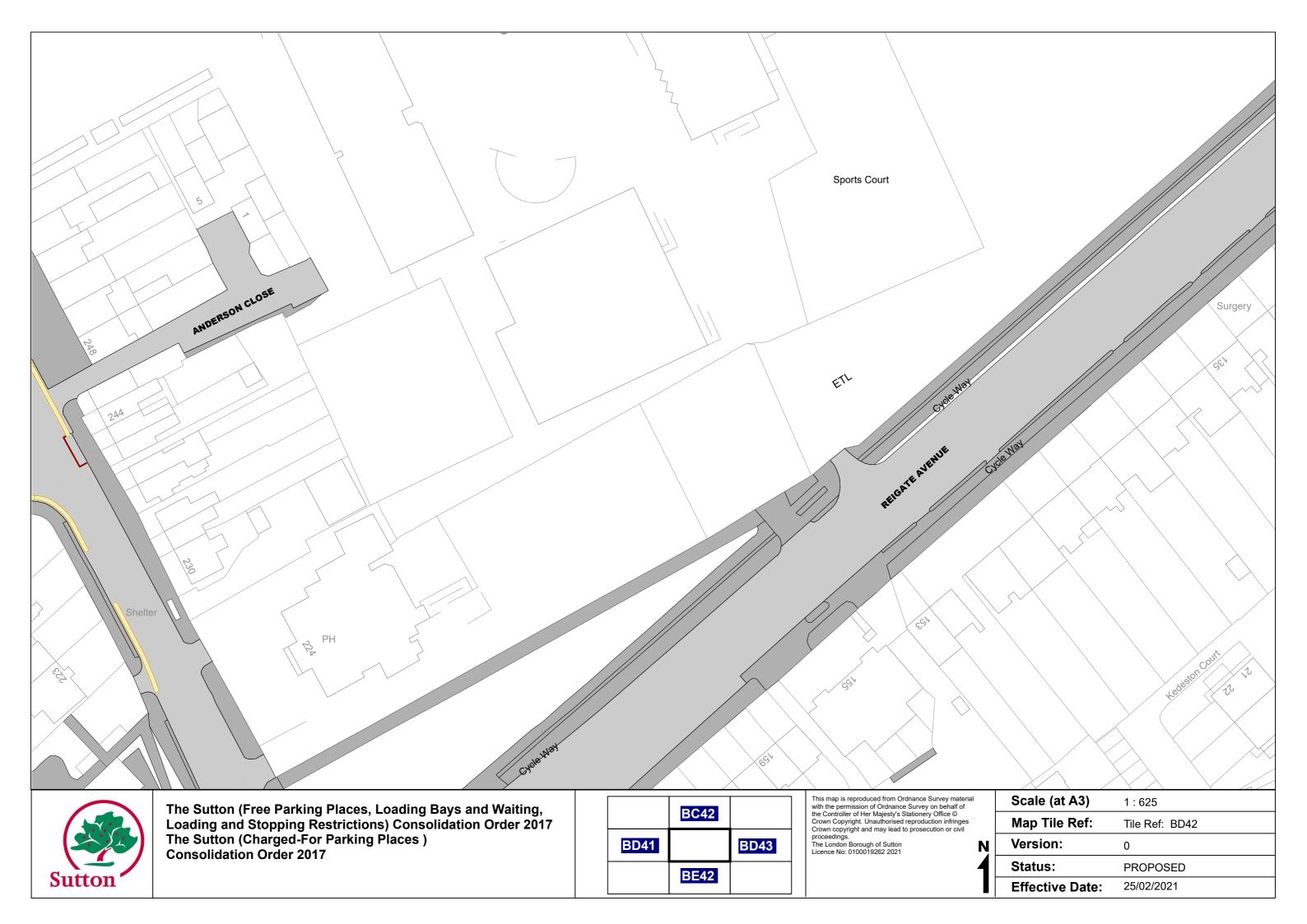


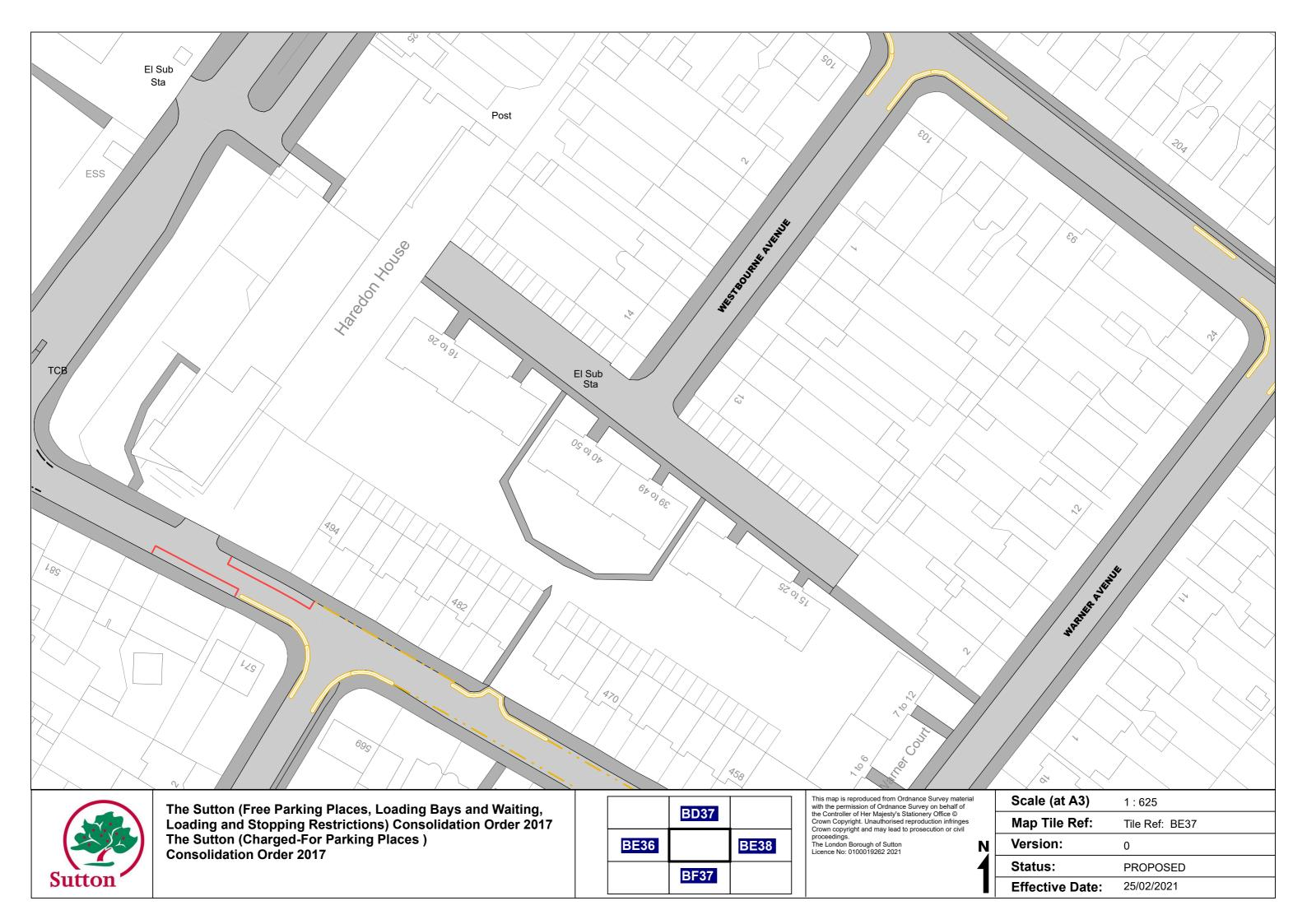


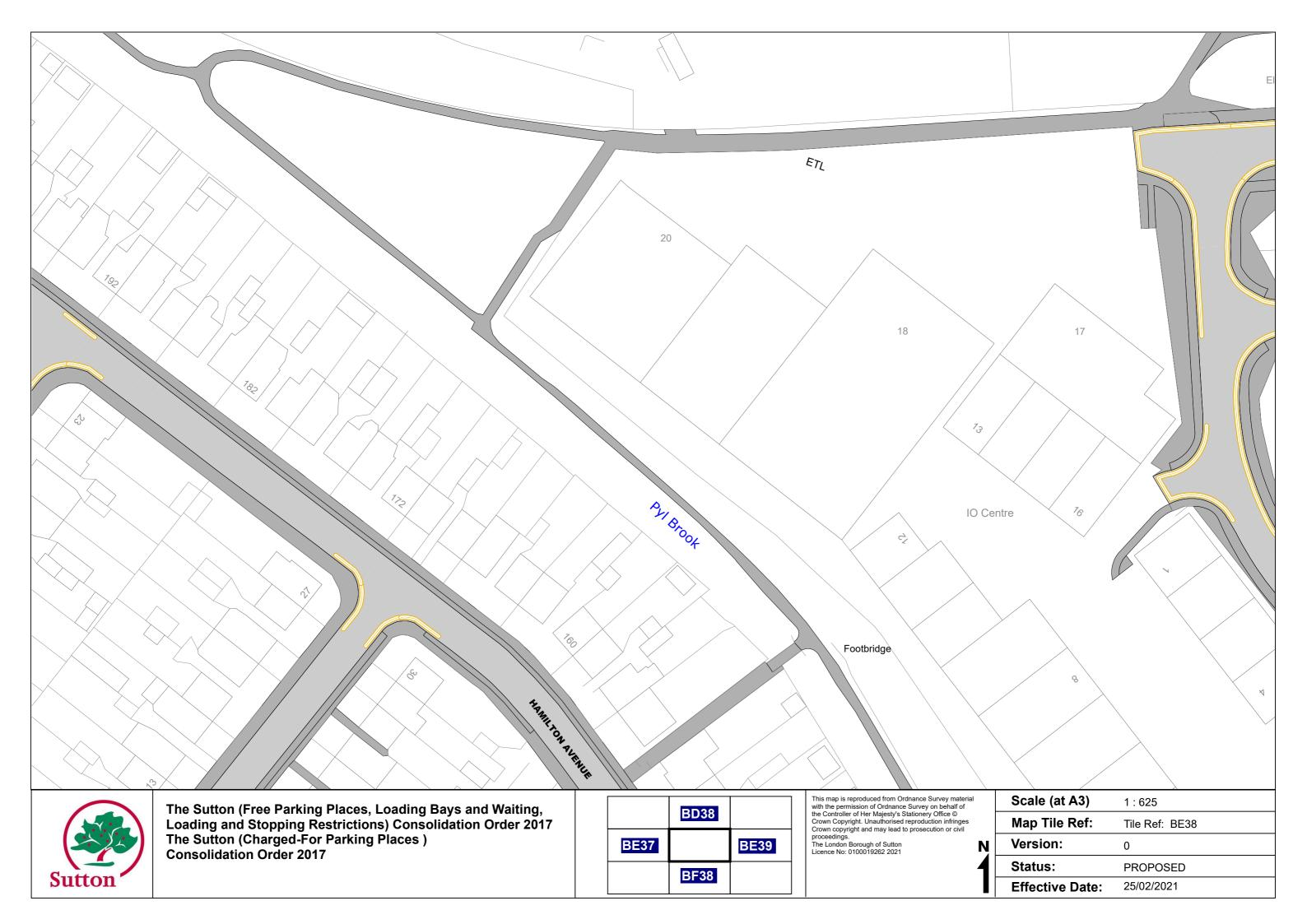


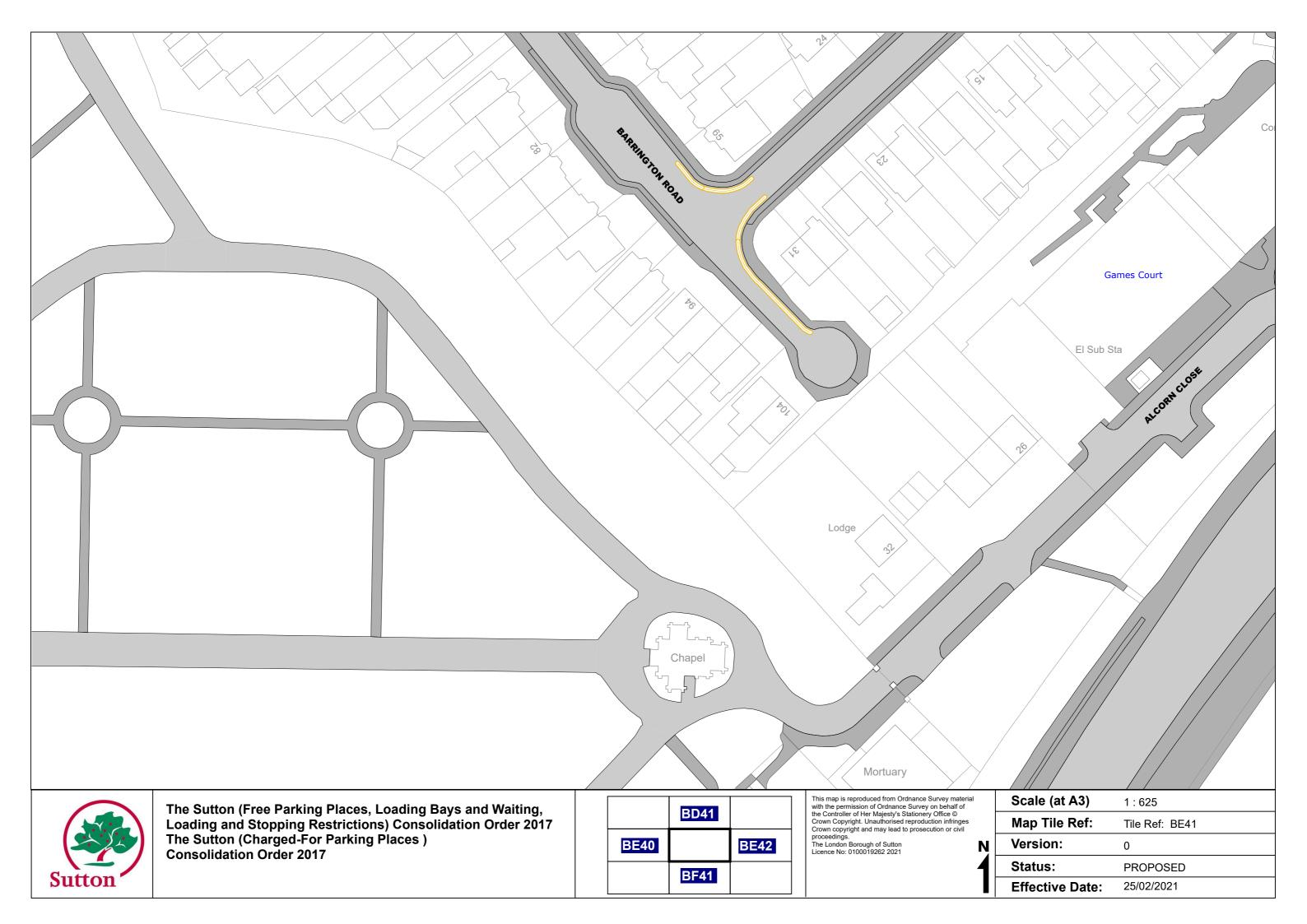


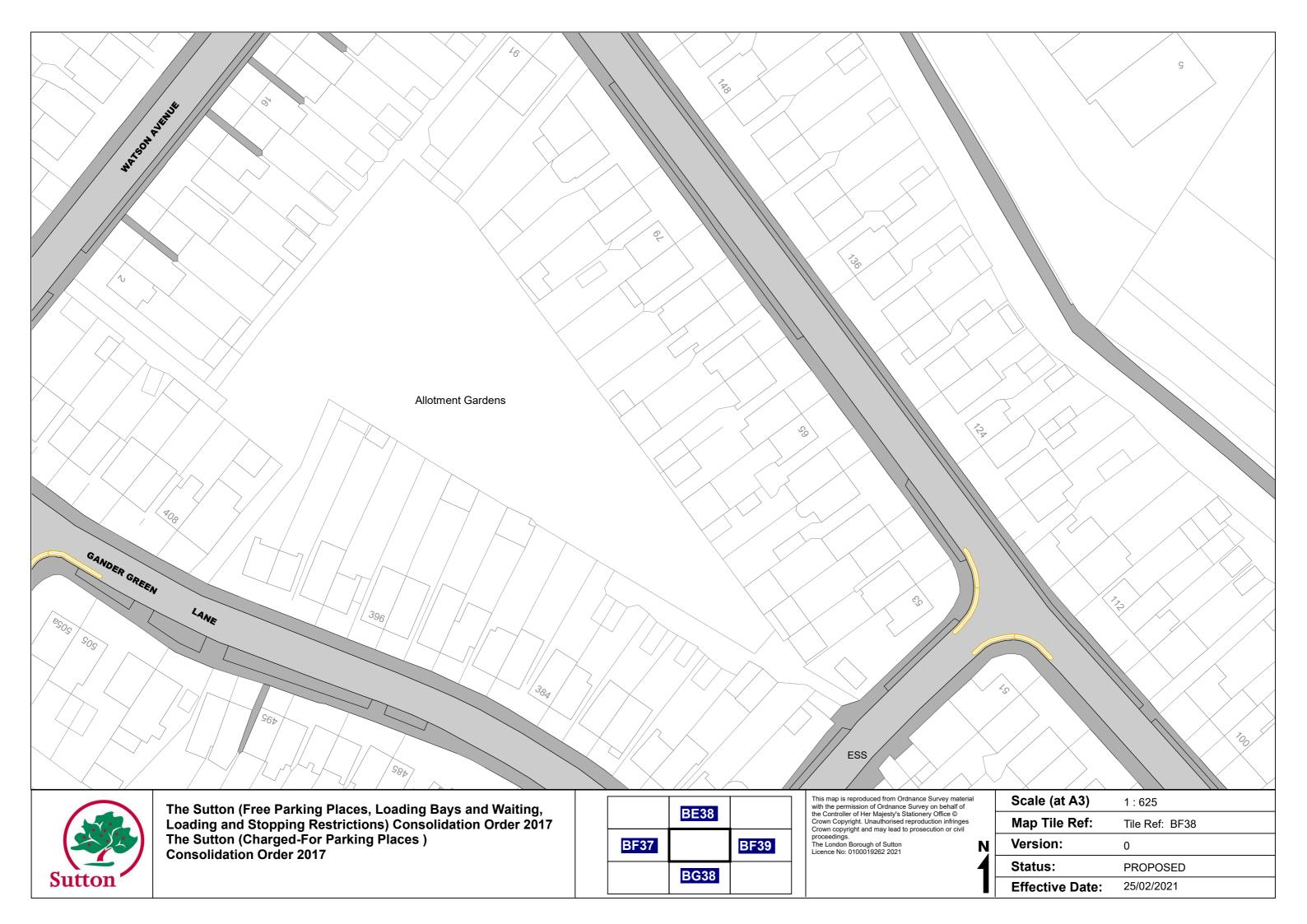


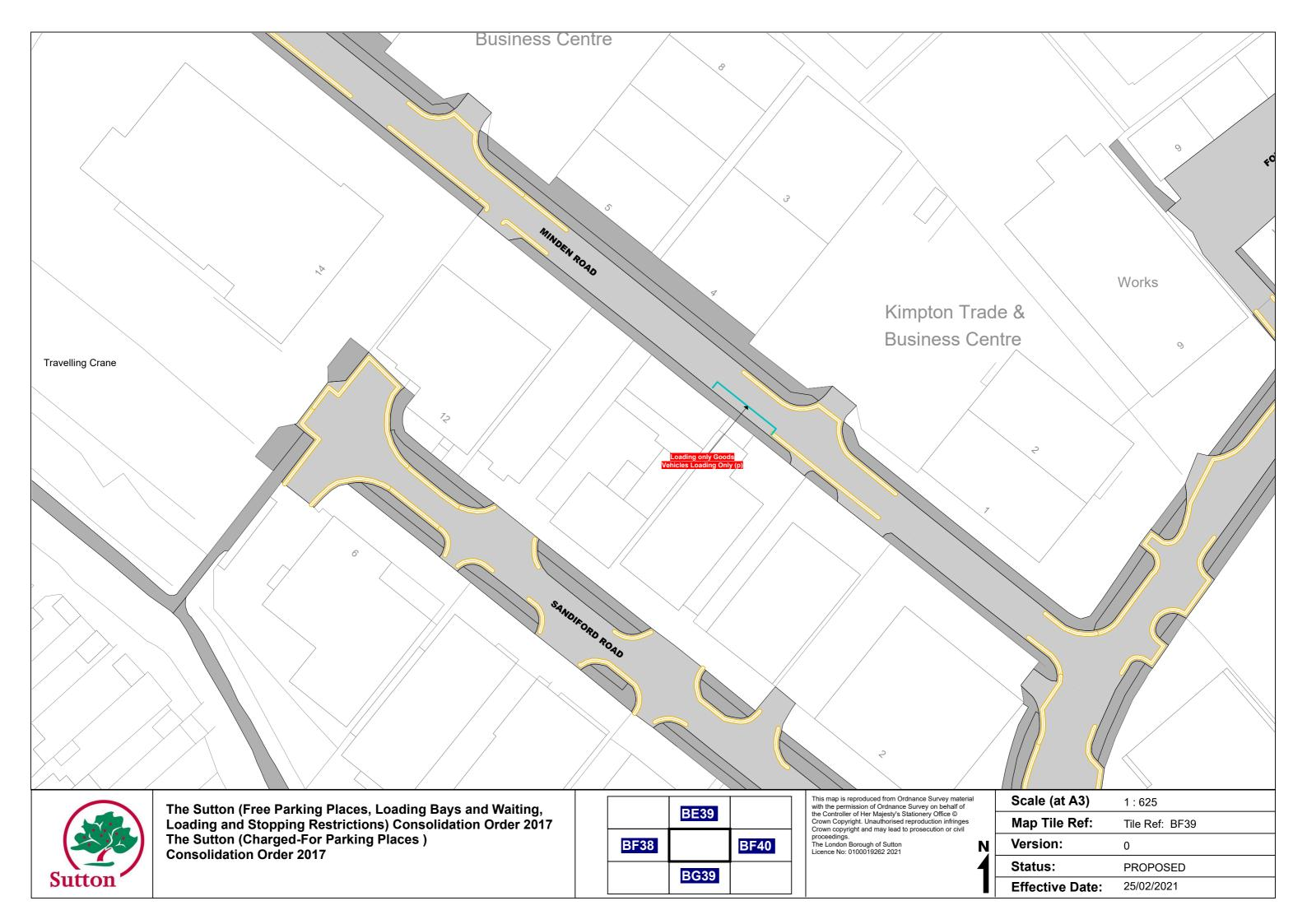


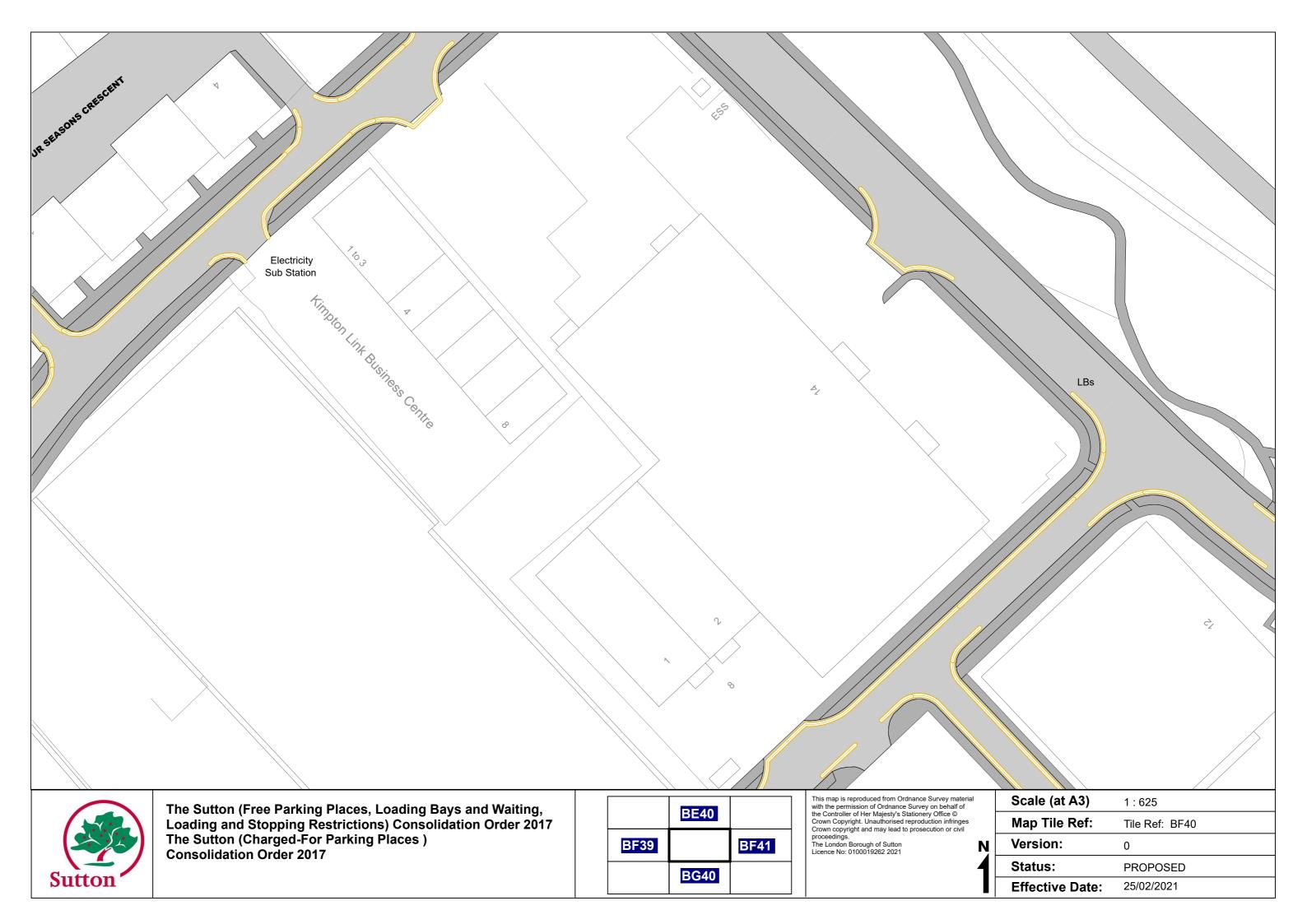


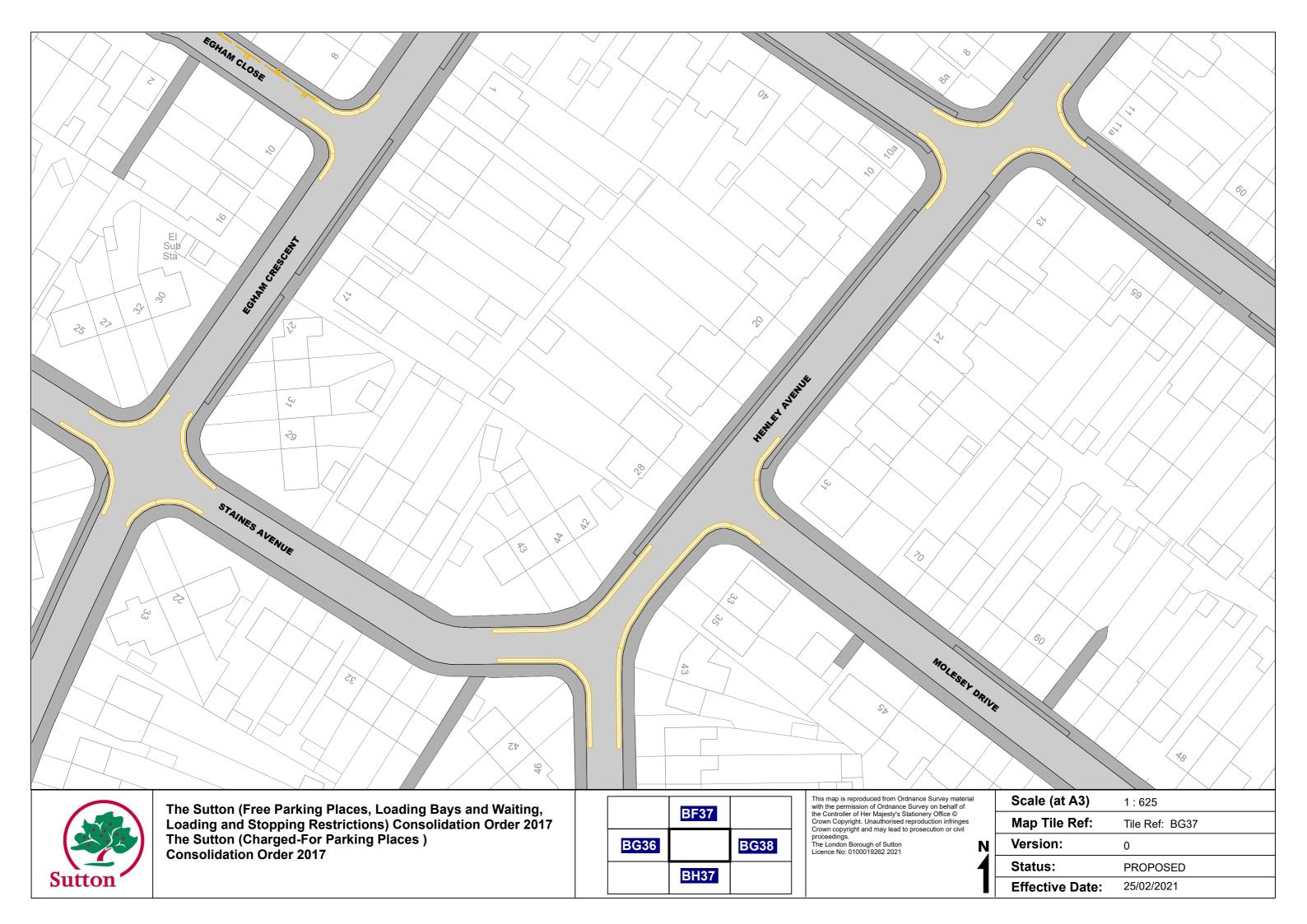


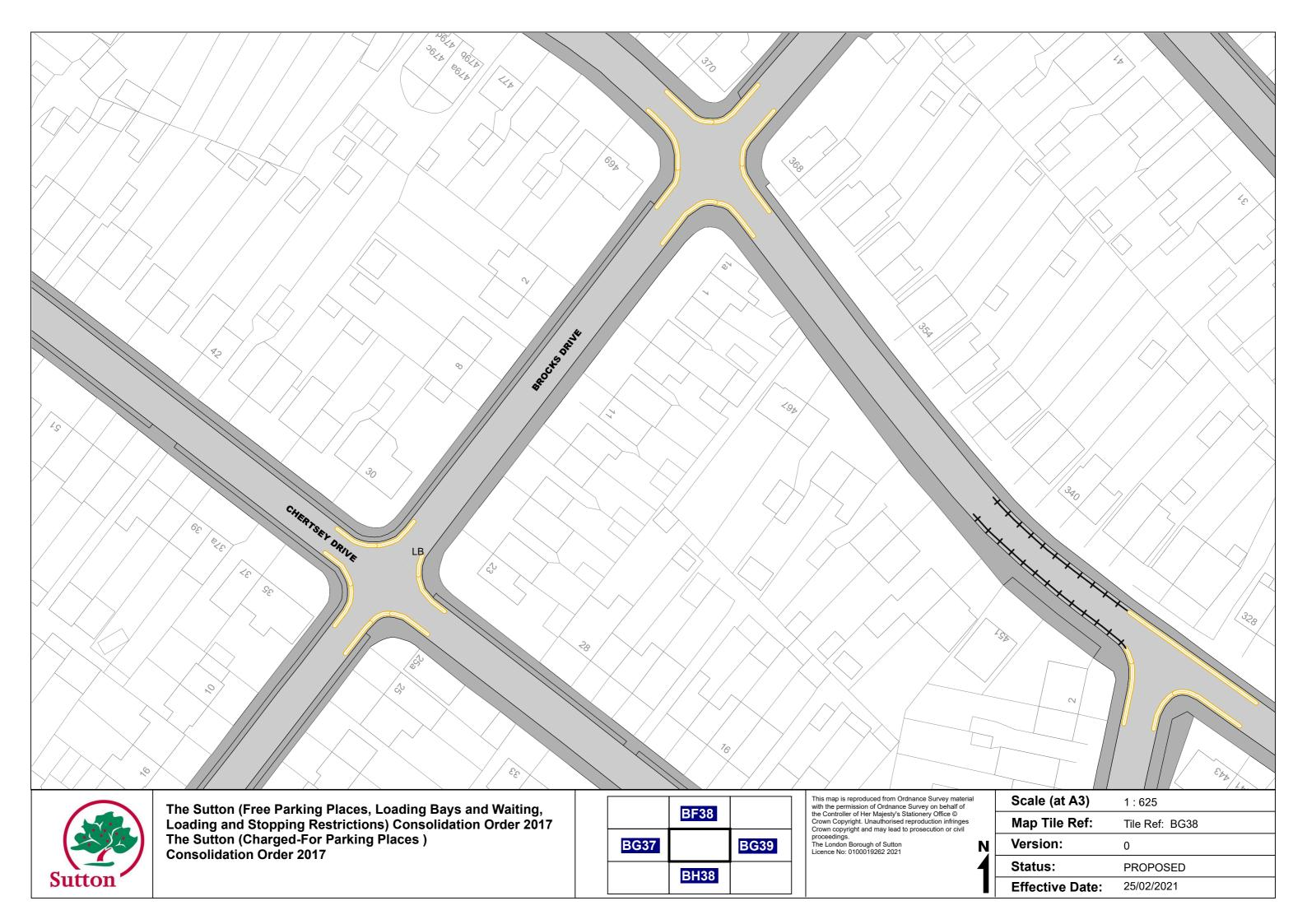


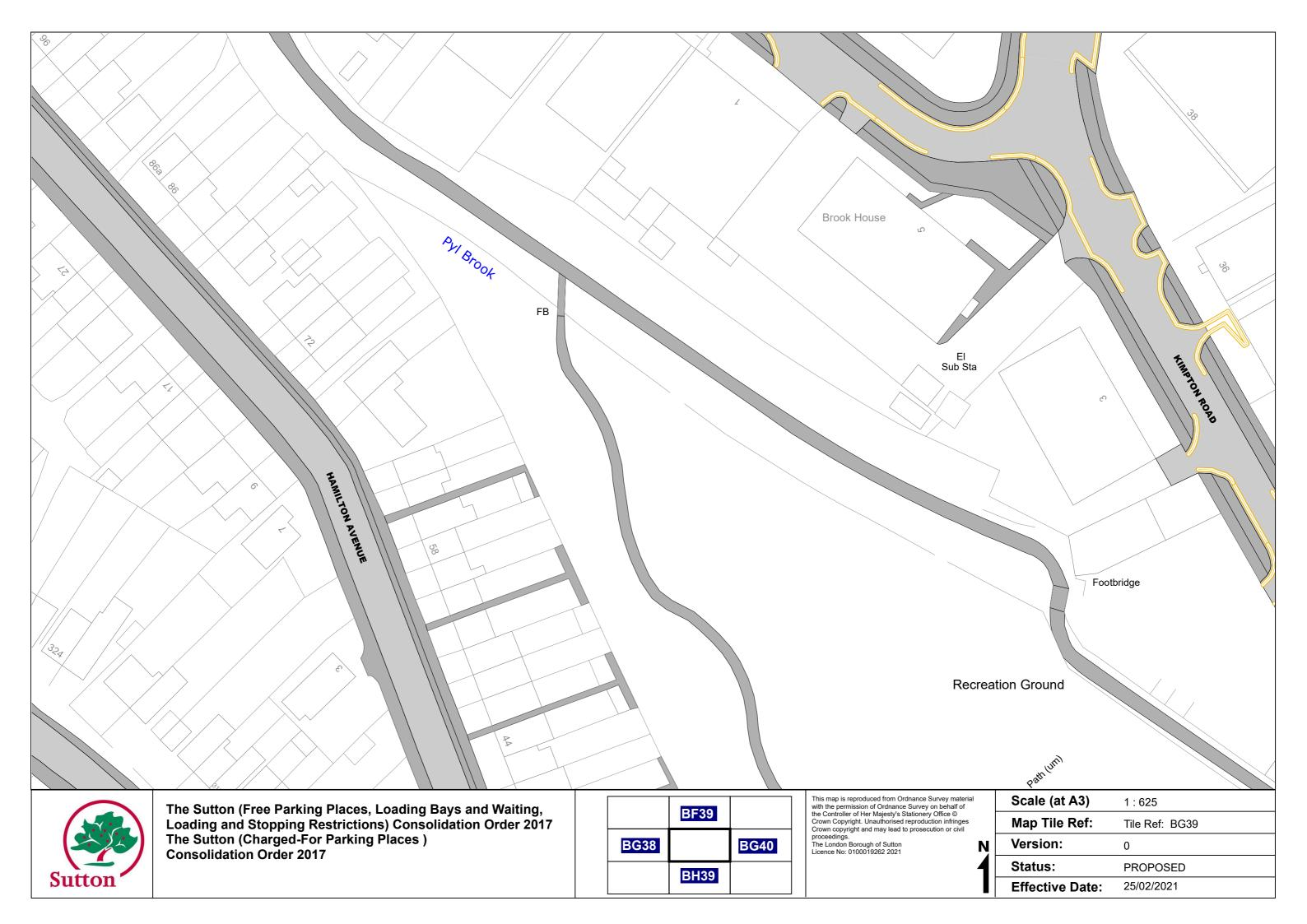


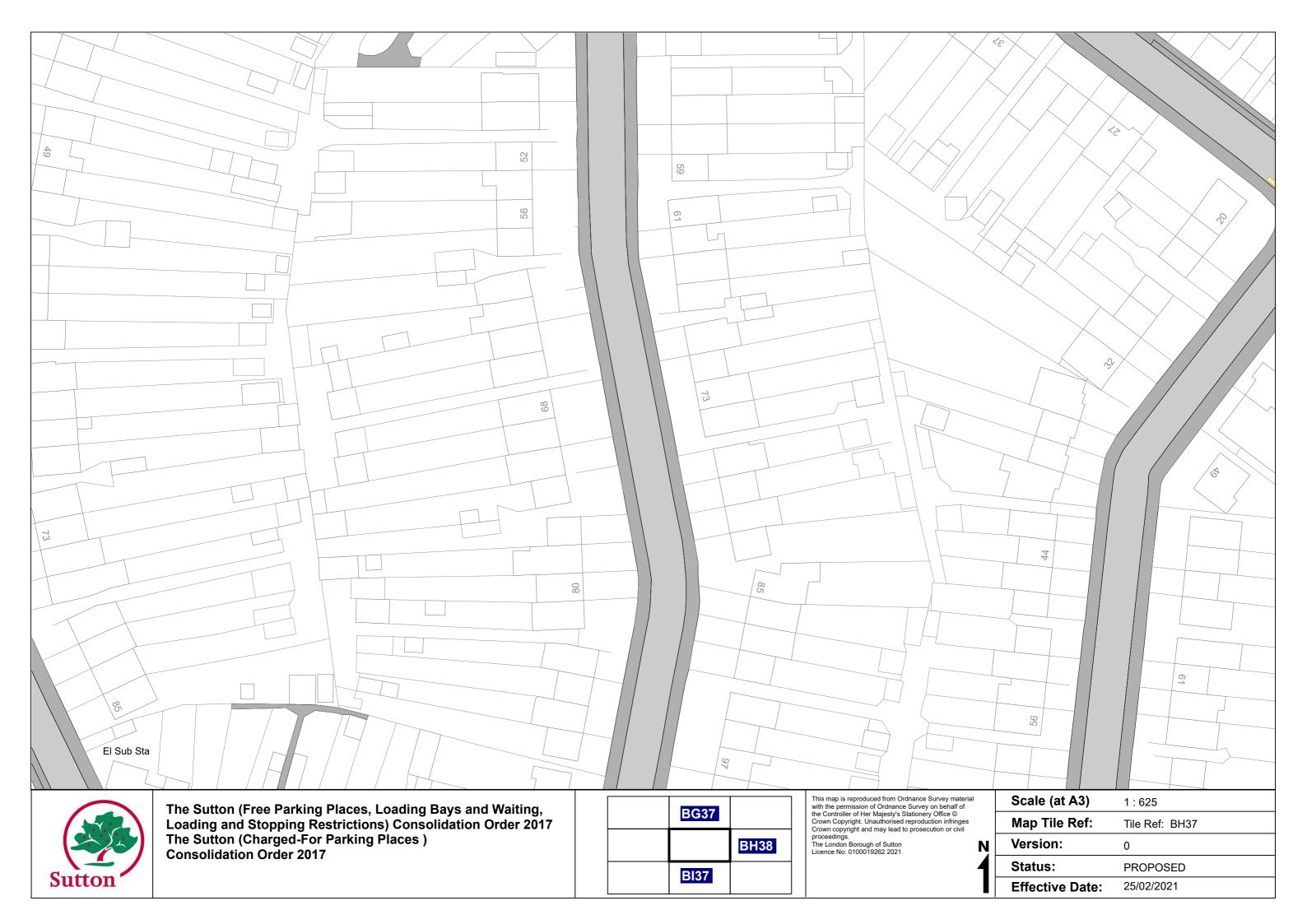


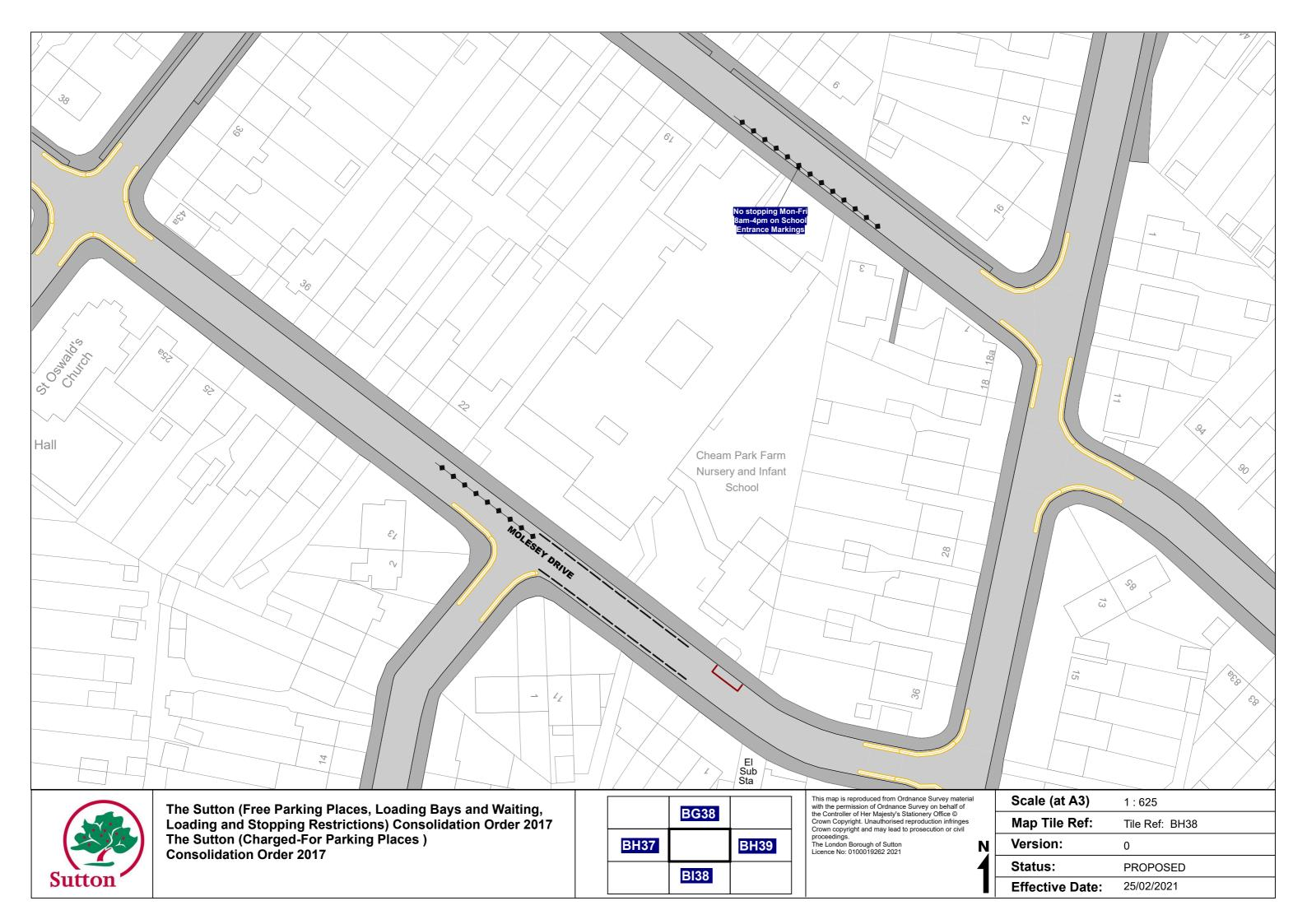


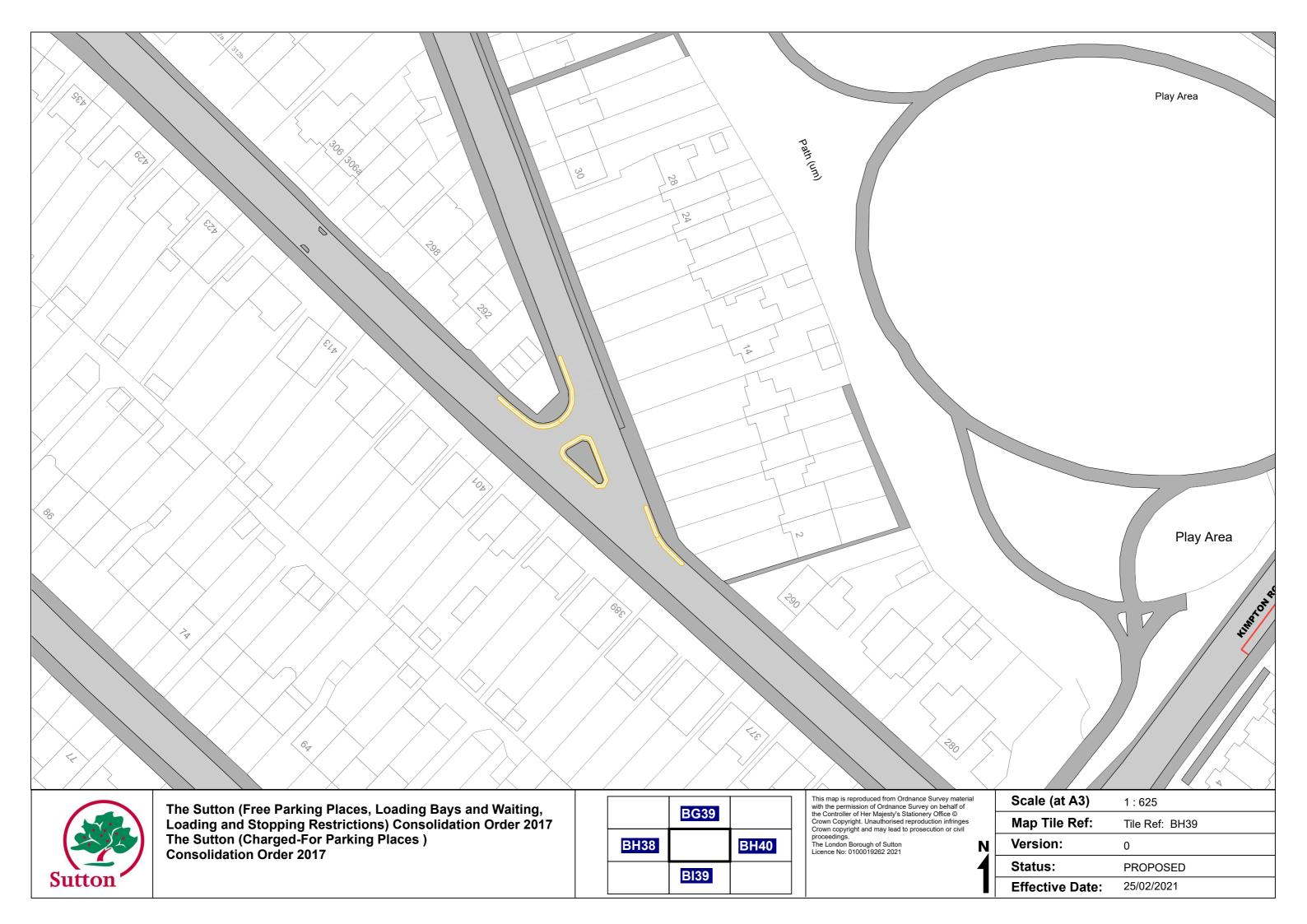


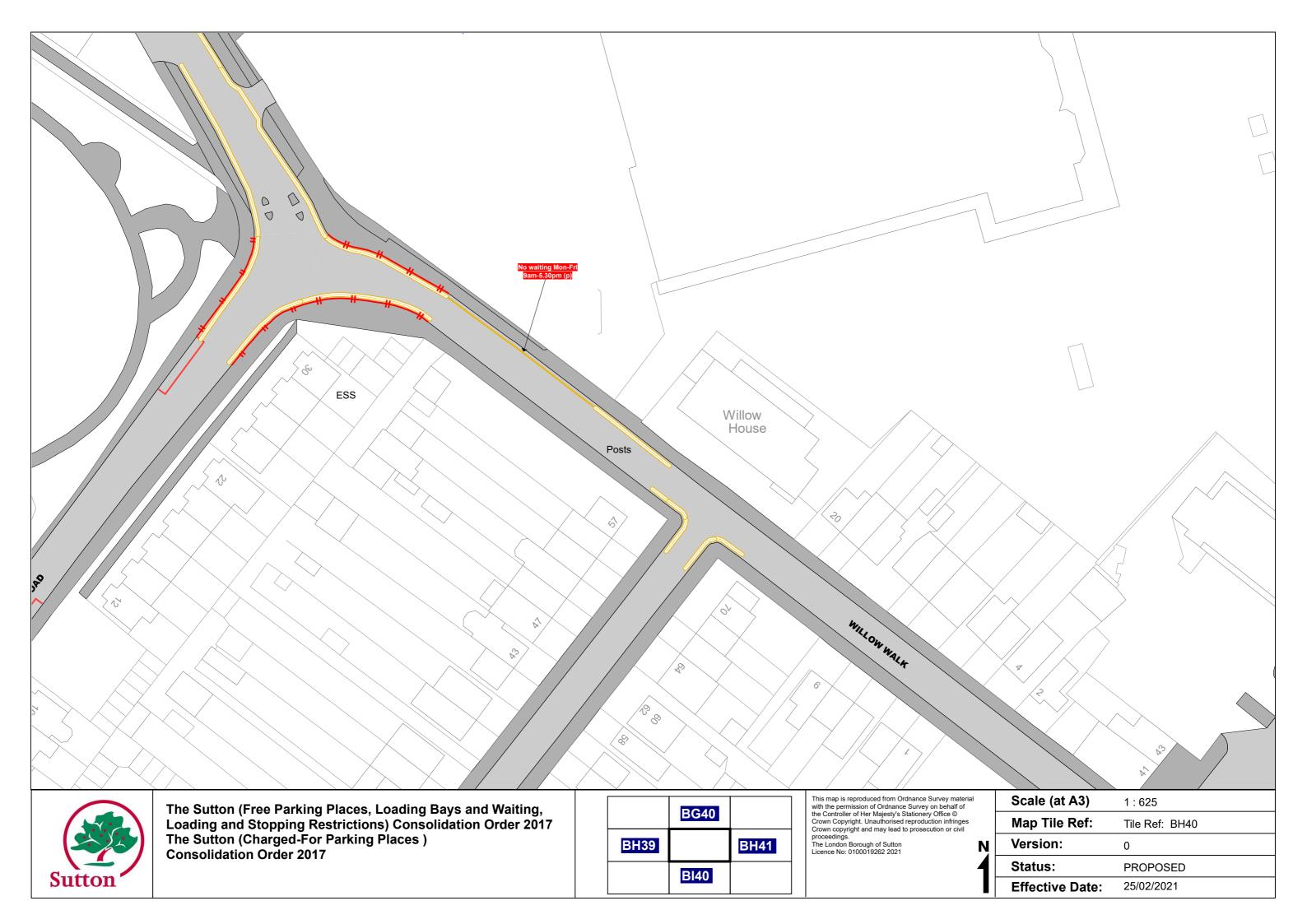


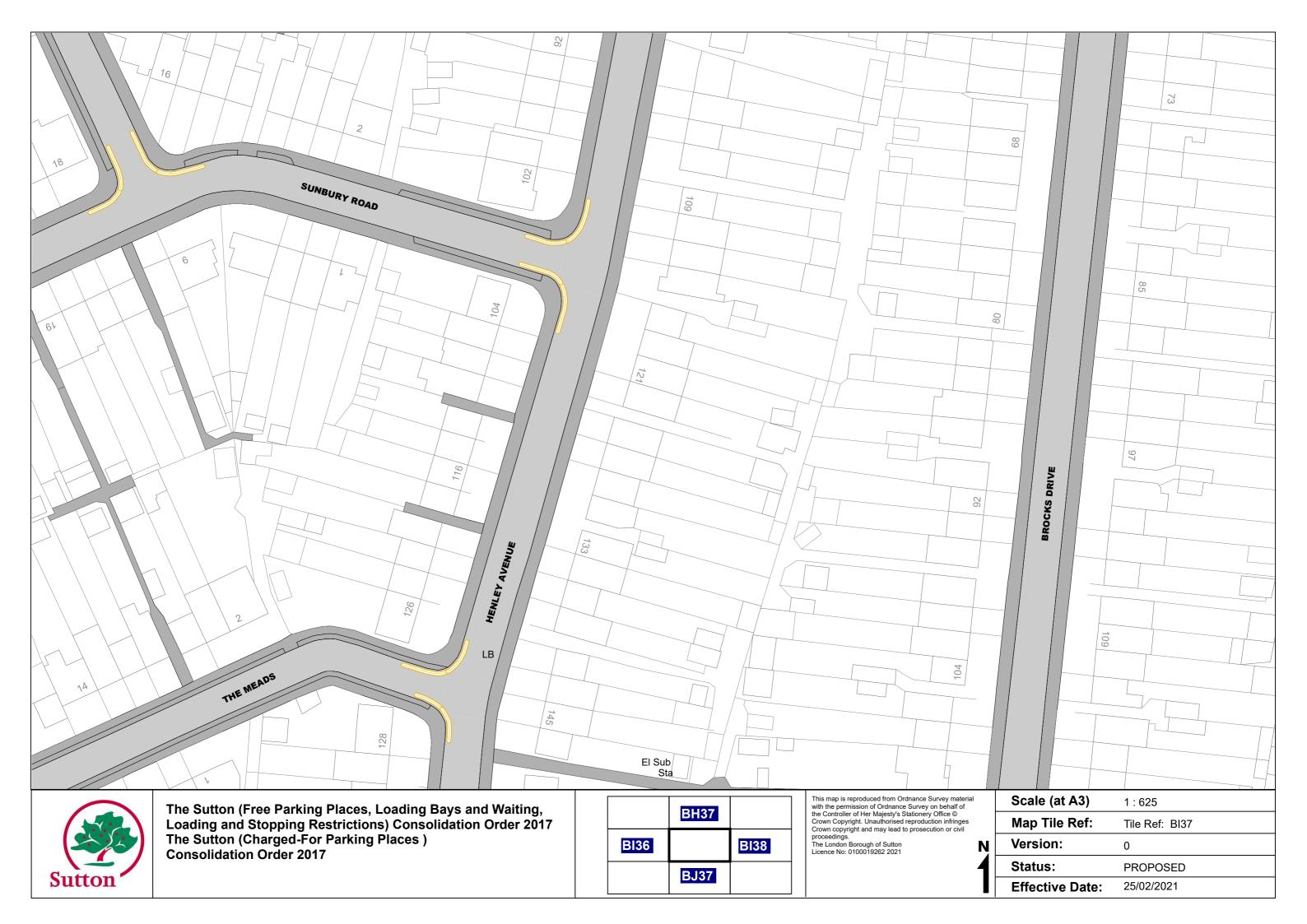


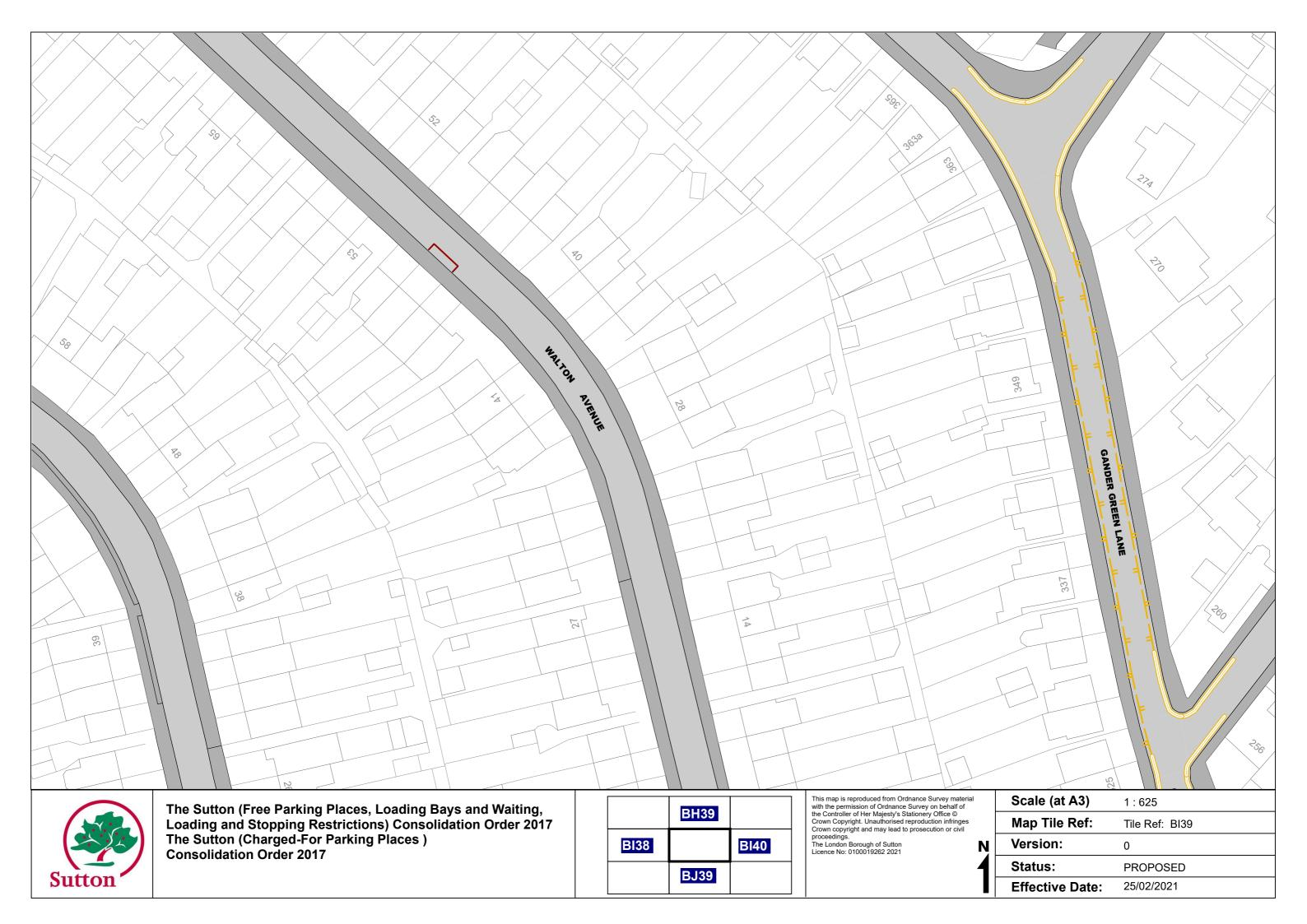


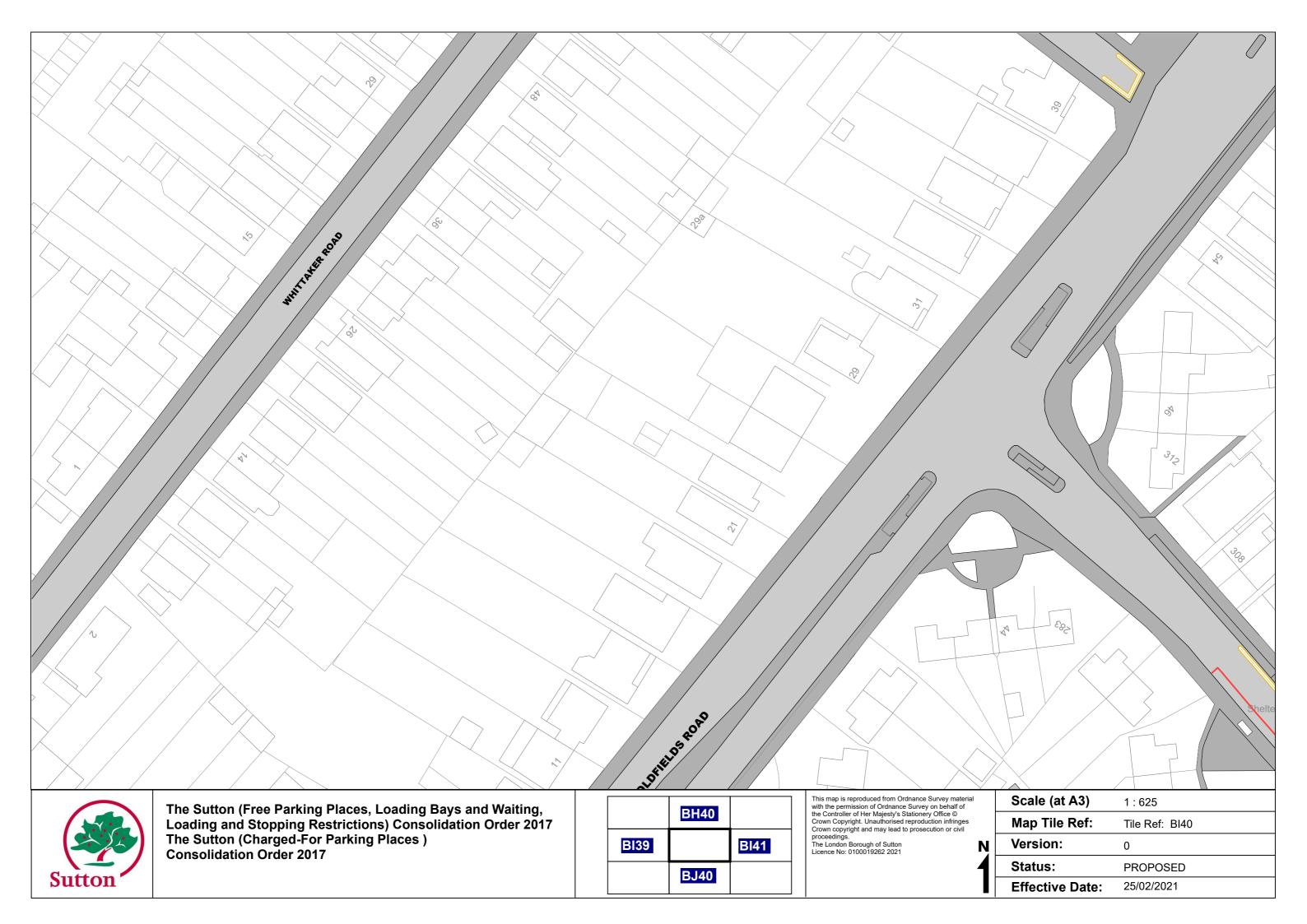


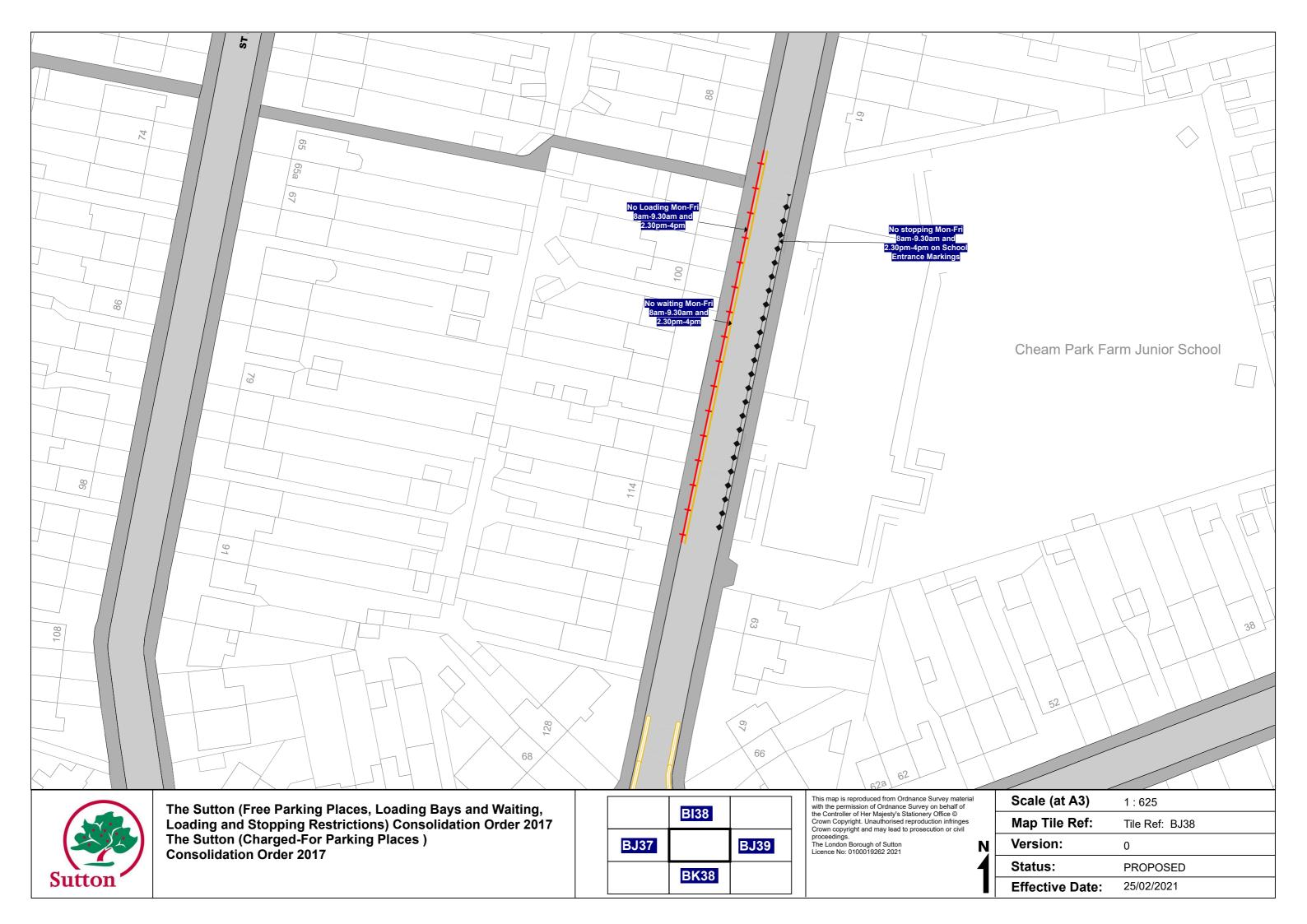


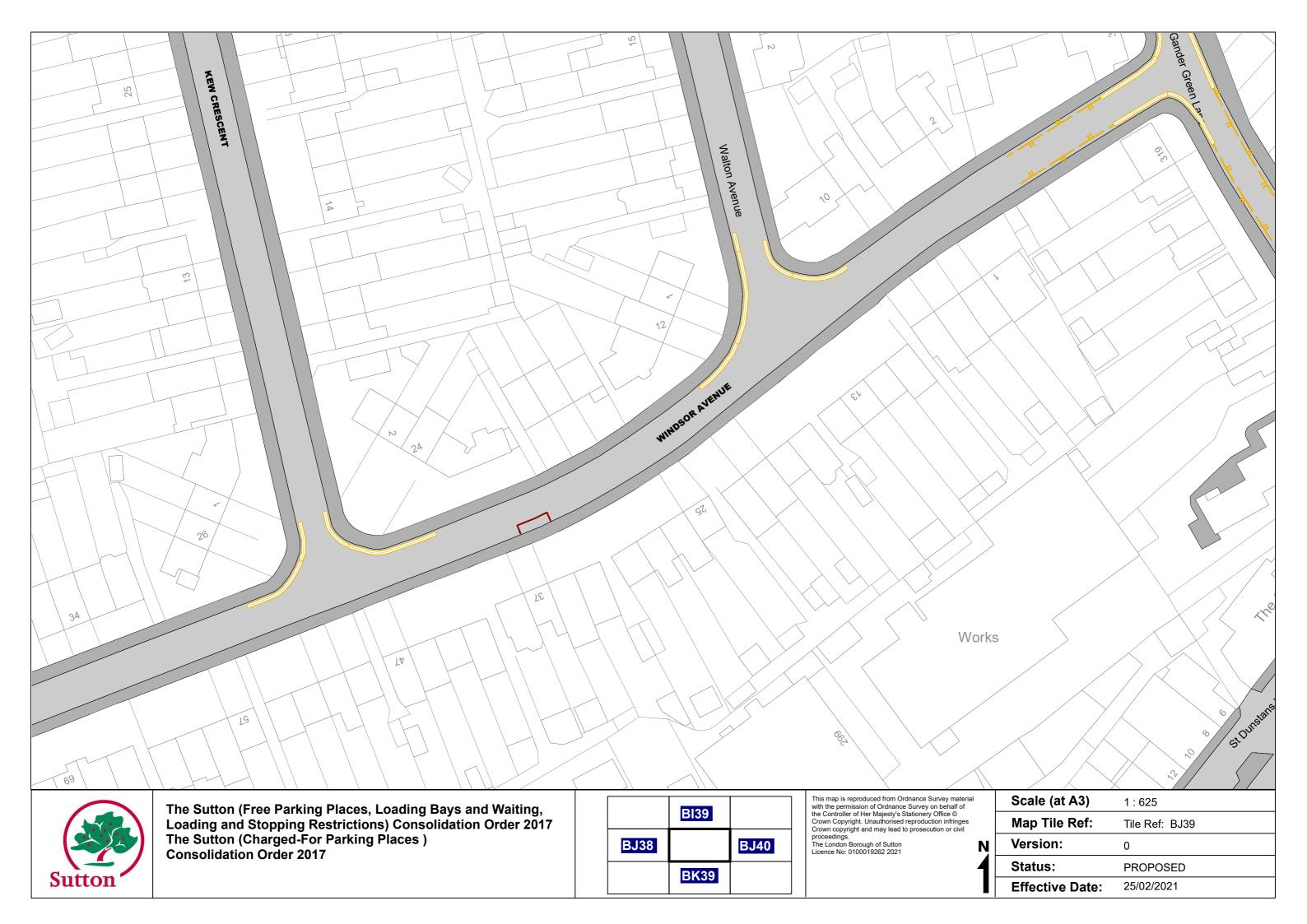


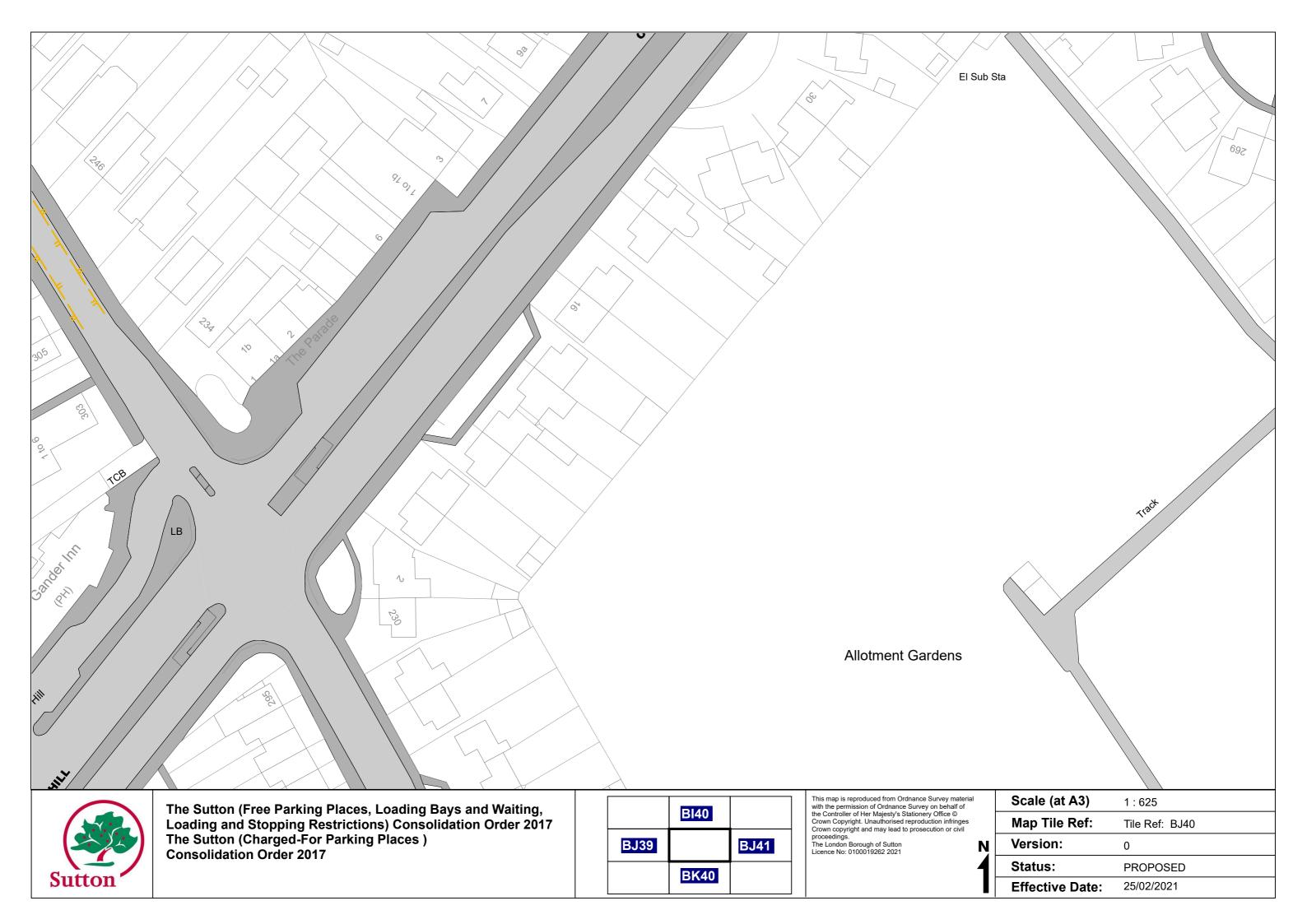


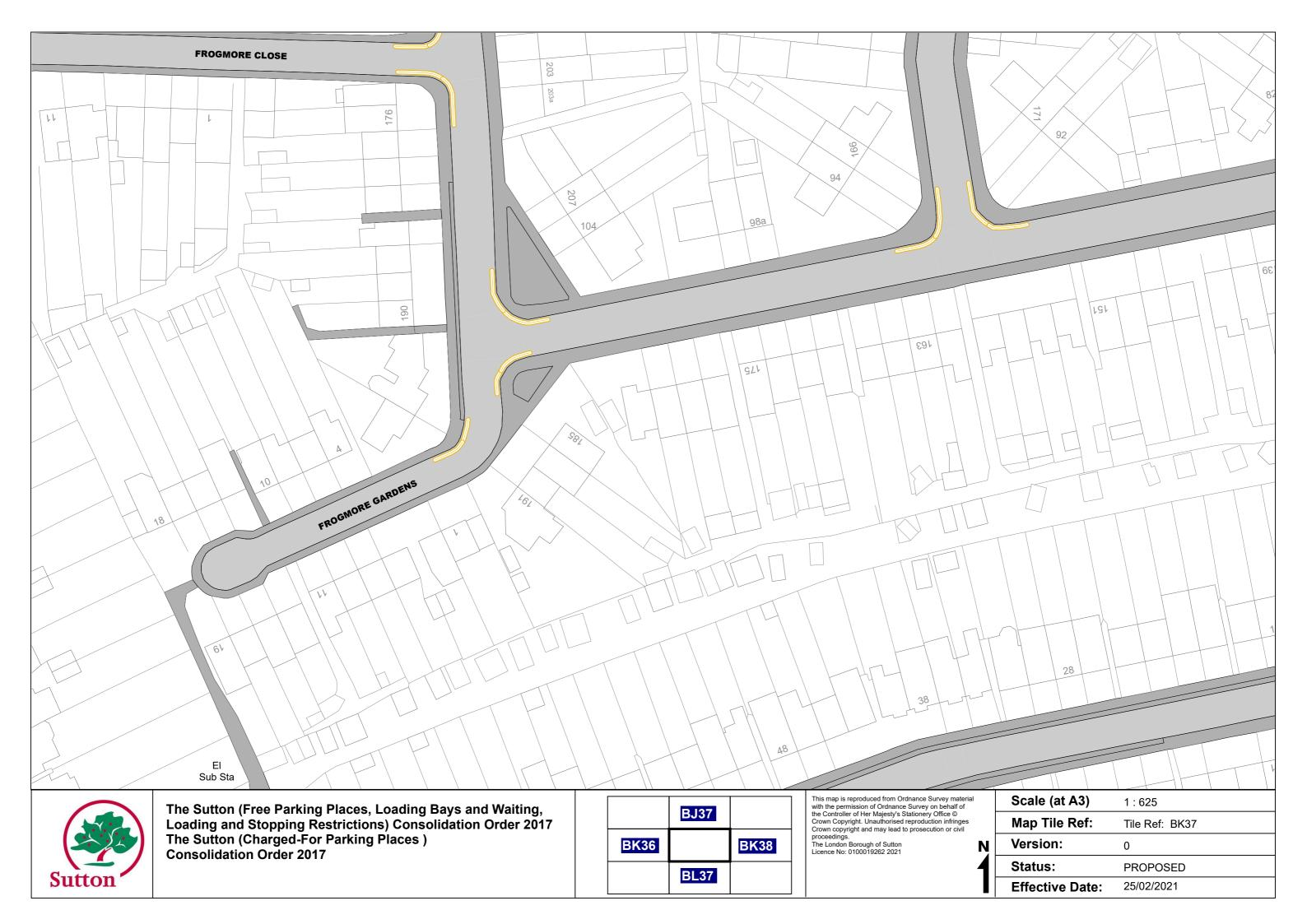


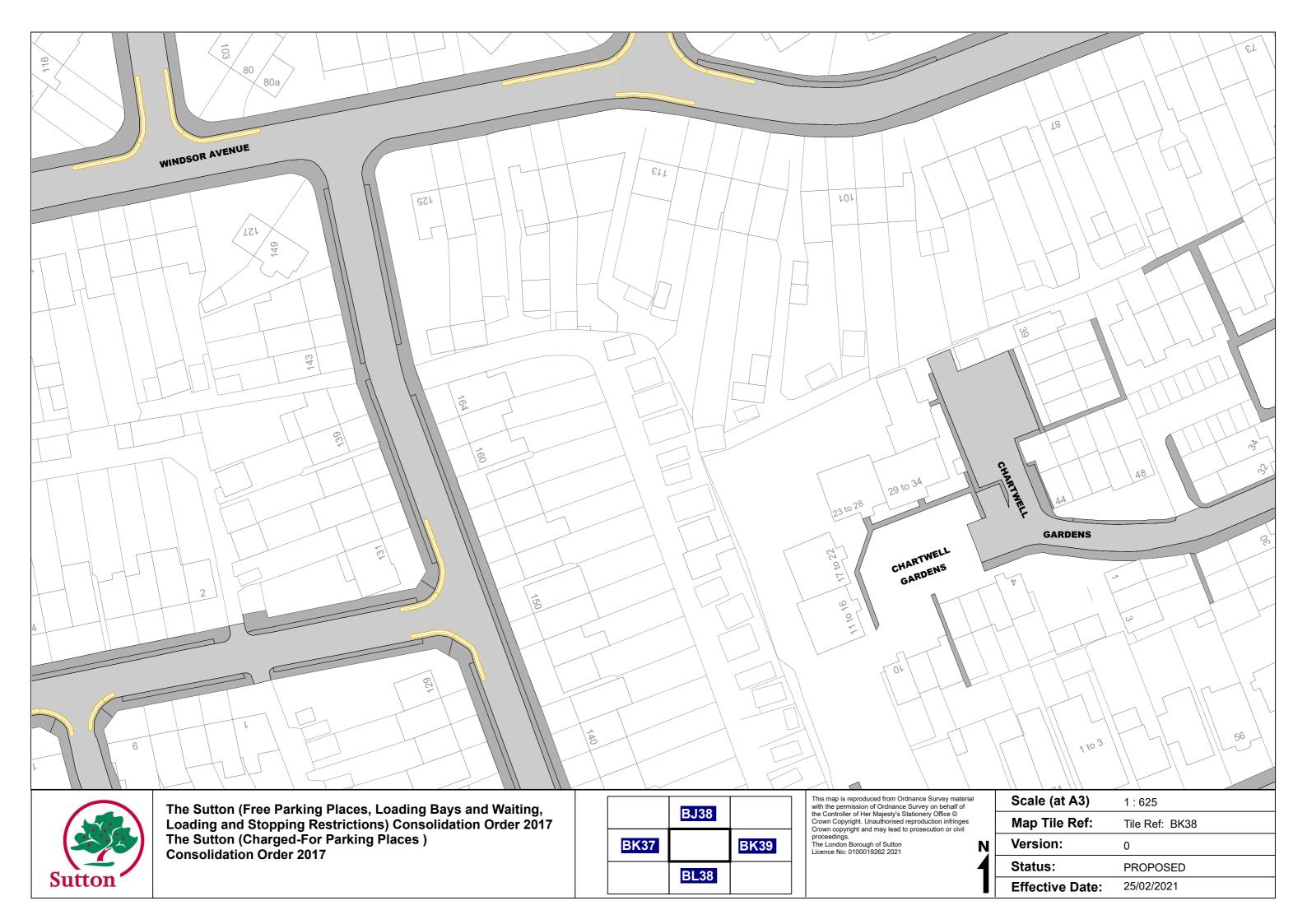












Order Items	Ambulance Bay		Permit Holders Only Zone Mon-Sat 8am-6:30pm Zone A		Motorcycle Parking Only
	Bus Parking Place		Permit Holders Only Mon-Fri 10am-6pm Zone BH		Taxi Rank
	Disabled Badge Holders Only		Permit Holders Only Mon-Sat 8am - 6:30pm Zone B		Car Club Bay Only
	Limited Waiting Bays		Permit Holders Only Mon-Sat 8am - 6:30pm Zone G		Electric Vehicle Recharging Point
	No Waiting		Permit Holders Only Mon-Sat 8am - 6:30pm Zone R		
	No Waiting Mon-Fri 11am - 12pm		Permit Holders Only 8am - 6:30pm Zone WP1		
++++++	No Waiting Mon-Fri 9am - 10am		Shared Use		
	No Waiting Mon-Sat 8:30am - 6:30pm		Permit Holders or Pay & Display 8am-6:30pm Zone WP1	Inventory Items	
	No Waiting Mon-Sat 8am - 6:30pm		Permit Holders or Pay & Display Mon-Fri 8am-9am and 4pm-6:30pm and Sat 8am-6:30pm Zone B and Pay & Display Mon-Fri 9am-4pm		Bus Stop or Stand
	No Waiting 8am - 6:30pm Throughout the Week	*********	Permit Holders or Pay & Display Mon-Fri 8am-9am and 4pm-6:30pm and Sat 8am-6:30pm Zone G and Pay & Display Mon-Fri 9am-4pm		Free Parking Bay
	No Waiting At Any Time	ннннннн	Permit Holders or Pay & Display Mon-Sat 8am-6:30pm Zone G	*******	No Stopping on School Entrance Markings
	Loading Places		Pedestrian Zone		Crossing
	No Loading		Permit Parking Areas		Zebra Crossing Certain restrictions have been individually
-11 11 11	No Loading At Any Time		Restricted Zone		labelled on map schedules
	ORDER TITLES:				



The London Borough of Sutton (Charged-for Parking Places) Order 2017

The London Borough of Sutton (Free Parking Places, Loading Places and Waiting, Loading and Stopping Restrictions) Order 2017

Updated version comes into effect on ** Month 202*

Road Name	Map Tile		
Ardleigh Gardens	BA41		
Ash Road	BB39		
Barrington Road	BD41, BE41		
Brocks Drive	BF38, BG38, BH37, BH38		
Burleigh Road	BD39		
Caversham Avenue	BG37		
Elm Road West	AX40, AY40		
Forest Road	AZ42, BA42, BA41, BB41		
Four Seasons Crescent	BF39, BF40		
Frogmore Gardens	BK37		
Gander Green Lane	BH39, BI39, BJ39, BJ40		
Gillian Park Road	BB39		
Glenthorne Close	BB42, BC42		
Glenthorne Gardens	BB42, BC42		
Hamilton Avenue	BD37, BE37, B338, BF38, BH39		
Henley Avenue	BG37, BI37, BK37		
Kimpton Road	BF40, BF39, BG39, BI39		
Kingston Avenue	BJ38		
Minden Road	BF39		
Molesey Drive	BH37, BH38		
Morden Way	AZ41, AZ42, BA41, BB41		
Morley Road	BC39, BD39, BD40		
Oakdene Mews	BB36		
Poplar Road	BB39, BC39		
Ridge Road	BB39, BC39		
Romany Gardens	AZ41, BA41		
Sandiford Road	BF39		
Selwood Road	BB39, BB40		
Sutton Common Road	AZ39, BA40, BA41, BB41, BD41, BD42		
Thompson Close	BD41		
Tonfield Road	BA40, BB39		
Walton Avenue	BJ39		
Warner Avenue	BE37, BE38		
Watson Avenue	BE38		
Westbourne Avenue	BE37		
Willow Walk	BH40, BI40		
Windsor Avenue	BF30, BG30		
Woodstock Avenue	AY39, AY40		
Woodstock Rise	AZ39		