LONDON BOROUGH OF SUTTON

(Reference SuttMap 1098 Wallington South Ward)

The Sutton (Charged-For Parking Places) (Amendment No. **) Order 202*

The Sutton (Free Parking Places, Loading Places and Waiting, Loading and Stopping Restrictions) (Amendment No. **) Order 202*

DOCUMENTS FOR INSPECTION

- 1. A copy of the Public Notice of Proposal to appear in Sutton Guardian and the London Gazette Thursday 25 February 2021.
- 2. The Council's statement of reasons for proposing the Orders
- 3. The Draft Orders including map tiles
- 4. Park Map Legend
- 5. Road Name and Map Tile List



LONDON BOROUGH OF SUTTON

THE LONDON BOROUGH OF SUTTON (CHARGED-FOR PARKING PLACES) (AMENDMENT NO. *) ORDER 202*

THE LONDON BOROUGH OF SUTTON (FREE PARKING PLACES, LOADING PLACES AND WAITING, LOADING AND STOPPING RESTRICTIONS) (AMENDMENT NO. *) ORDER 202*

REF - (SuttMap 1098 Wallington South Ward)

- 1. NOTICE IS HEREBY GIVEN that the Council of the London Borough of Sutton proposes to make the above-mentioned Orders under the Road Traffic Regulation Act 1984 as amended.
- 2. The general effect of the Orders will be to introduce or amend in certain locations the following parking and waiting changes:-
 - (a) no waiting at any time (double yellow lines) restrictions.
 - at each junction between
 - Hawthorne Avenue and Boundary Road
 - Heathdene Road and Boundary Road
 - Brambledown Road and Boundary Road all junctions
 - Mount Park and Briar Lane
 - Briar Banks and Briar Lane
 - o Briar Lane and its northern junction with Boundary Road
 - Hall Road and Park Hill Road
 - Marchmont Road and Blenheim Gardens
 - Hillside Gardens and Marchmont Road
 - Southview Gardens and Hillside Gardens
 - Onslow Gardens and Avenue Road all junctions
 - Onslow Gardens and Marchmont Road all junctions
 - Sandy Hill Road and Onslow Gardens
 - Elystan Close and Hall Road and Freshwood Way
 - Clyde Road and Ross Road
 - Carew Road and Clvde Road
 - Demesne Road and Stafford Road
 - Lavender Vale and Stafford Road
 - Bandon Rise and Stafford Road
 - Francis Road and Stafford Road
 - Charlotte Road and Stafford Road
 - Milton Road and Stafford Road
 - Clyde Road and Stafford Road
 - o Elgin Road and Stafford Road
 - Cowper Gardens and Milton Road
 - Milton Road and Wordsworth Road
 - Lavender Vale and Wordsworth Road
 - Shotfield and Stanley Park Road
 - Stanley Park Road and Boundary Road
 - on
 - northern side of Ross Road
 - o access to No 73 (1-17)
 - o access to Bramley Court
 - o across access to No 1-62
 - o across the access to No 55

- across the access to York Court
- across the access to Jefton Court
- o southern side of Ross Road
 - access to the garages adjacent to Russell Court
 - across the access to Rossendon Court
- west side of Demesne Road across the access to Millbank
- north side of Stafford Road
- from the entrance to the superstore and the entrance to and including the entrance to Crosspoint House
- o across the entrances to Nos. 3 and 34
- o south side of Stafford Road between Onslow Gardens and Blenheim Gardens
- o west side of Elgin Road between Stafford Road and opposite No 4a
- o Hillside Gardens outside Nos. 44 and 53b
- Hilton Road outside No 37
- o Hilton Road at the western end
- inner kerb of Cowper Gardens outside No 37 and 61
- west side of Bandon Rise across access to the side of No 2
- Ross Parade outside No 8 and 9
- Ross Parade across entrance to Napier Court and the Timber Yard
- south side of Rosswood Gardens outside No 1
- west side of Woodcote Road outside No 21-28
- Clarendon Road from Ardley Court, round the turning area to the entrance to the car park to the rear of Connell House
- o Clarendon Road outside Foundation House
- both sides of Woodcote Road from Jasmine Court to the entrance to the Car Park north of Wendon Court
- o both sides of Woodcote Road between Shirley Road and Cranley Gardens
- Woodcote Road north of Cranley Gardens
- o entrance adjacent to No. 10 Shirley Road
- o inner kerb of **Shirley Road** outside No 2.
- o inner kerb of Marchmont Road outside No 36
- Woodcote Avenue outside No 2a
- o west side of Shotfield
- o Hinton Road outside No. 37 and in the western end
- west of St Michael's Road across the access to Naim Court
- north side of Carew Road
 - across access to rear of Robin and Teal Courts
 - across the access to Kestrel Court
 - o across the access to the west of No 29
 - o across the access to No 33
- o west side of Clyde Road across the entrance to No 35-73
- o south side of **Carew Road** across each access to estate parking areas
- east side of Demesne Road across the access to the side of No 2
- west side of Demesne Road across the access to parking for Hilliard Court
- o north side of **Shirley Road** across access adjacent to No 10
- o north side of Brambledown Road
 - across access to rear of No 43 Park Hill Road
 - across the access to Derwent Walk
 - o across the eastern access to Bramble Lodge
 - o south side of Brambledown Road across accesses to garage parking areas
- (b) no waiting (single yellow line) restrictions operating Monday to Friday between 10am to Noon in **Beddington Gardens** outside Runnymead Court, Dolphin Court, Kings Court and Cheyne Court

- (c) no loading/unloading at any time at the junction of Blenheim Gardens and Stafford Road
- (d) loading bay operating Monday to Saturday between 8am and 6.30pm 1 hour max stay no return within 2 hours on the east side of **Blenheim Gardens** along No. 29 Stafford Road
- (e) no waiting (single yellow line) restrictions operating Monday to Friday between 8am and 6.30pm in Stanley Park Road between Dalmeny Road & Boundary Road and outside Nos.10, 16 and 18
- (f) Free Parking on the north side footway of **Hinton Road** outside Nos.1-31 and adjacent to No.17 Charlotte Road and Nos. 19 and 20 Francis Road -
- (g) amend the map-based tiles to the schedule attached to The Sutton (Charged for Parking Places) Order 2017 and to The Sutton (Free Parking Places, Loading Places and Waiting, Loading and Stopping Restrictions) Order 2017 to match conditions as they exist on site.
- Copies of the proposed Orders, of the Council's Statement of Reasons for proposing to make the Orders and plans showing the locations and the effects of the proposals may be inspected at the Council's Civic Offices, St Nicholas Way, Sutton, Surrey, SM1 1EA. Copies can also be obtained by calling 020 8770 5000.
- 4. If you would like to make comments on the proposals you can do so by filling in an on-line consultation response form which can be found on our web pages www.sutton.gov.uk/parkingstrategy under "Traffic Management Order" and Reference ""GA3 SuttMap 1098 Wards".

Alternatively please send them to The Parking Strategy Team, Highways and Transport, Kingston and Sutton Shared Environment Service, London Borough of Sutton, 24 Denmark Road, Carshalton, Surrey, SM5 2JG by 18 March 2021 please quote the following reference "SuttMap 1098 Wallington South Ward".

Mervyn Bartlett

Group Manager - Highways and Transport

Dated: 25 February 2021

Note: Persons responding to the proposed Orders should be aware that the Council may be legally obliged to disclose the information provided to third parties.



GA3 Statutory Consultation - Statement of Reasons

In accordance with the Sutton Borough Council's Parking Strategy 2016 and following a number of public consultations seeking views from the public the following proposals are being advertised for the statutory formal Traffic Management Order consultations.

New Permit Parking Areas (PPA) and Controlled Parking Zones (CPZ) in the following areas:

- WP1 CPZ (Longfellow Road area) operating Mon-Sun (all week), 8am-6.30pm
- WP2 PPA (Moreton Road area) operating Mon-Fri, 8am-6.30pm
- A CPZ extension (Lingfield Road) operating Mon-Sat, 8am-6.30pm

Loading restriction blips on existing double yellow line locations Various waiting restrictions
Limited time waiting bays
Footway parking bays
Loading bays
Disabled bays
Solo Motorcycle Only bays

The above PPA & CPZ proposals are to establish and maintain a fair system of parking prioritising local residents over non-residential / commuter parking during the times specified above. These schemes allow residents and their visitors to utilise these areas using the appropriate permits during the times of operation. Within the WP1 CPZ proposals pay & display bays have also been provided at certain locations to help facilitate the local attractors in the area.

At any time Waiting restrictions are proposed at all main junctions throughout the Geographical Area under consultation. Additional "at any time" waiting restrictions and time specific restrictions are proposed in locations where obstruction, congestion and access issues are apparent.

Limited time waiting bays are introduced near local shops to provide a fair system of parking prioritising local residents and non-residential / commuter parking during specific times.

Footway parking bays have been proposed in specific locations to help aid access.

Loading bays are proposed to facilitate local shops or industrial businesses providing a specific location to load / unload their goods.

Disabled parking bays have been proposed in locations such as Churches and local attractors to better facilitate blue badge holders.

A Solo Motorcycle bay has been proposed near a motorcycle training centre to better facilitate this business.

Properties eligible for vehicle permits and visitor permits are those specified in the schedule of eligibility indicated in the respective Traffic Management Order and the latest permit charges as displayed on the Council's website.



TRAFFIC MANAGEMENT ORDER

202* No. **

The Sutton (Charged-For Parking Places) (Amendment No. **) Order 202*

Made: **th ***** 202*

Coming into force: **th ***** 202*

The Council of The London Borough of Sutton, having consulted with the Commissioner of the Metropolitan Police, in exercise of the powers conferred by the Road Traffic Regulation Act 1984 as amended, and all other powers so enabling hereby make the following Order;

Citation and commencement

1. This Order may be cited as The Sutton (Charged-For Parking Places)
(Amendment No.*) Order 202* and shall come into force on ** Month 202*.

Amendments

- 2. Without prejudice to the validity of anything done or to the liability incurred in respect of any act or omission before the coming into operation of this Order The Sutton (Charged-For-Parking Places) Order 2017 (the 2017 Order) shall have effect as though:-
 - a) the items represented on the map tiles in Schedule to this Order shall replace those map tiles as listed in the appropriate Schedule to the 2017 Order.

Substitution of map tiles

- 3. (1) Without prejudice to the validity of anything done or to any liability incurred in respect of any act or omission before the coming into operation of this Order, the Order of 2017 shall have effect as though:
 - (a) for the map tiles attached to that Order and specified in column 1 of the Schedule to this Order, there were substituted the map tiles attached to

- this Order and specified in relation thereto in column 2 of that Schedule; and
- (b) for the revision numbers specified in Schedule 2 to that Order of 2017 in relation to the map tiles referred to in sub-paragraph (a) above there were substituted the revision numbers given in column 2 of the Schedule to this Order in relation to the corresponding map tiles.
- (2) The substitution of any map tile referred to in Article 2(a) of this Order will have the effect of revoking any provision provided or designated by a previous version of that map tile and not incorporated into the latest version.

Dated this **th day of ****** 2021

Mervyn Bartlett Group Manager - Highways & Transport

SCHEDULE (see Article 2(a))

Map tile attached to the Order of 2017	Map tile attached to this Order
1	2
BQ57 Revision 3	BQ57 Revision *
BQ58 Revision 1	BQ58 Revision *
BQ59 Revision 3	BQ59 Revision *
BR56 Revision 1	BR56 Revision *
BR57 Revision 2	BR57 Revision *
BR58 Revision 1	BR58 Revision *
BR59 Revision 1	BR59 Revision *
BS55 Revision 0	BS55 Revision *
BS56 Revision 1	BS56 Revision *
BS57 Revision 1	BS57 Revision *
BS58 Revision 1	BS58 Revision *
BS59 Revision 0	BS59 Revision *
BT55 Revision 0	BT55 Revision *
BT56 Revision 1	BT56 Revision *
BT58 Revision 0	BT58 Revision *
BT59 Revision 1	BT59 Revision *
BU54 Revision 0	BU54 Revision *
BU55 Revision 1	BU55 Revision *

BU56 Revision 1	BU56 Revision *
BU57 Revision 1	BU57 Revision *
BU58 Revision 1	BU58 Revision *
BV54 Revision 0	BV54 Revision *
BV57 Revision 1	BV57 Revision *
BV58 Revision 0	BV58 Revision *
BW54 Revision 0	BW54 Revision *
BW56 Revision 0	BW56 Revision *
BX57 Revision 0	BX57 Revision *
BY56 Revision 0	BY56 Revision *
BY57 Revision 0	BY57 Revision *
BZ55 Revision 0	BZ55 Revision *
BZ57 Revision 0	BZ57 Revision *
CA54 Revision 0	CA54 Revision *
CA55 Revision 0	CA55 Revision *

EXPLANATORY NOTE

(This note is not part of the Order)

The purpose of this Order is to accommodate the provisions of **The Sutton (Free Parking Places, Loading Places and Waiting, Loading and Stopping Restrictions) (Amendment No.** **) **Order 20****, the general effect of which will be to introduce or amend in certain locations the following parking and waiting changes:-

- (a) no waiting at any time (double yellow lines) restrictions.
 - at each junction between
 - Hawthorne Avenue and Boundary Road
 - Heathdene Road and Boundary Road
 - Brambledown Road and Boundary Road all junctions
 - Mount Park and Briar Lane
 - Briar Banks and Briar Lane
 - Briar Lane and its northern junction with Boundary Road
 - Hall Road and Park Hill Road
 - Marchmont Road and Blenheim Gardens
 - Hillside Gardens and Marchmont Road
 - Southview Gardens and Hillside Gardens
 - Onslow Gardens and Avenue Road all junctions
 - Onslow Gardens and Marchmont Road all junctions
 - Sandy Hill Road and Onslow Gardens
 - Elystan Close and Hall Road and Freshwood Way
 - Clyde Road and Ross Road
 - Carew Road and Clyde Road
 - Demesne Road and Stafford Road
 - Lavender Vale and Stafford Road
 - Bandon Rise and Stafford Road
 - Francis Road and Stafford Road
 - Charlotte Road and Stafford Road
 - Milton Road and Stafford Road
 - o Clyde Road and Stafford Road
 - Elgin Road and Stafford Road
 - o Cowper Gardens and Milton Road
 - Milton Road and Wordsworth Road
 - o Lavender Vale and Wordsworth Road
 - Shotfield and Stanley Park Road
 - Stanley Park Road and Boundary Road
 - on
 - northern side of Ross Road
 - access to No 73 (1-17)
 - o access to Bramley Court
 - o across access to No 1-62
 - o across the access to No 55
 - across the access to York Court
 - o across the access to Jefton Court
 - o southern side of Ross Road
 - access to the garages adjacent to Russell Court
 - across the access to Rossendon Court
 - o west side of **Demesne Road** across the access to Millbank
 - o north side of Stafford Road
 - from the entrance to the superstore and the entrance to and including the entrance to Crosspoint House
 - across the entrances to Nos. 3 and 34

- south side of Stafford Road between Onslow Gardens and Blenheim Gardens
- o west side of Elgin Road between Stafford Road and opposite No 4a
- o Hillside Gardens outside Nos. 44 and 53b
- Hilton Road outside No 37
- o Hilton Road at the western end
- o inner kerb of Cowper Gardens outside No 37 and 61
- west side of Bandon Rise across access to the side of No 2
- o Ross Parade outside No 8 and 9
- o Ross Parade across entrance to Napier Court and the Timber Yard
- south side of Rosswood Gardens outside No 1
- o west side of Woodcote Road outside No 21-28
- Clarendon Road from Ardley Court, round the turning area to the entrance to the car park to the rear of Connell House
- Clarendon Road outside Foundation House
- both sides of Woodcote Road from Jasmine Court to the entrance to the Car Park north of Wendon Court
- o both sides of Woodcote Road between Shirley Road and Cranley Gardens
- Woodcote Road north of Cranley Gardens
- o entrance adjacent to No. 10 Shirley Road
- o inner kerb of **Shirley Road** outside No 2.
- o inner kerb of Marchmont Road outside No 36
- Woodcote Avenue outside No 2a
- o west side of Shotfield
- Hinton Road outside No. 37 and in the western end
- o west of St Michael's Road across the access to Naim Court
- o north side of Carew Road
 - across access to rear of Robin and Teal Courts
 - across the access to Kestrel Court
 - across the access to the west of No 29
 - o across the access to No 33
- o west side of Clyde Road across the entrance to No 35-73
- o south side of **Carew Road** across each access to estate parking areas
- east side of Demesne Road across the access to the side of No 2
- o west side of Demesne Road across the access to parking for Hilliard Court
- o north side of **Shirley Road** across access adjacent to No 10
- o north side of Brambledown Road
 - across access to rear of No 43 Park Hill Road
 - across the access to Derwent Walk
 - o across the eastern access to Bramble Lodge
 - south side of Brambledown Road across accesses to garage parking areas
- (b) no waiting (single yellow line) restrictions operating Monday to Friday between 10am to Noon in **Beddington Gardens** outside Runnymead Court, Dolphin Court, Kings Court and Cheyne Court
- (c) no loading/unloading at any time at the junction of **Blenheim Gardens** and **Stafford Road**
- (d) loading bay operating Monday to Saturday between 8am and 6.30pm 1 hour max stay no return within 2 hours on the east side of **Blenheim Gardens** along No. 29 Stafford Road

- (e) no waiting (single yellow line) restrictions operating Monday to Friday between 8am and 6.30pm in **Stanley Park Road** between Dalmeny Road & Boundary Road and outside Nos.10, 16 and 18
- (f) Free Parking on the north side footway of **Hinton Road** outside Nos.1-31 and adjacent to No.17 Charlotte Road and Nos. 19 and 20 Francis Road -
- (g) amend the map-based tiles to the schedule attached to The Sutton (Charged for Parking Places) Order 2017 and to The Sutton (Free Parking Places, Loading Places and Waiting, Loading and Stopping Restrictions) Order 2017 to match conditions as they exist on site.



TRAFFIC MANAGEMENT ORDER 202*

The Sutton (Free Parking Places, Loading Places and Waiting, Loading and Stopping Restrictions) (Amendment No. **) Order 202*

Made: **th ****** 202*

Coming into force: **th ****** 202*

The Council of The London Borough of Sutton, having consulted with the Commissioner of the Metropolitan Police, in exercise of the powers conferred by the Road Traffic Regulation Act 1984 as amended, and all other powers so enabling hereby make the following Order;

Citation and commencement

1. This Order may be cited as **The Sutton (Free Parking Places, Loading Places and Waiting, Loading and Stopping Restrictions) (Amendment No.*) Order 202*** and shall come into force on ** **Month 202***.

Amendments

- Without prejudice to the validity of anything done or to the liability incurred in respect of any act or omission before the coming into operation of this Order The Sutton (Free Parking Places, Loading Places and Waiting, Loading, and Stopping Restrictions) Order 2017 (the 2017 Order) shall have effect
 - a) the items represented on the map tiles in the Schedule to this Order shall replace those map tiles as listed in the appropriate Schedule to the 2017 Order.

Substitution of map tiles

3. (1) Without prejudice to the validity of anything done or to any liability incurred in respect of any act or omission before the coming into operation of this Order, the Order of 2017 shall have effect as though:

- (a) for the map tiles attached to that Order and specified in column 1 of the Schedule to this Order, there were substituted the map tiles attached to this Order and specified in relation thereto in column 2 of that Schedule; and
- (b) for the revision numbers specified in Schedule 2 to that Order of 2017 in relation to the map tiles referred to in sub-paragraph (a) above there were substituted the revision numbers given in column 2 of the Schedule to this Order in relation to the corresponding map tiles.
- (2) The substitution of any map tile referred to in Article 2(a) of this Order will have the effect of revoking any provision provided or designated by a previous version of that map tile and not incorporated into the latest version.

Dated this **th day of ****** 202*

Mervyn Bartlett Group Manager - Highways & Transport

SCHEDULE 1(see Article 2(a))

Map tile attached to the Order of 2017	Map tile attached to this Order
1	2
BQ57 Revision 3	BQ57 Revision *
BQ58 Revision 1	BQ58 Revision *
BQ59 Revision 3	BQ59 Revision *
BR56 Revision 1	BR56 Revision *
BR57 Revision 2	BR57 Revision *
BR58 Revision 1	BR58 Revision *
BR59 Revision 1	BR59 Revision *
BS55 Revision 0	BS55 Revision *
BS56 Revision 1	BS56 Revision *
BS57 Revision 1	BS57 Revision *
BS58 Revision 1	BS58 Revision *
BS59 Revision 0	BS59 Revision *
BT55 Revision 0	BT55 Revision *
BT56 Revision 1	BT56 Revision *
BT58 Revision 0	BT58 Revision *
BT59 Revision 1	BT59 Revision *
BU54 Revision 0	BU54 Revision *
BU55 Revision 1	BU55 Revision *
BU56 Revision 1	BU56 Revision *

BU57 Revision 1	BU57 Revision *
BU58 Revision 1	BU58 Revision *
BV54 Revision 0	BV54 Revision *
BV57 Revision 1	BV57 Revision *
BV58 Revision 0	BV58 Revision *
BW54 Revision 0	BW54 Revision *
BW56 Revision 0	BW56 Revision *
BX57 Revision 0	BX57 Revision *
BY56 Revision 0	BY56 Revision *
BY57 Revision 0	BY57 Revision *
BZ55 Revision 0	BZ55 Revision *
BZ57 Revision 0	BZ57 Revision *
CA54 Revision 0	CA54 Revision *
CA55 Revision 0	CA55 Revision *

EXPLANATORY NOTE

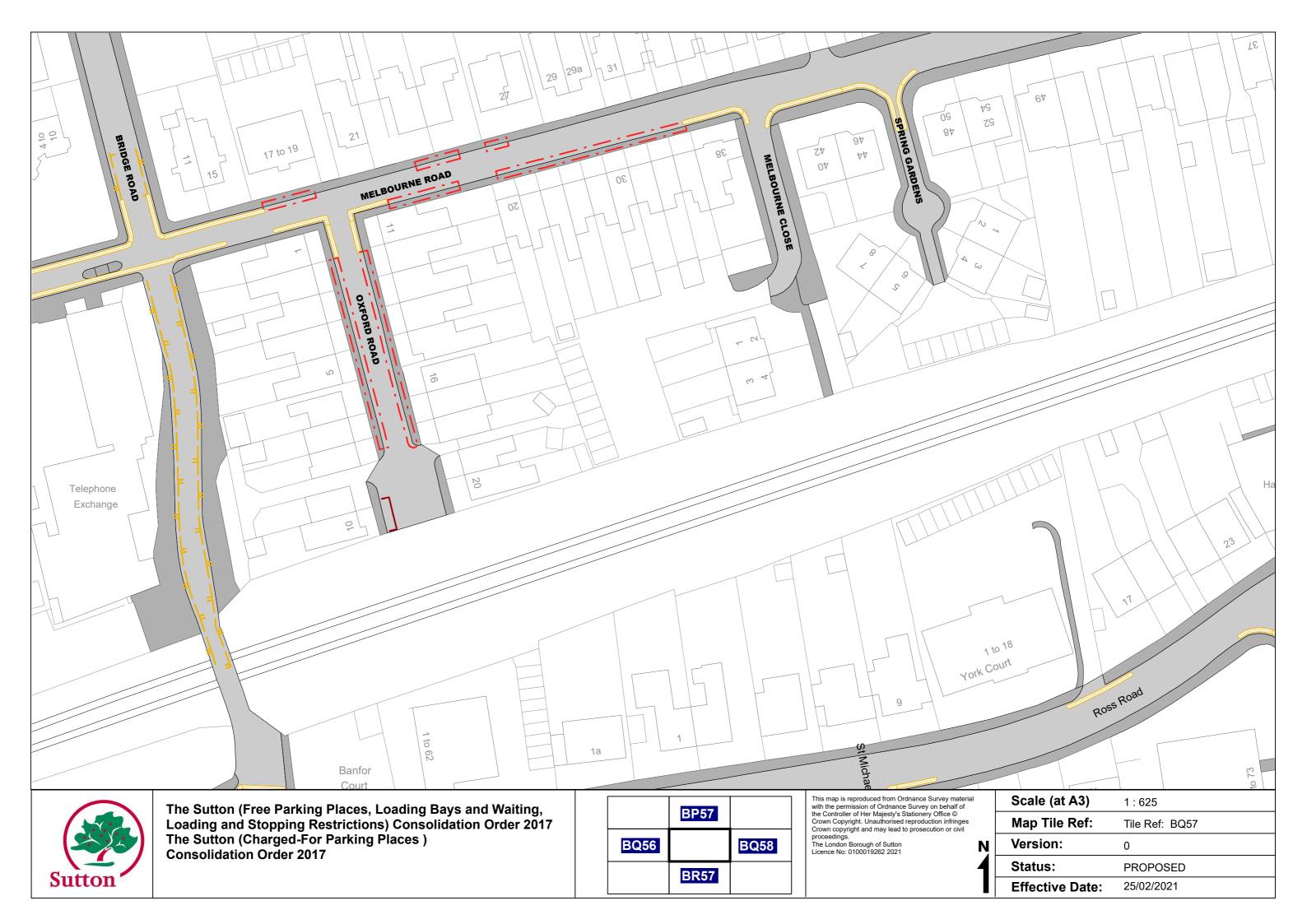
(This note is not part of the Order)

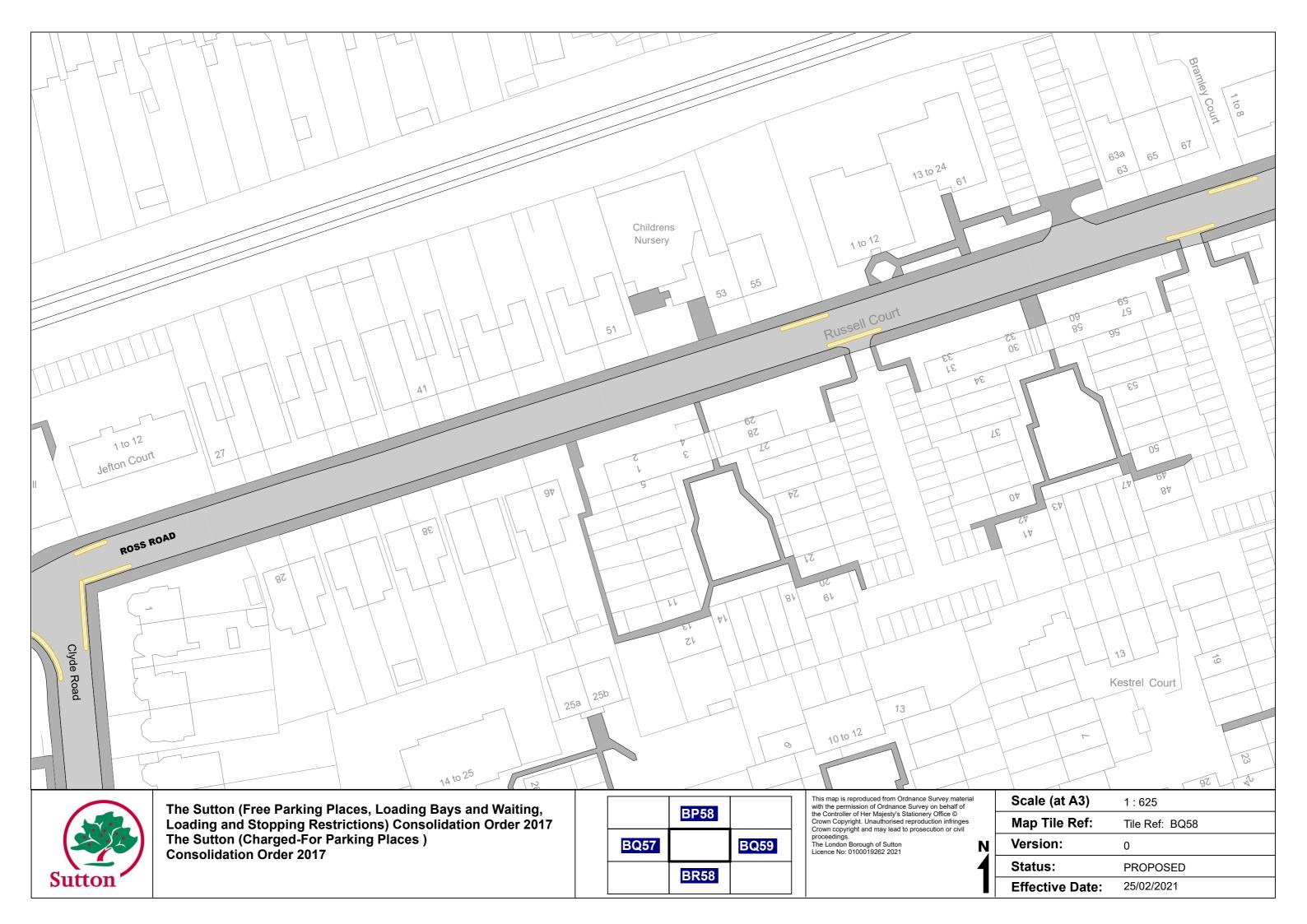
The purpose of this Order is to replace certain map tiles attached to **The Sutton (Free Parking Places, Loading Places and Waiting, Loading and Stopping Restrictions) Order 2017** the general effect of which will be to introduce or amend in certain locations the following parking and waiting changes:-

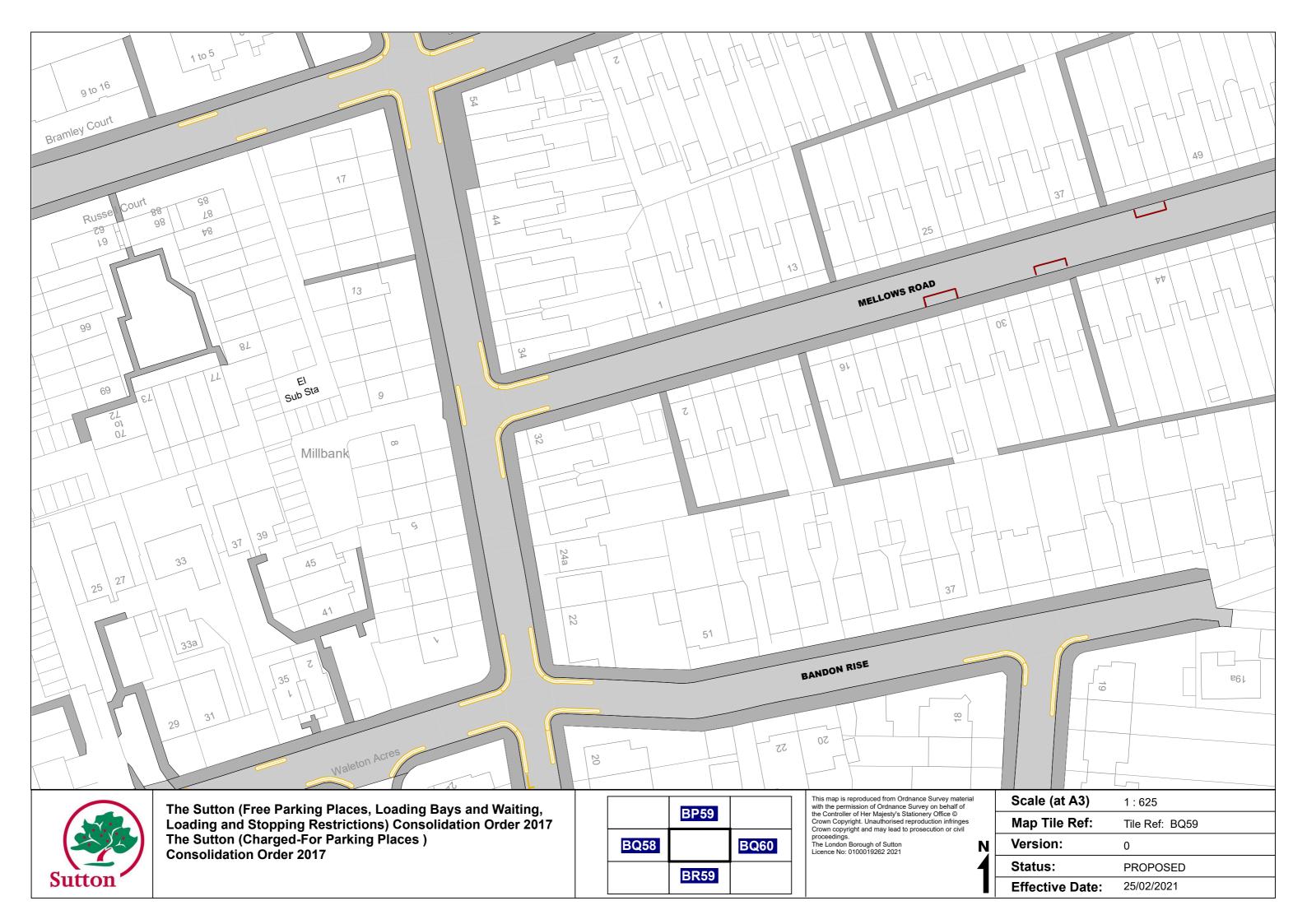
- (a) no waiting at any time (double yellow lines) restrictions.
 - at each junction between
 - Hawthorne Avenue and Boundary Road
 - Heathdene Road and Boundary Road
 - Brambledown Road and Boundary Road all junctions
 - Mount Park and Briar Lane
 - Briar Banks and Briar Lane
 - o Briar Lane and its northern junction with Boundary Road
 - Hall Road and Park Hill Road
 - Marchmont Road and Blenheim Gardens
 - Hillside Gardens and Marchmont Road
 - Southview Gardens and Hillside Gardens
 - Onslow Gardens and Avenue Road all junctions
 - Onslow Gardens and Marchmont Road all junctions
 - Sandy Hill Road and Onslow Gardens
 - Elystan Close and Hall Road and Freshwood Way
 - Clyde Road and Ross Road
 - o Carew Road and Clyde Road
 - Demesne Road and Stafford Road
 - Lavender Vale and Stafford Road
 - Bandon Rise and Stafford Road
 - o Francis Road and Stafford Road
 - Charlotte Road and Stafford Road
 - Milton Road and Stafford Road
 - Clyde Road and Stafford Road
 - Elgin Road and Stafford Road
 - Cowper Gardens and Milton Road
 - o Milton Road and Wordsworth Road
 - Lavender Vale and Wordsworth Road
 - Shotfield and Stanley Park Road
 - Stanley Park Road and Boundary Road
 - on
 - o northern side of Ross Road
 - o access to No 73 (1-17)
 - o access to Bramley Court
 - o across access to No 1-62
 - o across the access to No 55
 - across the access to York Court
 - across the access to Jefton Court
 - southern side of Ross Road
 - o access to the garages adjacent to Russell Court
 - o across the access to Rossendon Court
 - o west side of **Demesne Road** across the access to Millbank
 - o north side of Stafford Road
 - from the entrance to the superstore and the entrance to and including the entrance to Crosspoint House

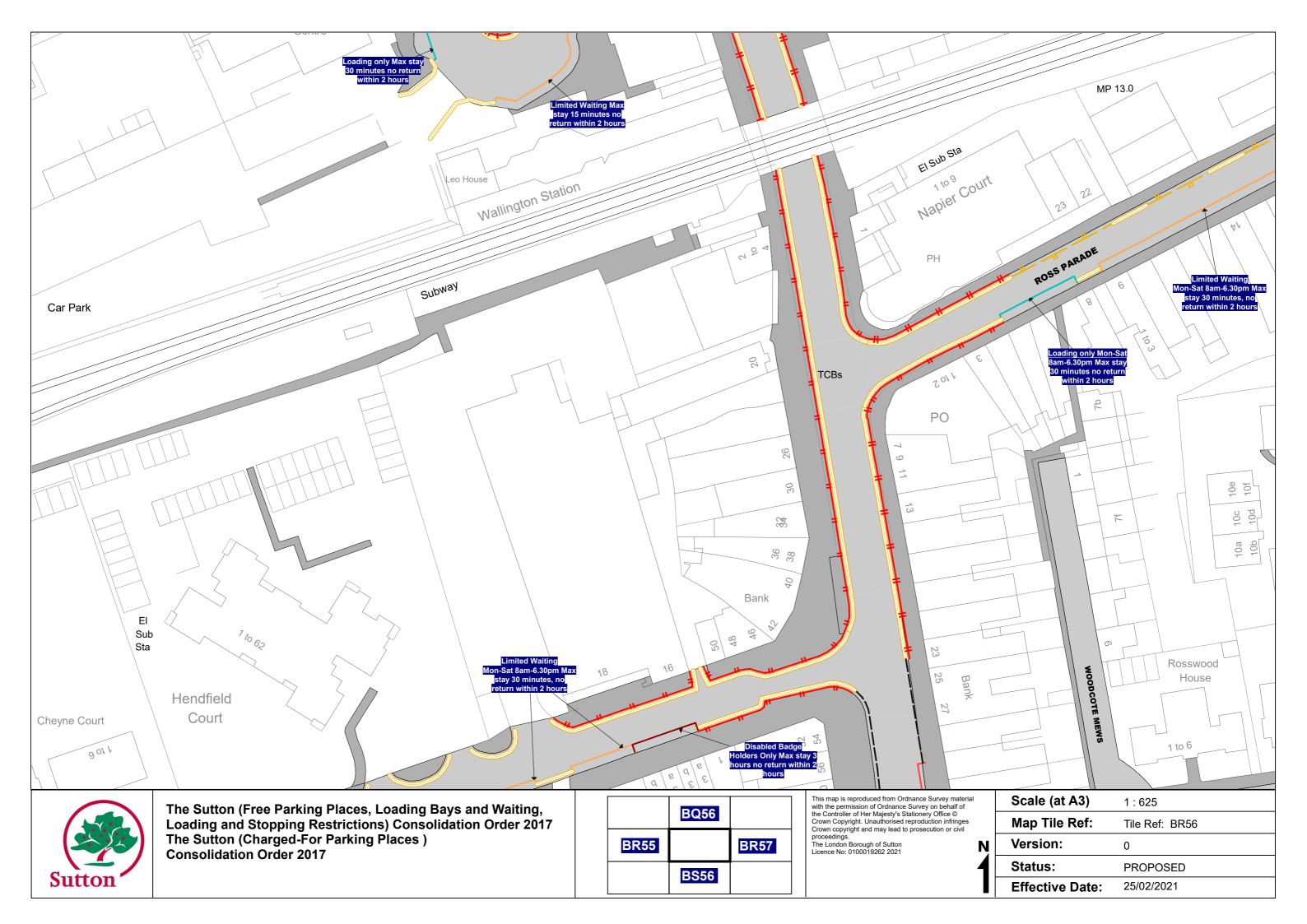
- o across the entrances to Nos. 3 and 34
- south side of Stafford Road between Onslow Gardens and Blenheim Gardens
- o west side of Elgin Road between Stafford Road and opposite No 4a
- Hillside Gardens outside Nos. 44 and 53b
- Hilton Road outside No 37
- Hilton Road at the western end
- o inner kerb of Cowper Gardens outside No 37 and 61
- west side of Bandon Rise across access to the side of No 2
- o Ross Parade outside No 8 and 9
- Ross Parade across entrance to Napier Court and the Timber Yard
- o south side of Rosswood Gardens outside No 1
- west side of Woodcote Road outside No 21-28
- Clarendon Road from Ardley Court, round the turning area to the entrance to the car park to the rear of Connell House
- o Clarendon Road outside Foundation House
- both sides of Woodcote Road from Jasmine Court to the entrance to the Car Park north of Wendon Court
- o both sides of Woodcote Road between Shirley Road and Cranley Gardens
- Woodcote Road north of Cranley Gardens
- o entrance adjacent to No. 10 Shirley Road
- o inner kerb of **Shirley Road** outside No 2.
- o inner kerb of Marchmont Road outside No 36
- Woodcote Avenue outside No 2a
- west side of Shotfield
- o Hinton Road outside No. 37 and in the western end
- o west of St Michael's Road across the access to Naim Court
- o north side of Carew Road
 - across access to rear of Robin and Teal Courts
 - across the access to Kestrel Court
 - across the access to the west of No 29
 - across the access to No 33
- west side of Clyde Road across the entrance to No 35-73
- o south side of **Carew Road** across each access to estate parking areas
- o east side of Demesne Road across the access to the side of No 2
- west side of Demesne Road across the access to parking for Hilliard Court
- o north side of **Shirley Road** across access adjacent to No 10
- o north side of Brambledown Road
 - o across access to rear of No 43 Park Hill Road
 - across the access to Derwent Walk
 - o across the eastern access to Bramble Lodge
 - south side of Brambledown Road across accesses to garage parking areas
- (b) no waiting (single yellow line) restrictions operating Monday to Friday between 10am to Noon in **Beddington Gardens** outside Runnymead Court, Dolphin Court, Kings Court and Cheyne Court
- (c) no loading/unloading at any time at the junction of **Blenheim Gardens** and **Stafford Road**
- (d) loading bay operating Monday to Saturday between 8am and 6.30pm 1 hour max stay no return within 2 hours on the east side of **Blenheim Gardens** along No. 29 Stafford Road

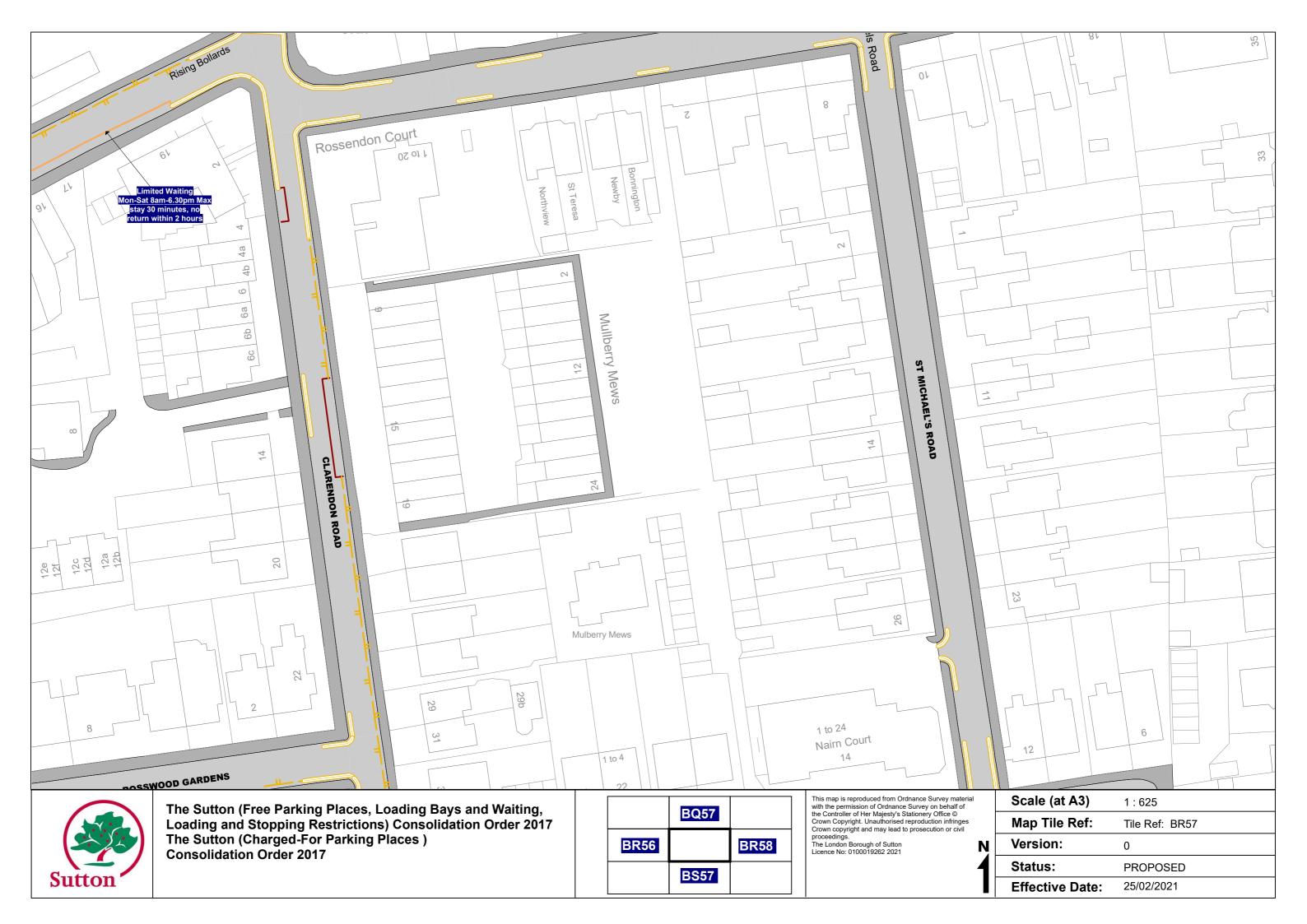
- (e) no waiting (single yellow line) restrictions operating Monday to Friday between 8am and 6.30pm in **Stanley Park Road** between Dalmeny Road & Boundary Road and outside Nos.10, 16 and 18
- (f) Free Parking on the north side footway of **Hinton Road** outside Nos.1-31 and adjacent to No.17 Charlotte Road and Nos. 19 and 20 Francis Road -
- (g) amend the map-based tiles to the schedule attached to The Sutton (Charged for Parking Places) Order 2017 and to The Sutton (Free Parking Places, Loading Places and Waiting, Loading and Stopping Restrictions) Order 2017 to match conditions as they exist on site.

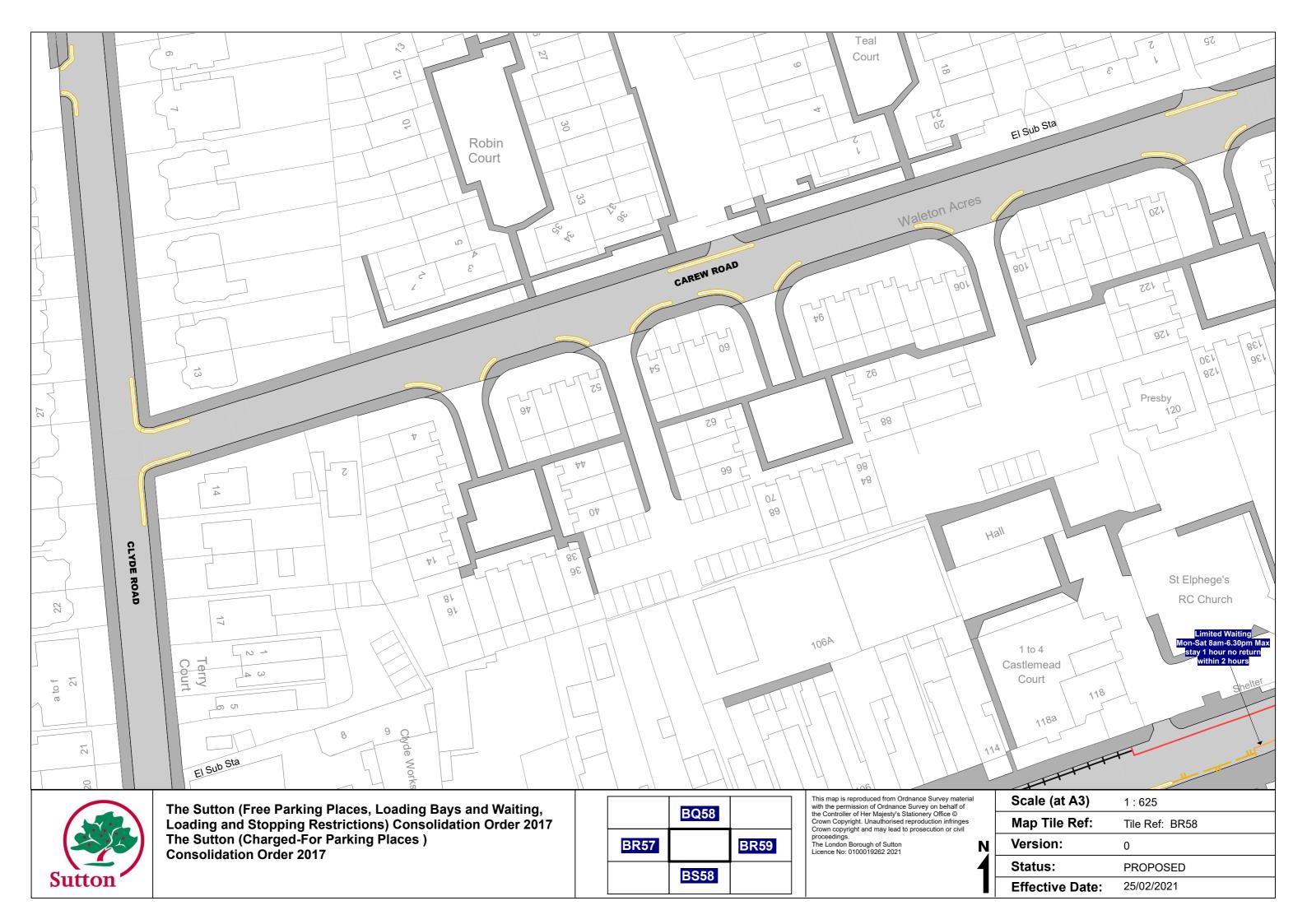


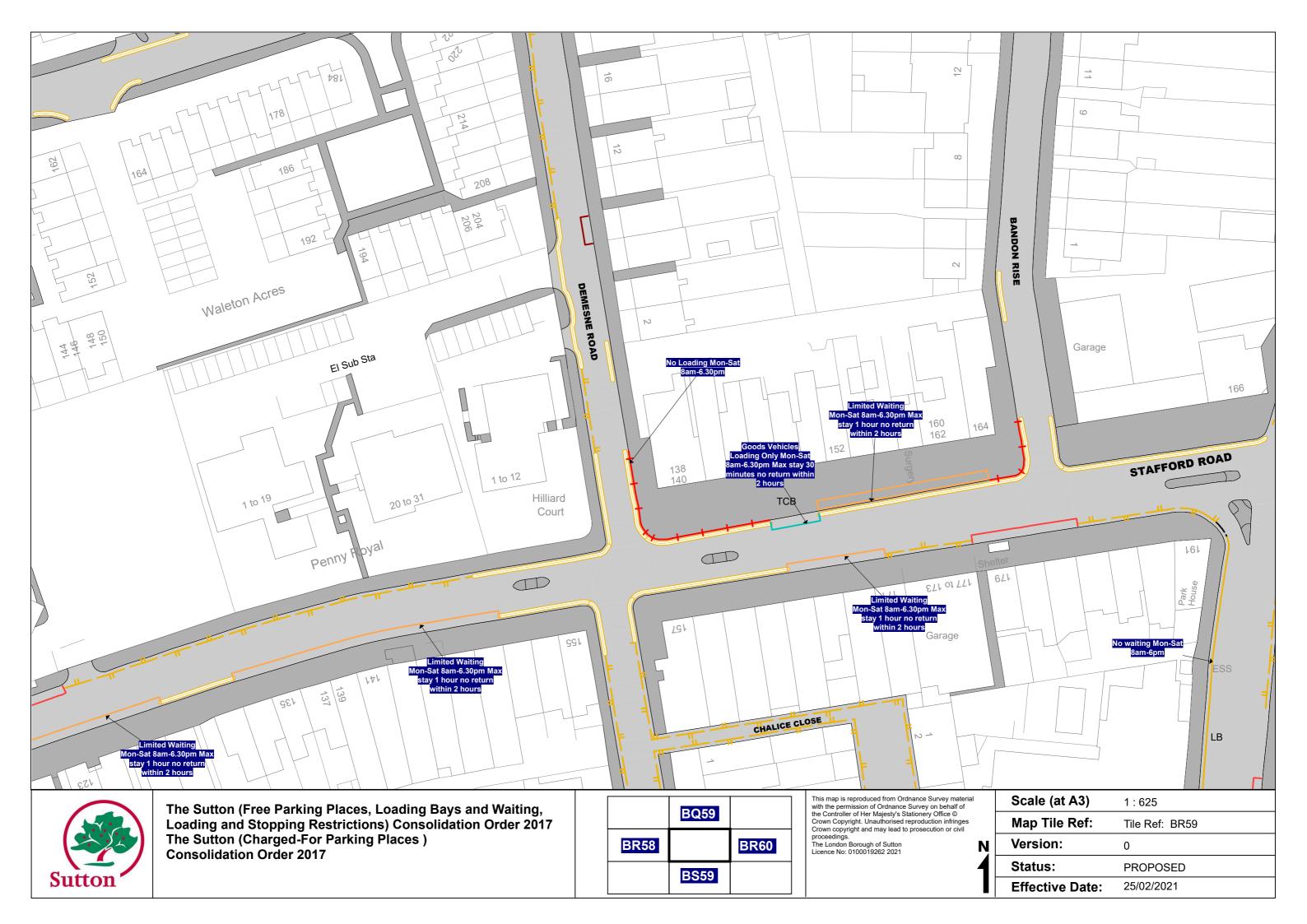


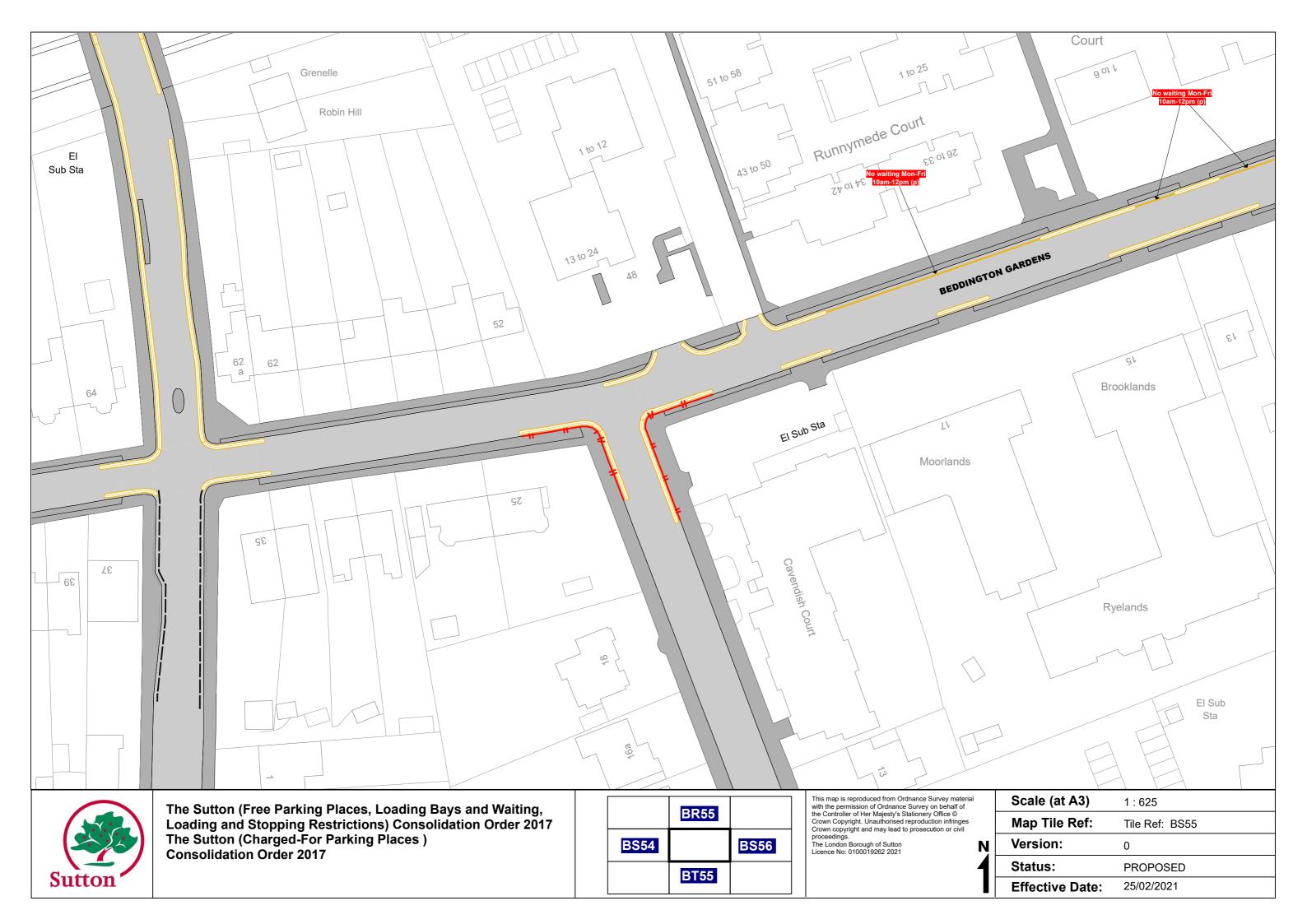


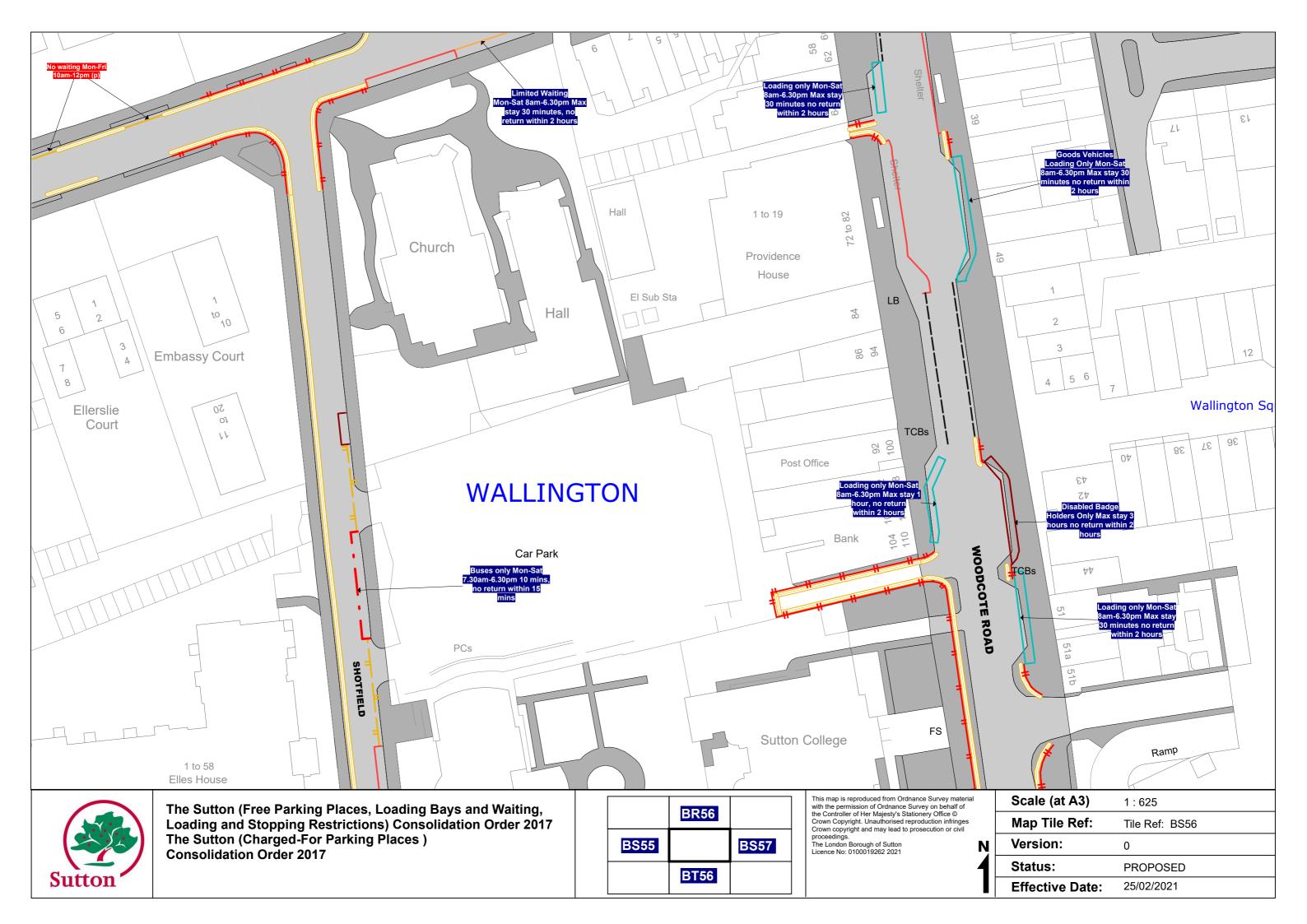


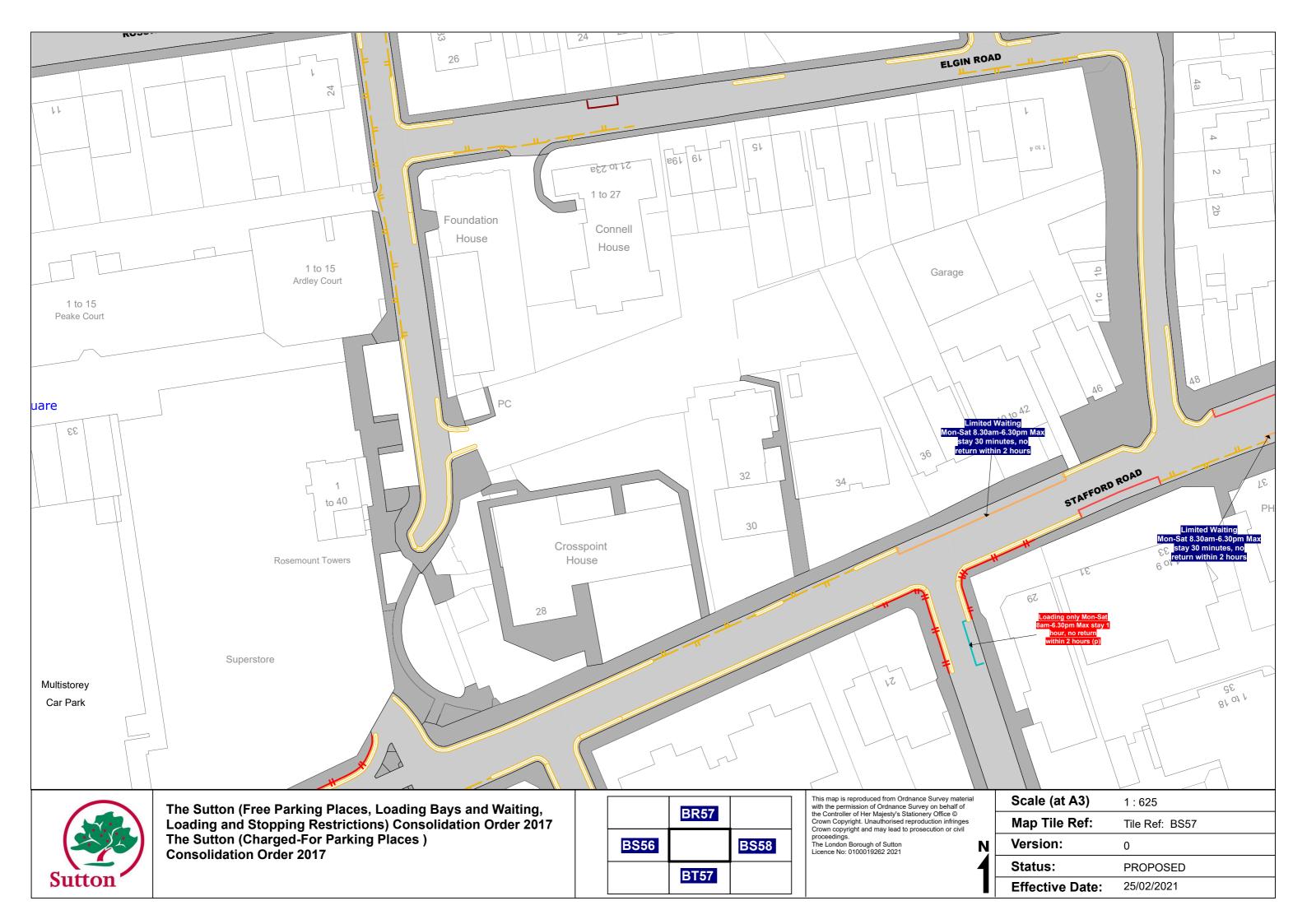


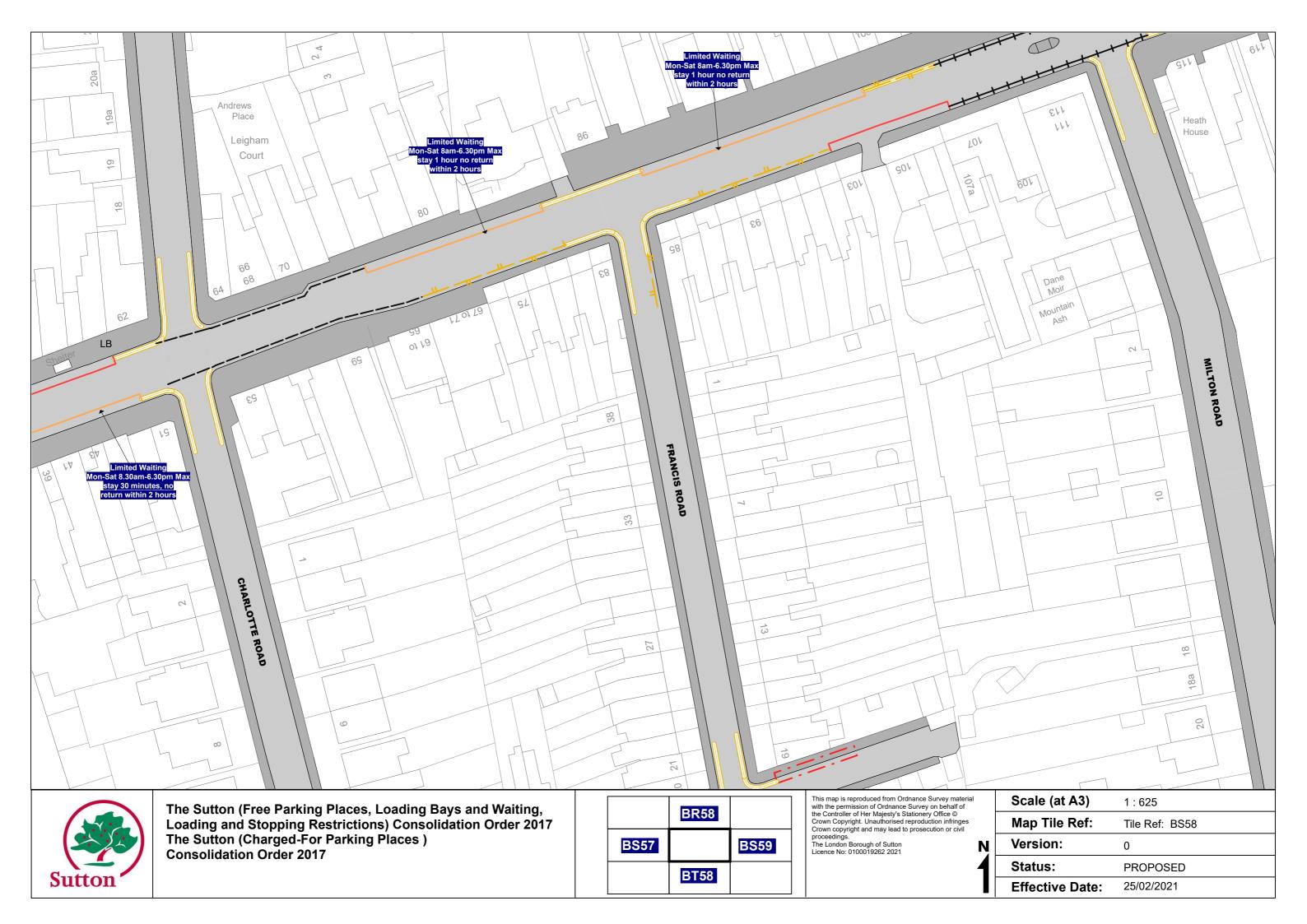




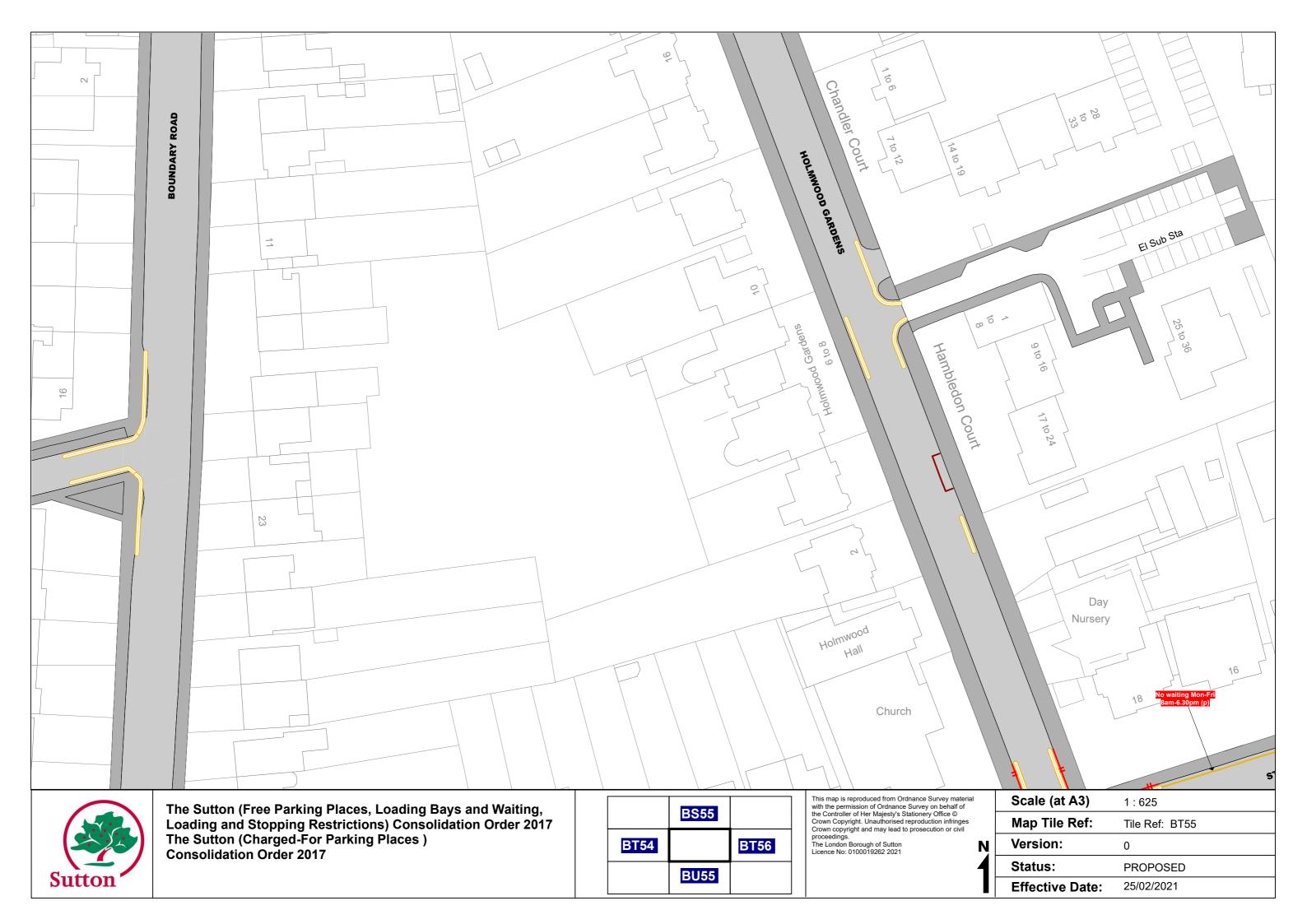


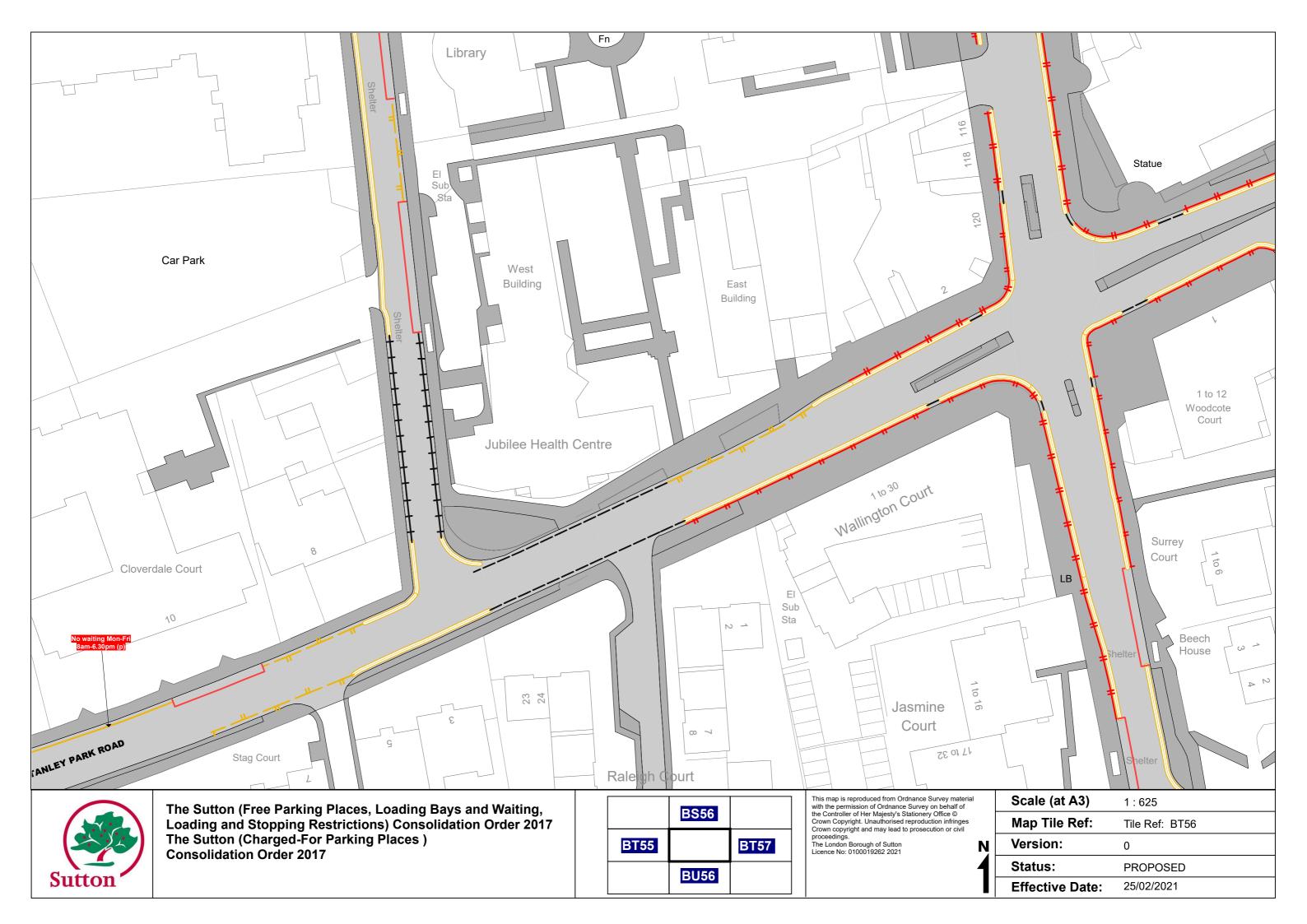


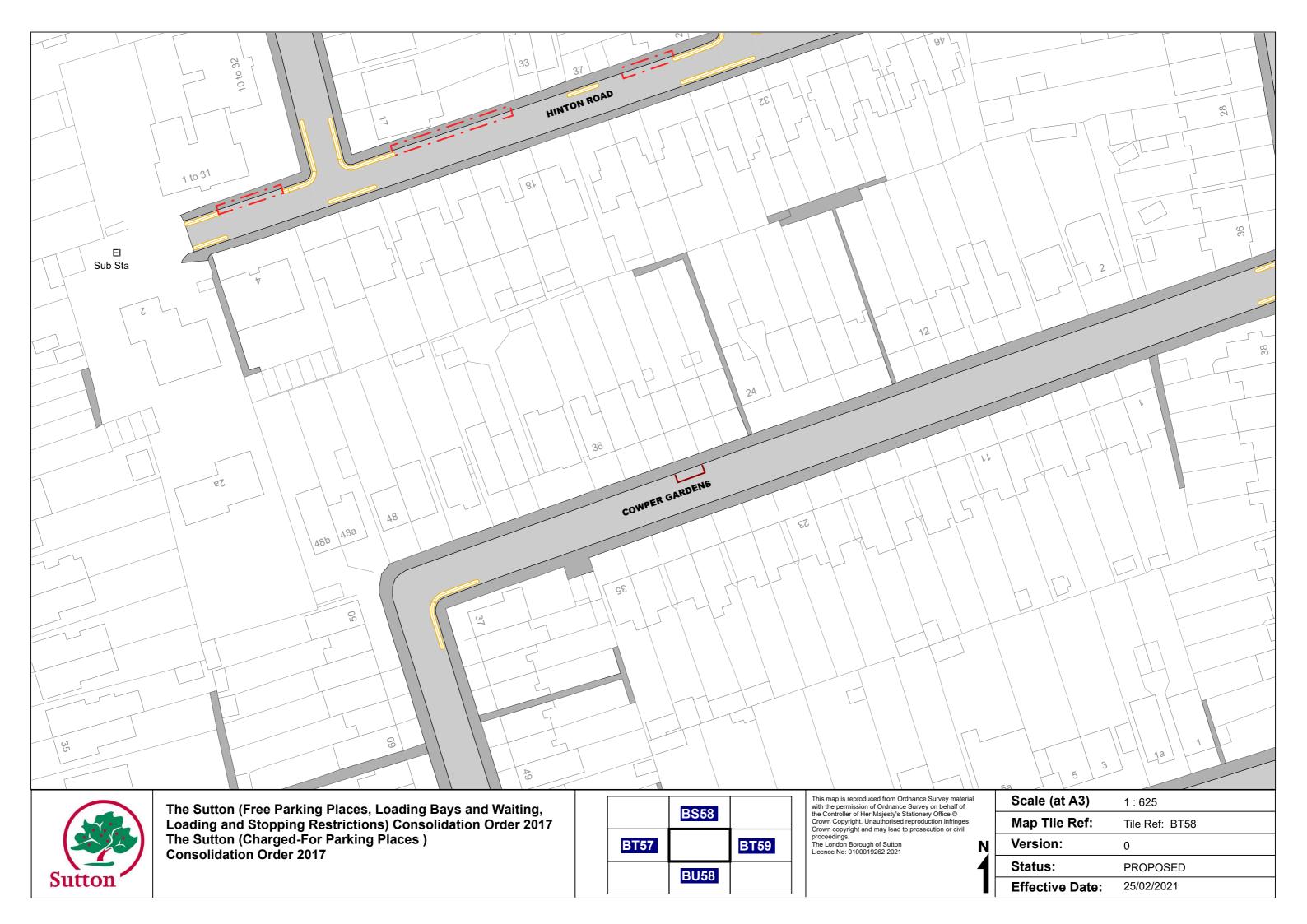


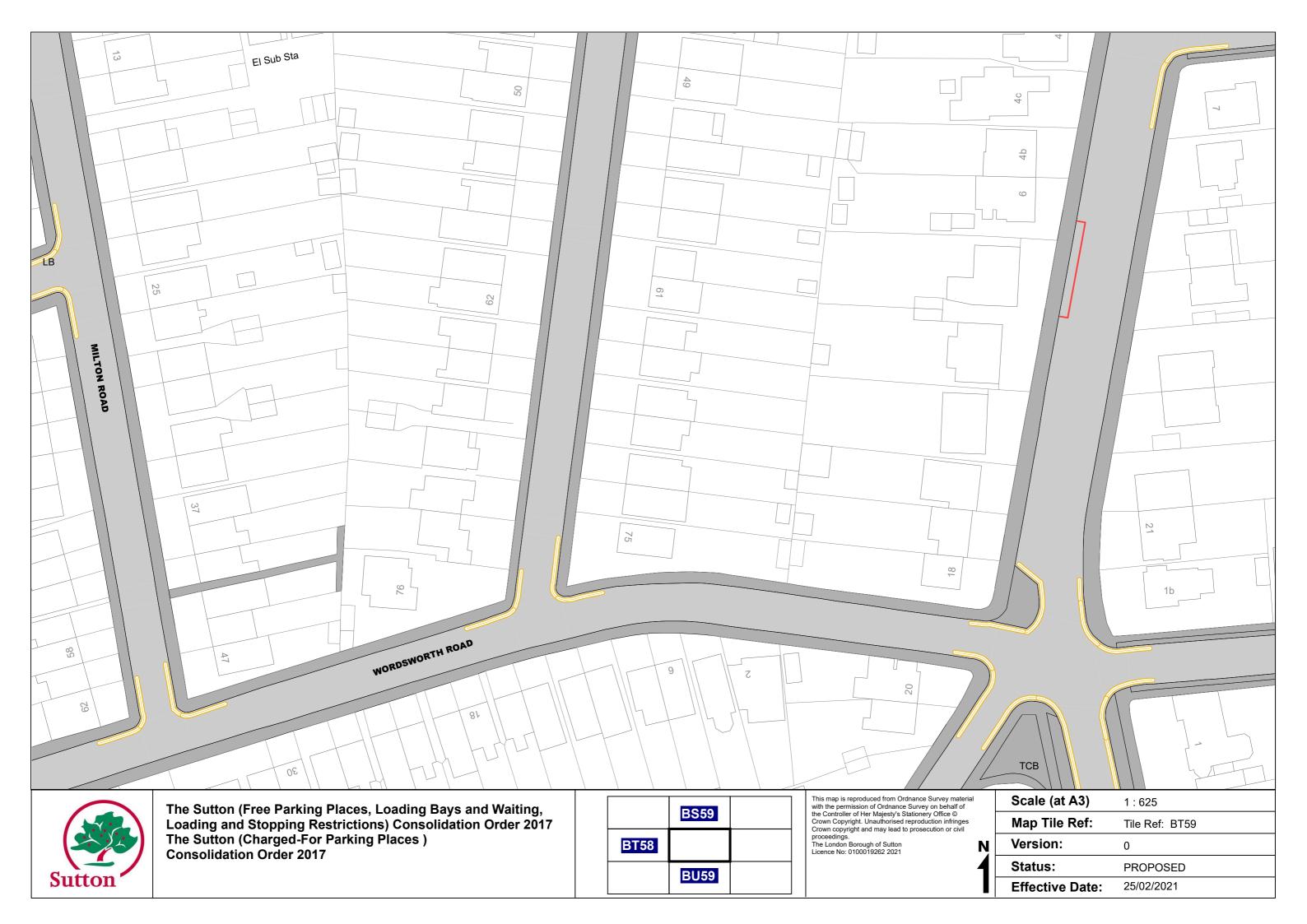


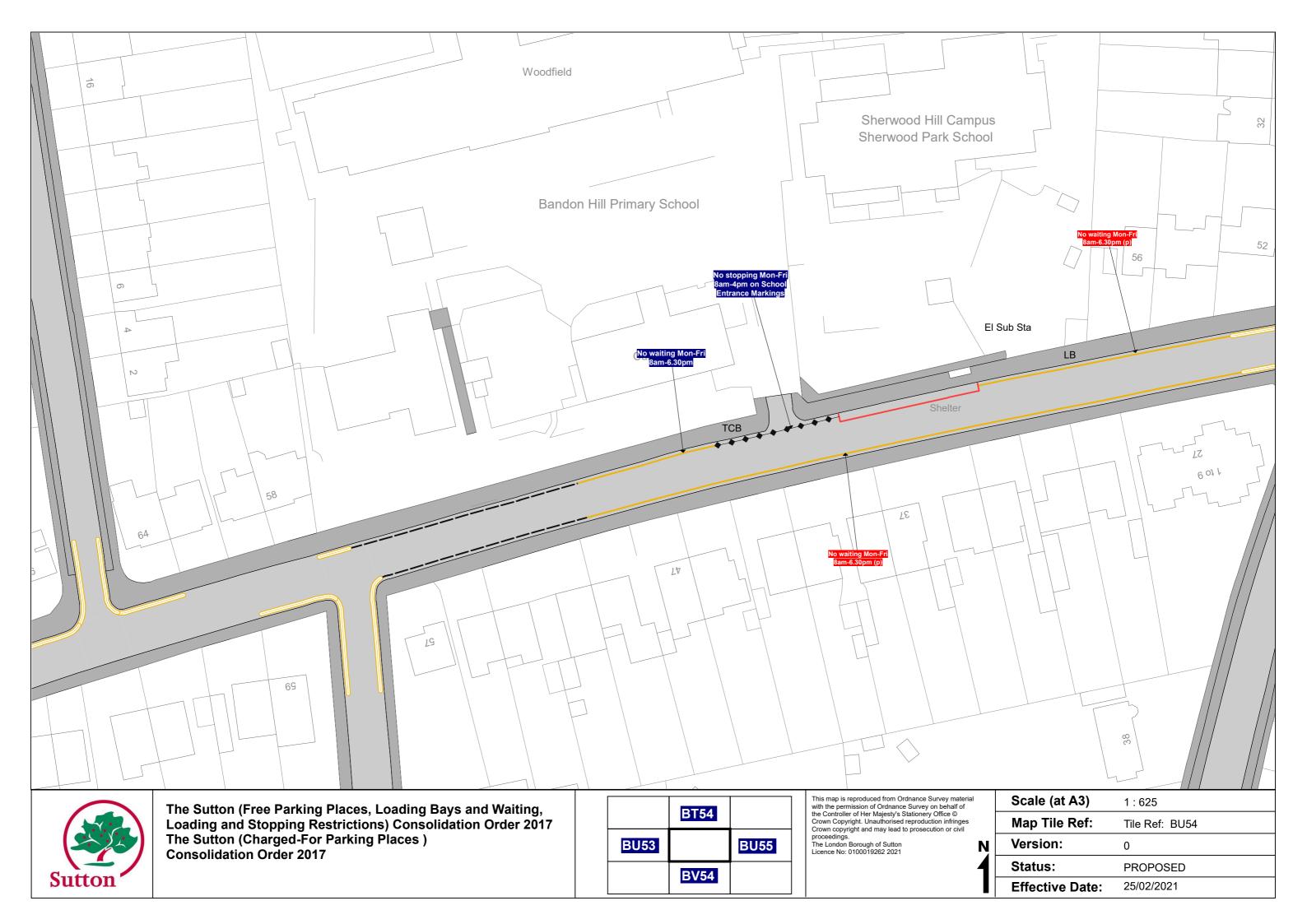


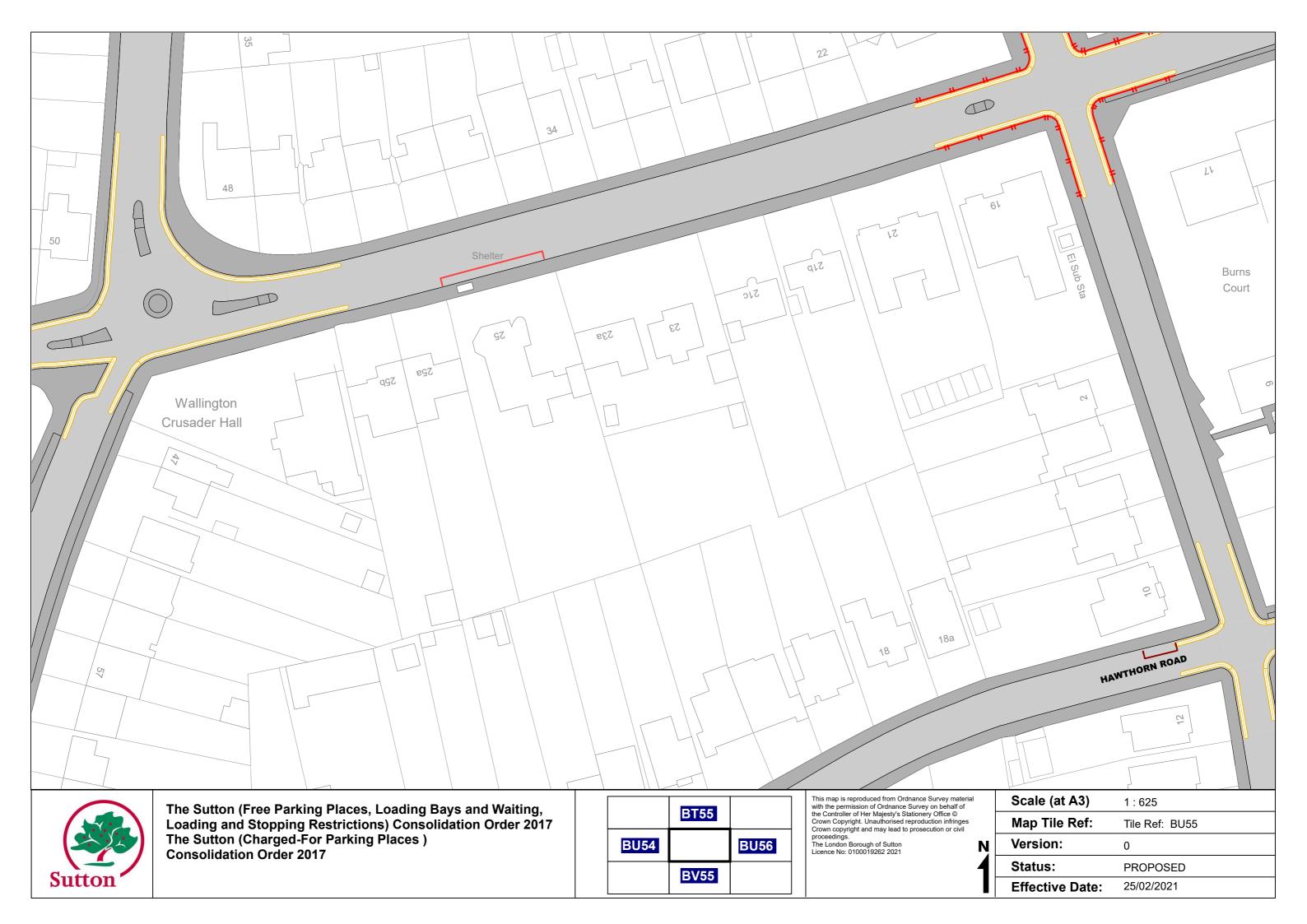


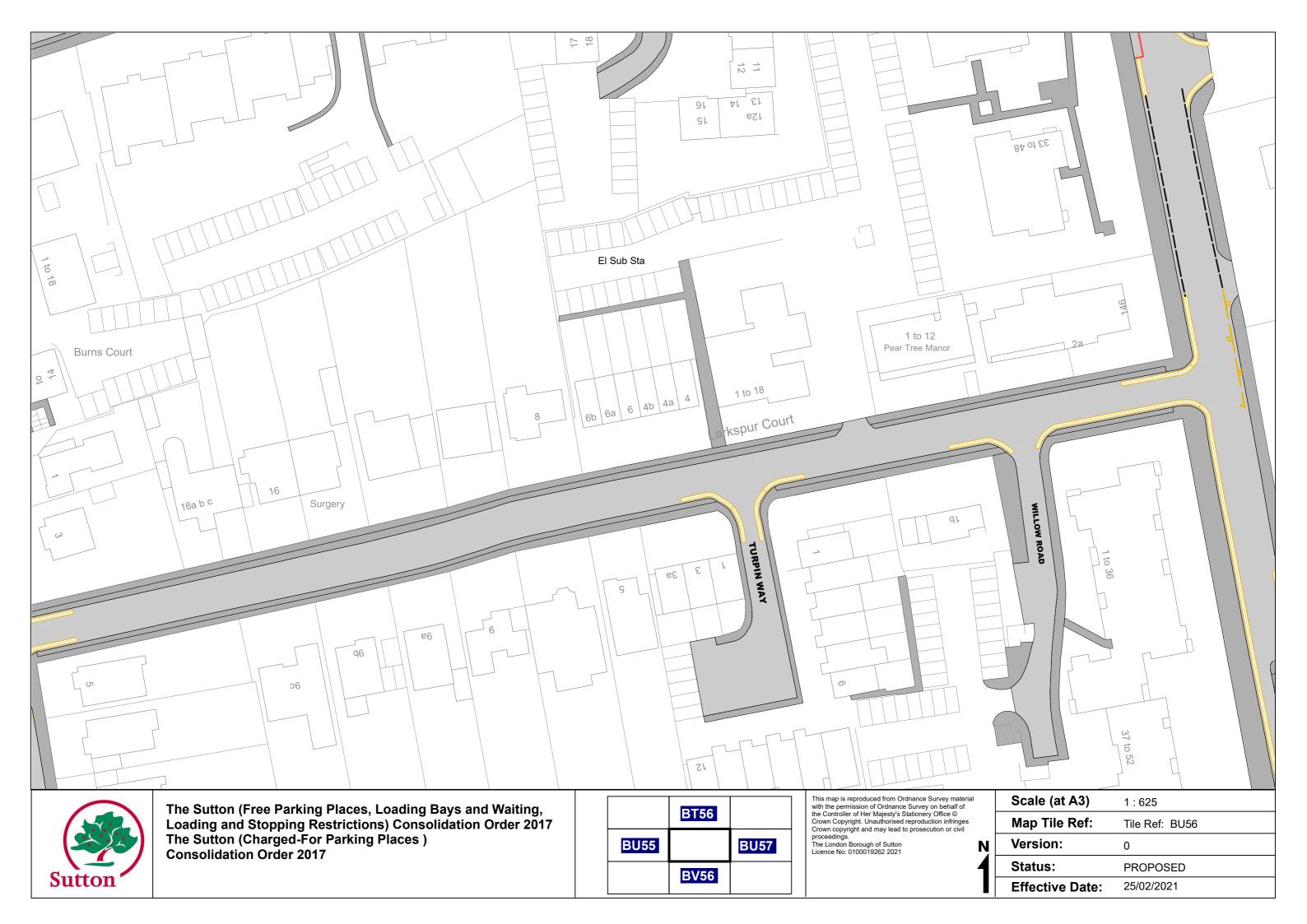


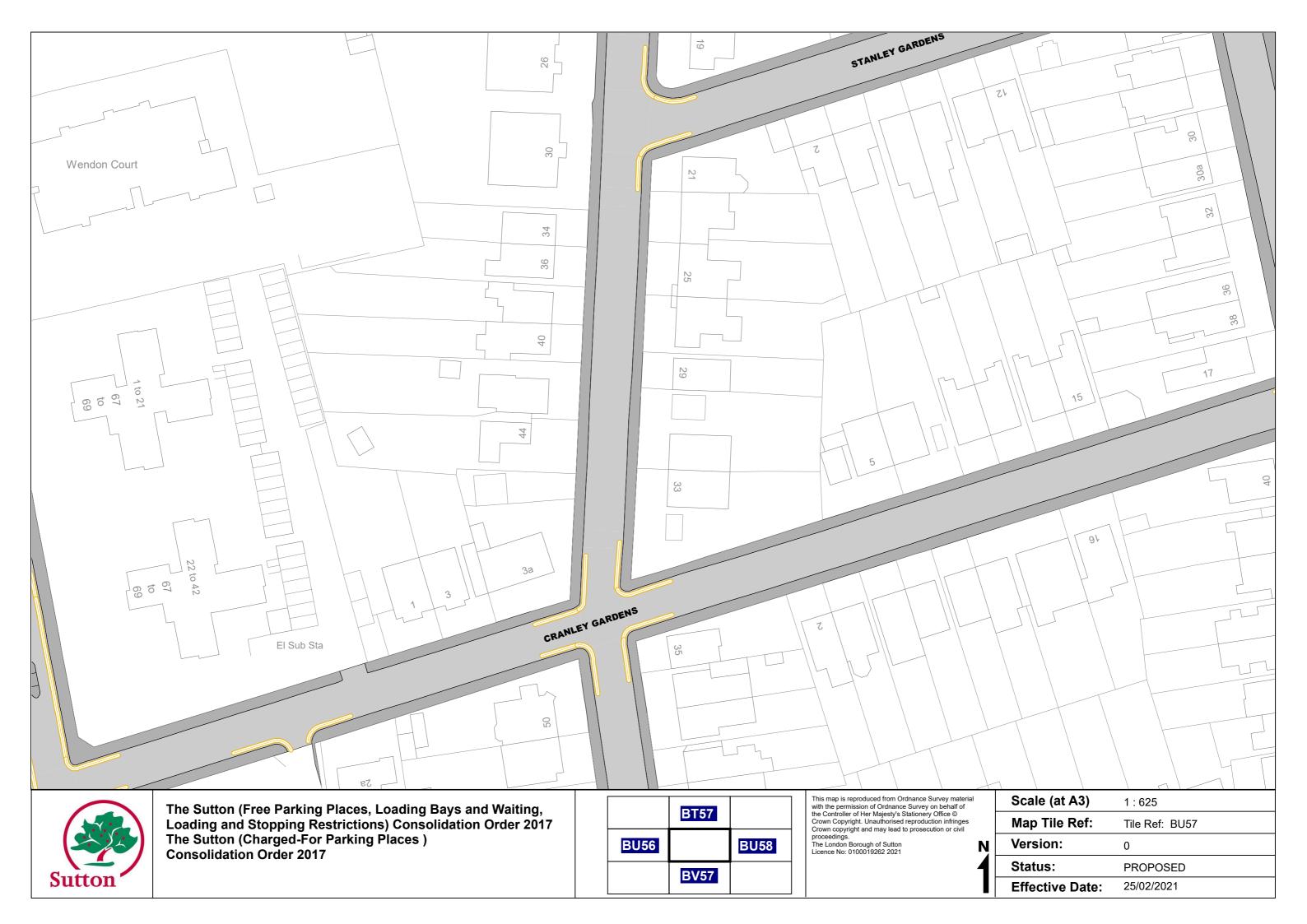


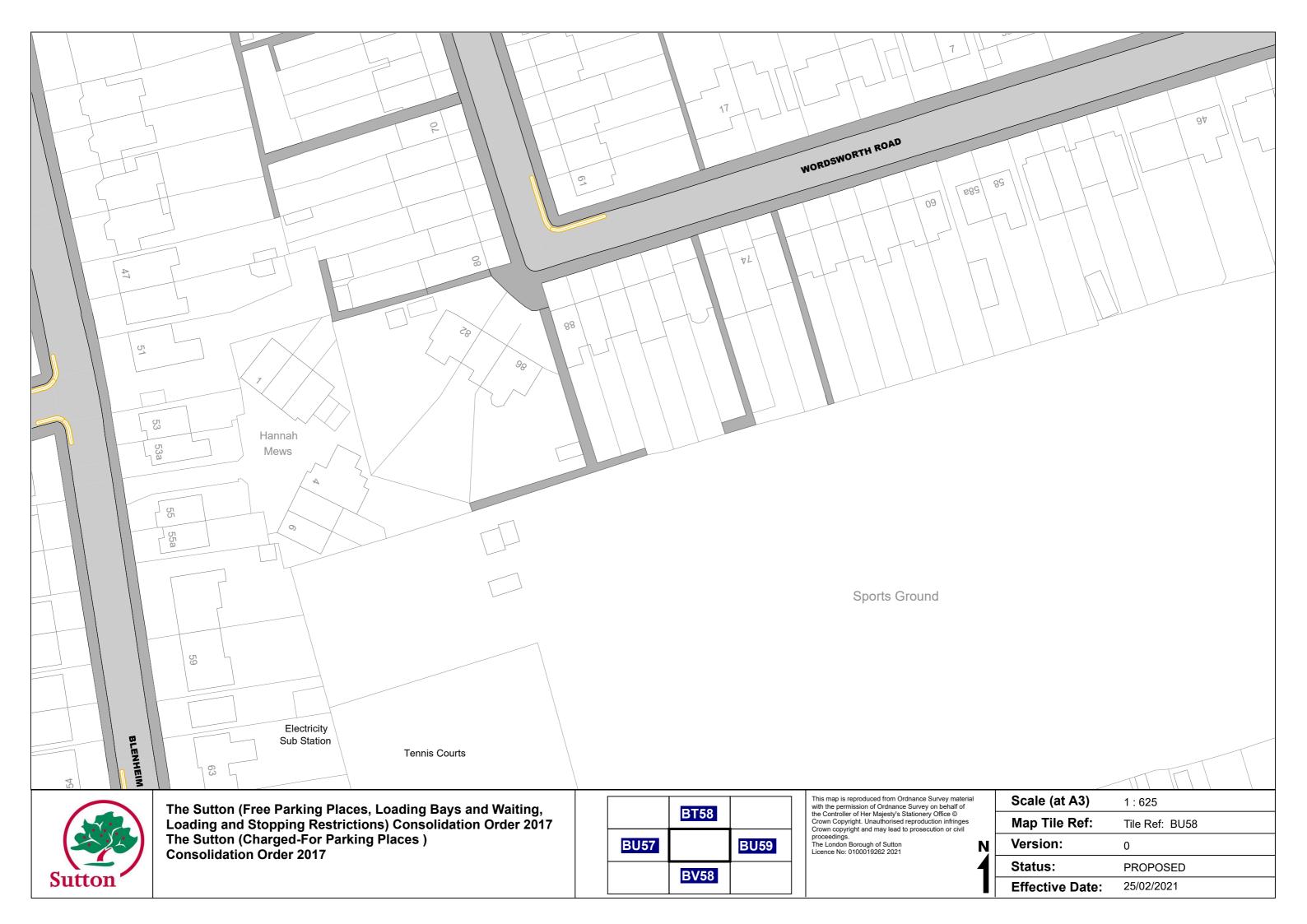


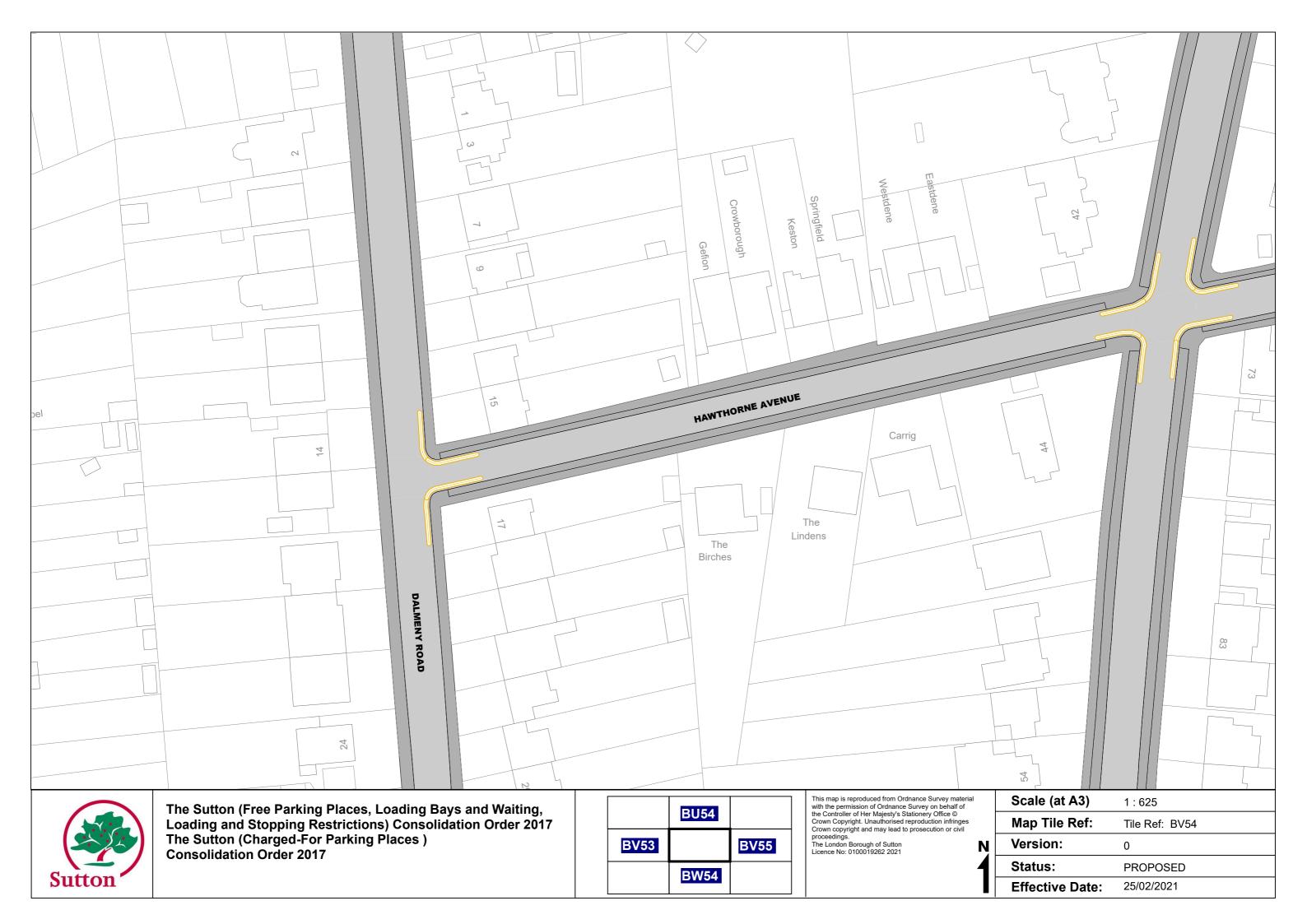


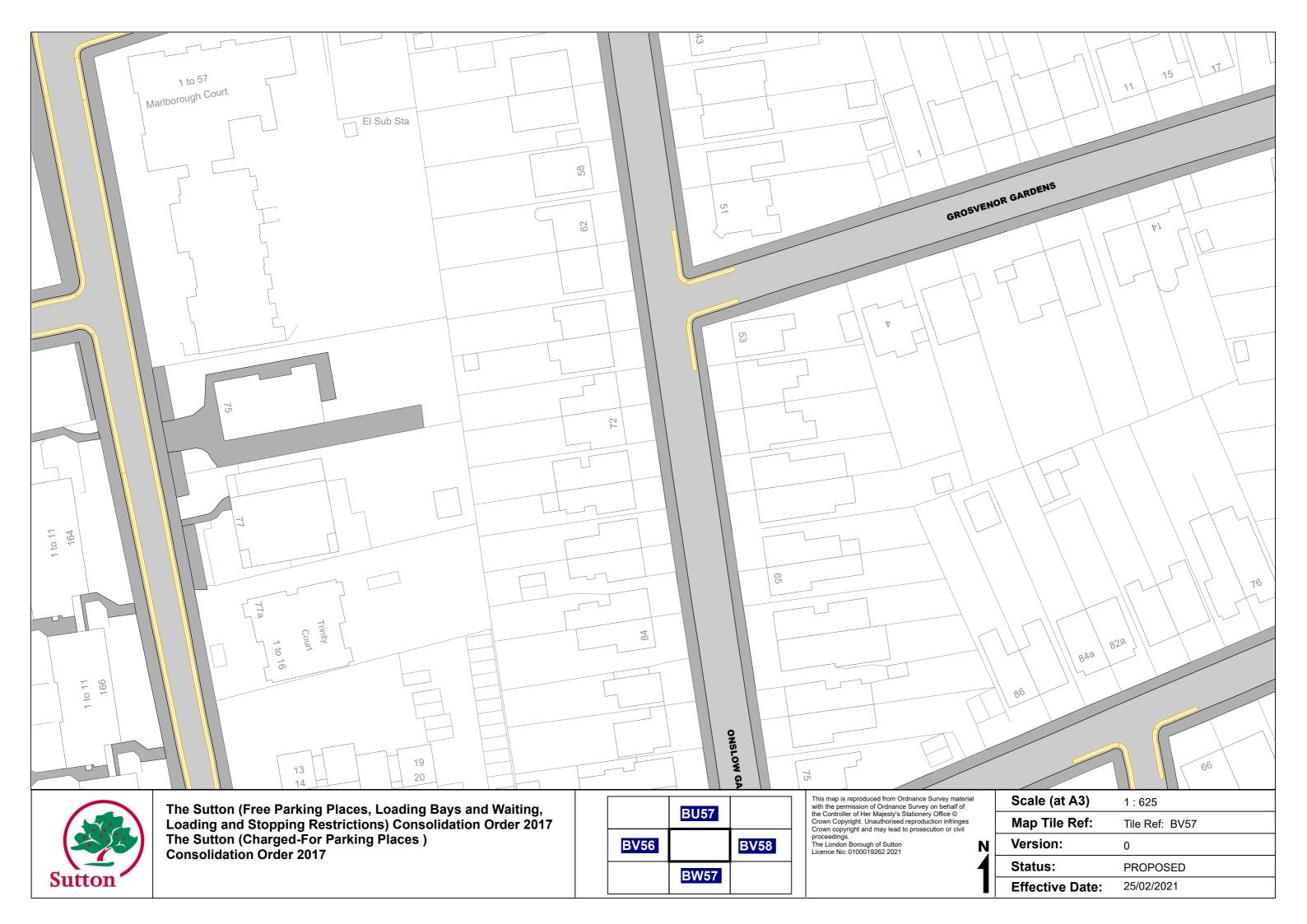


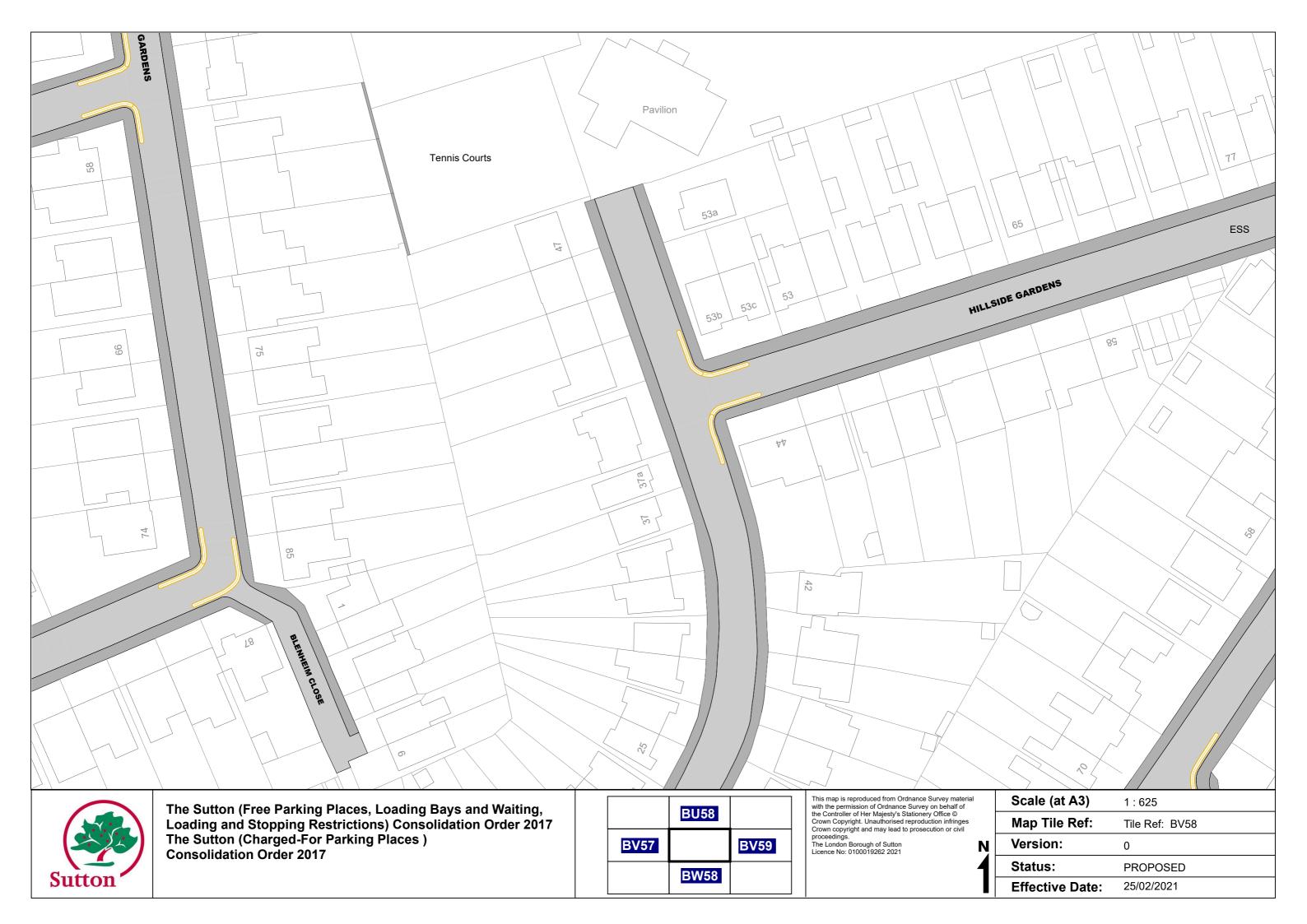




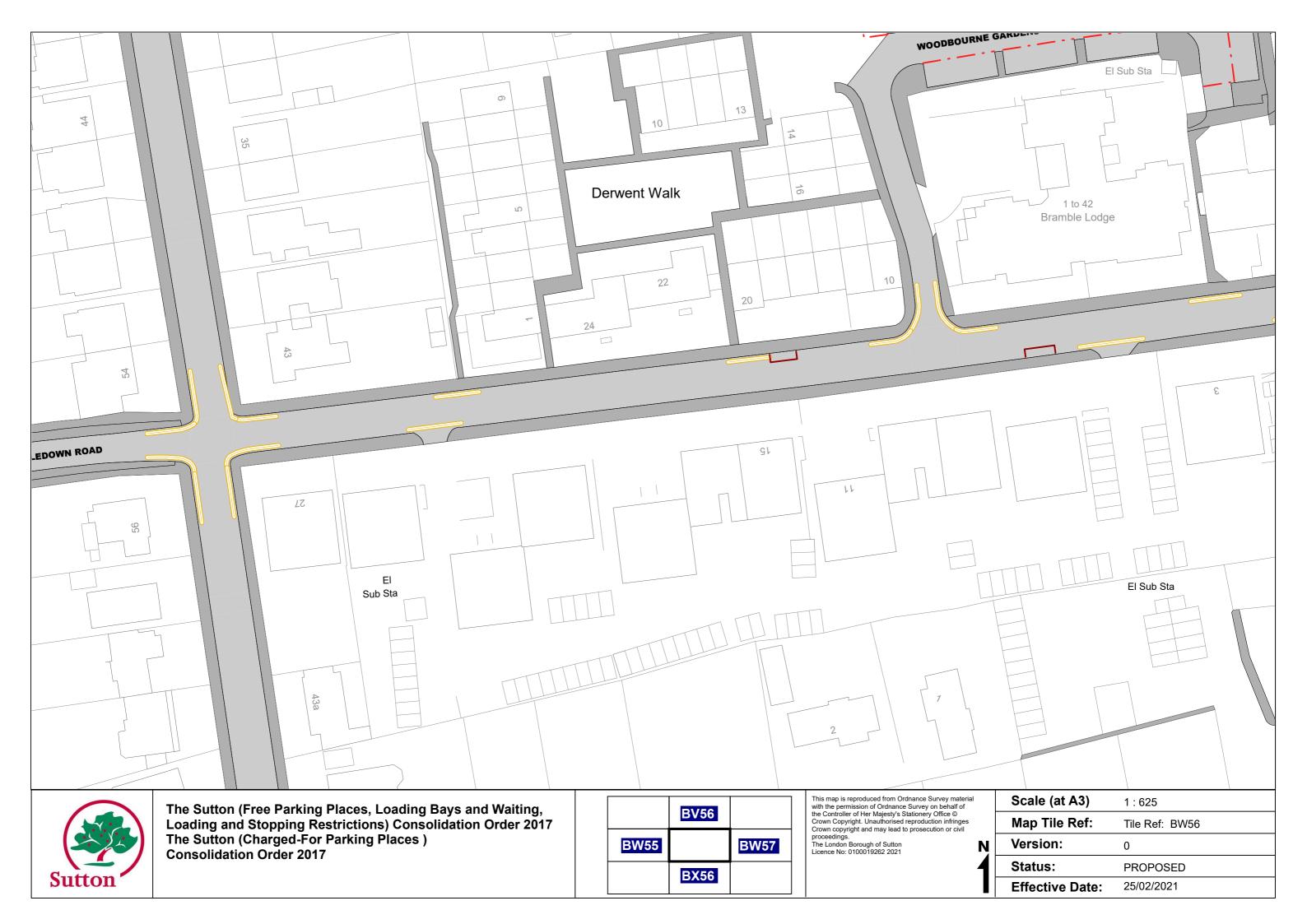


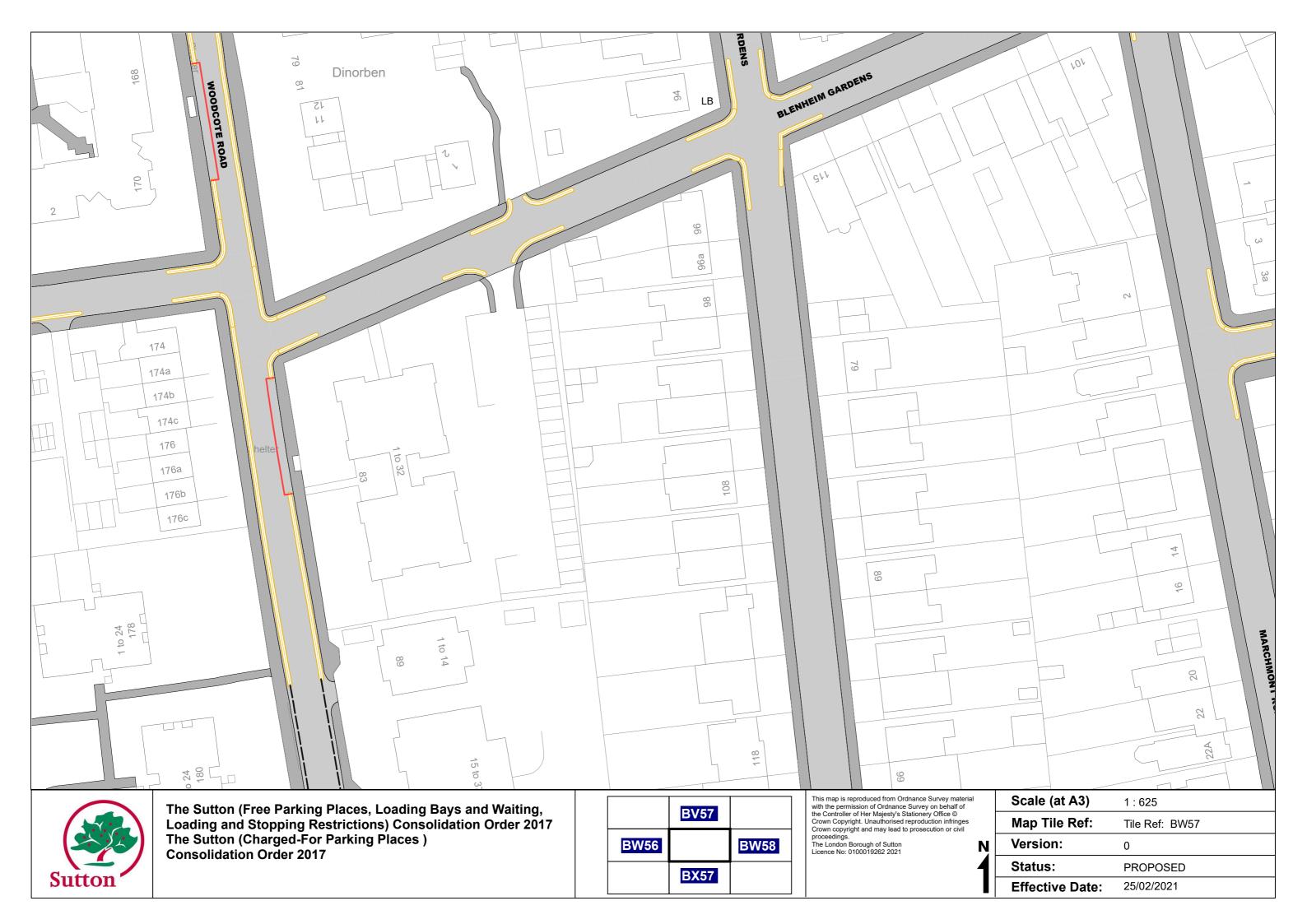


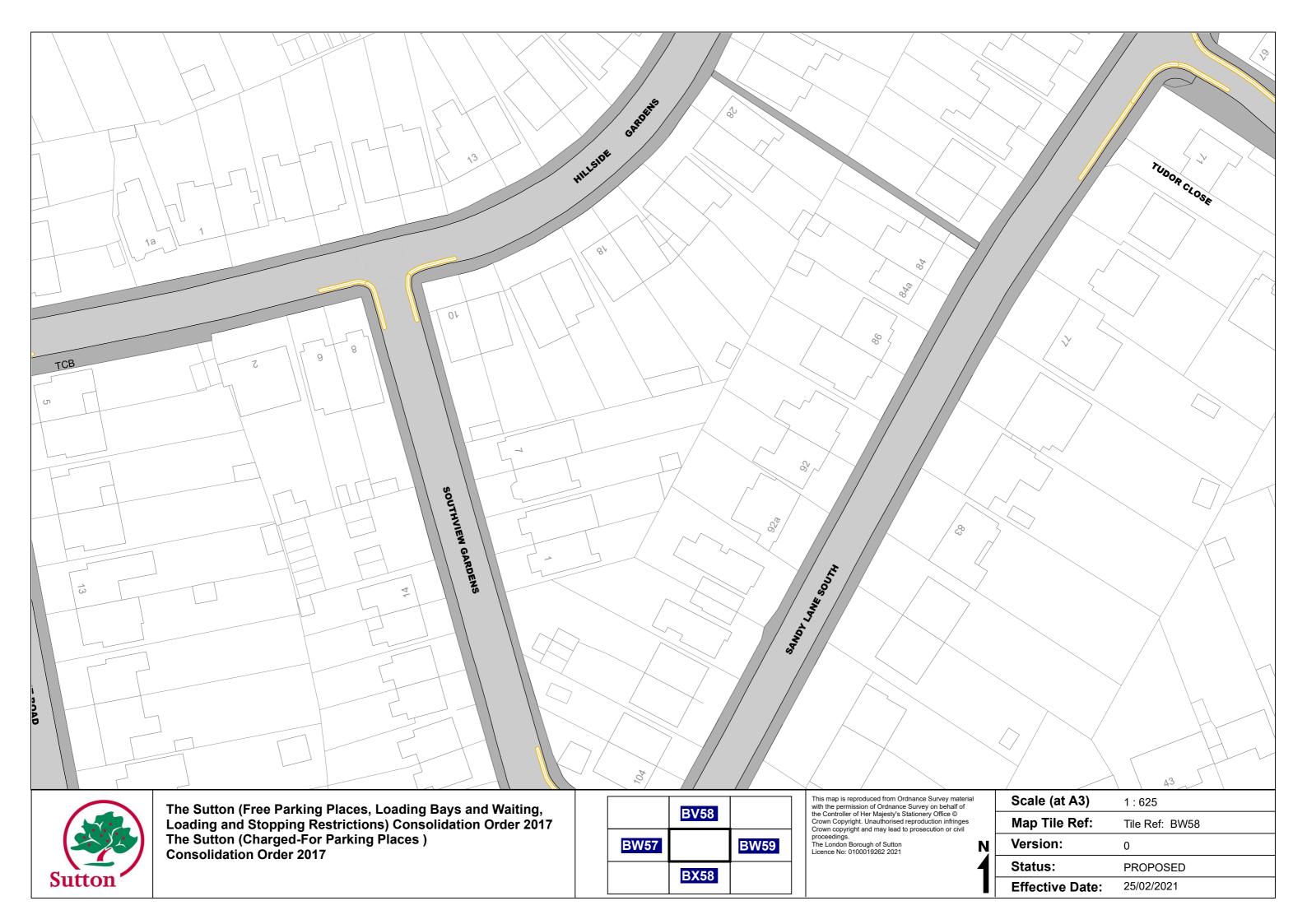


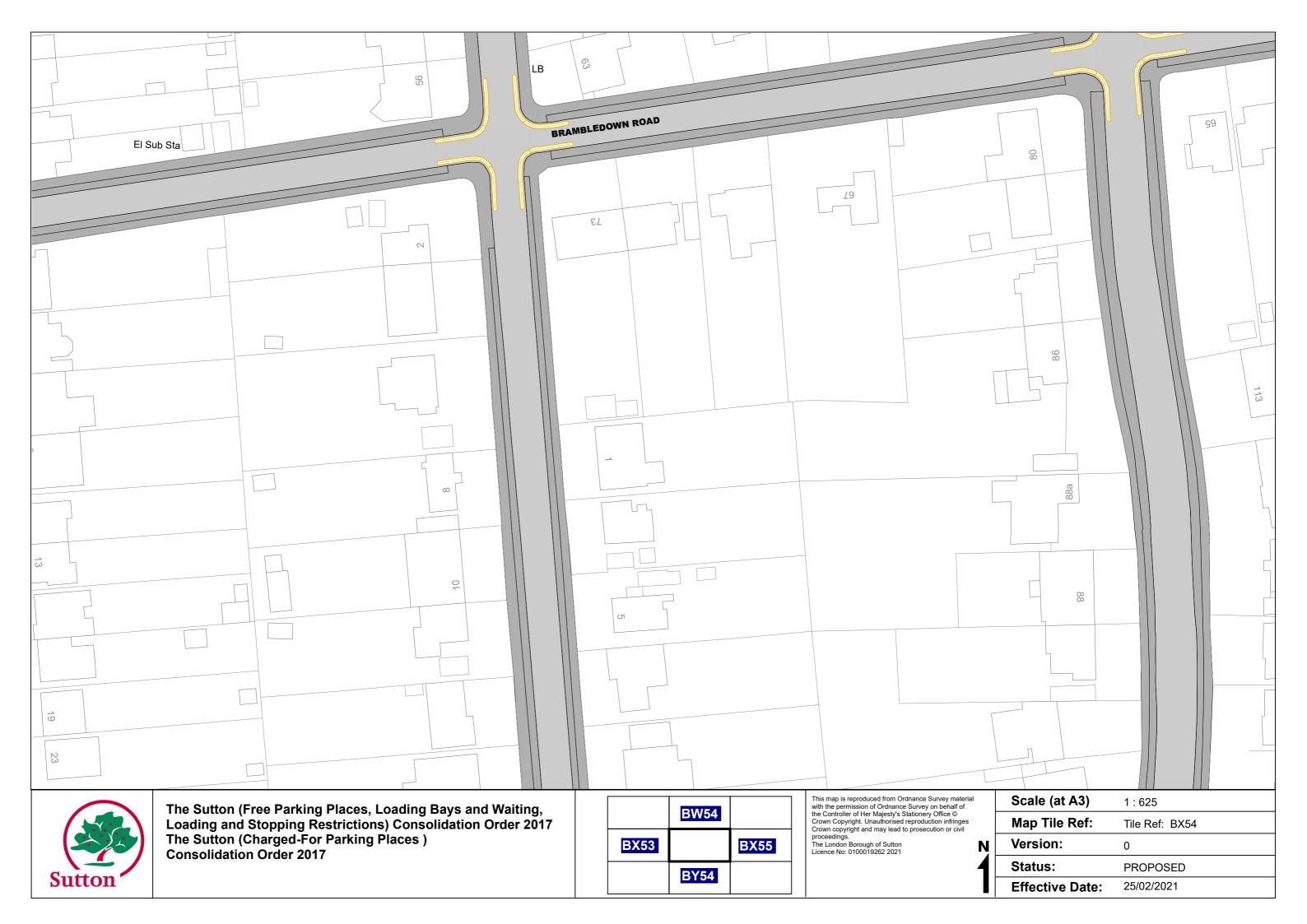


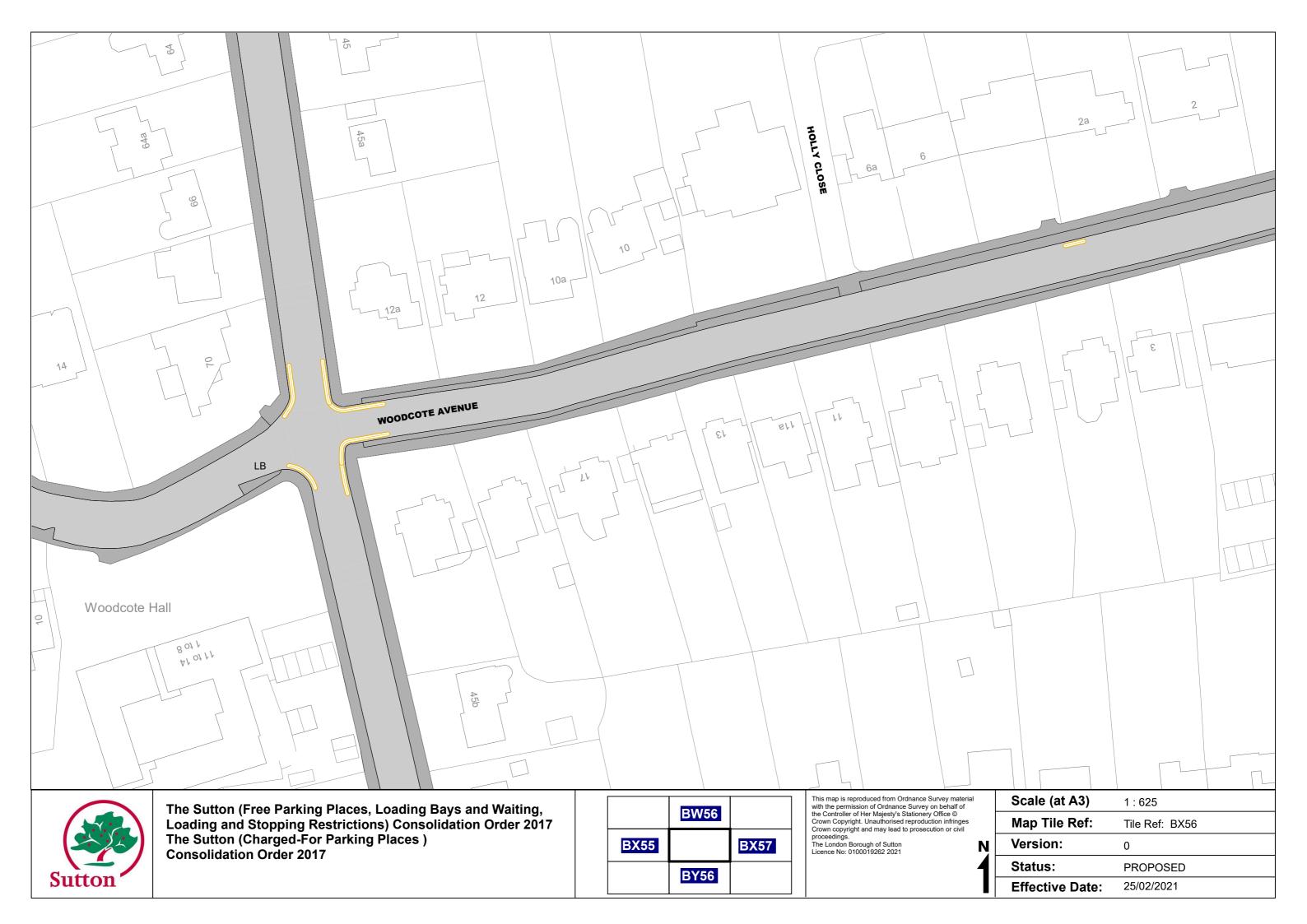


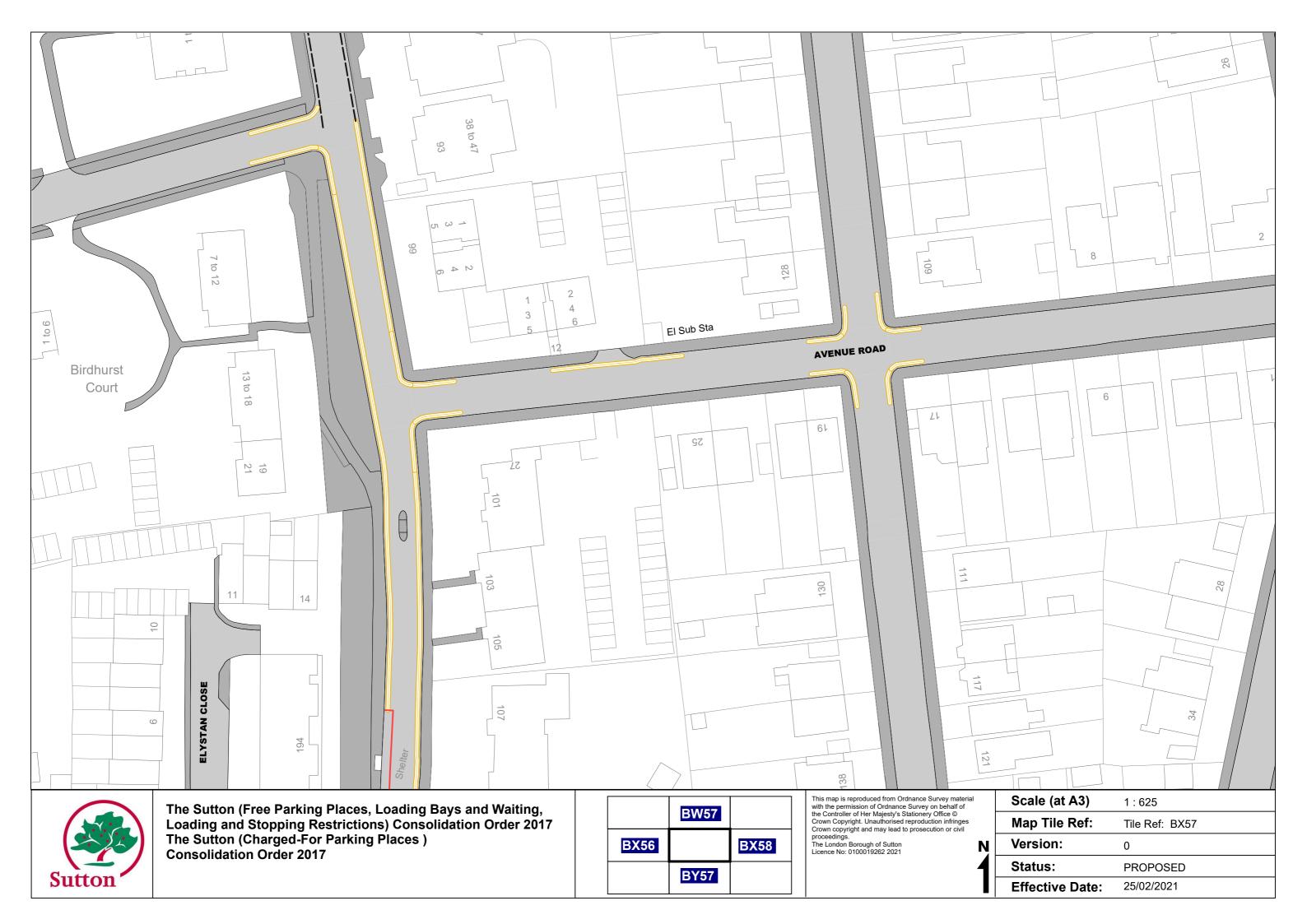


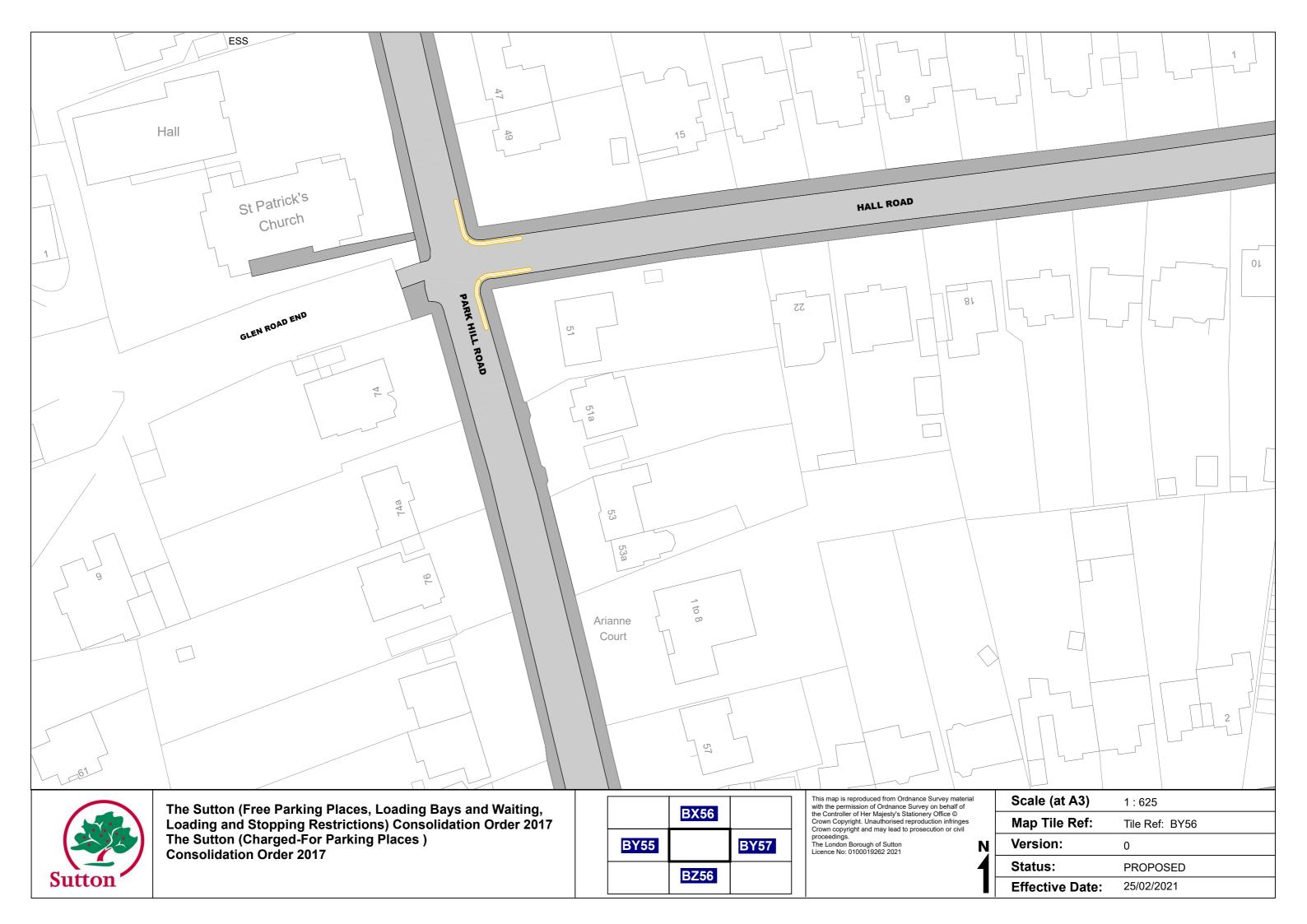


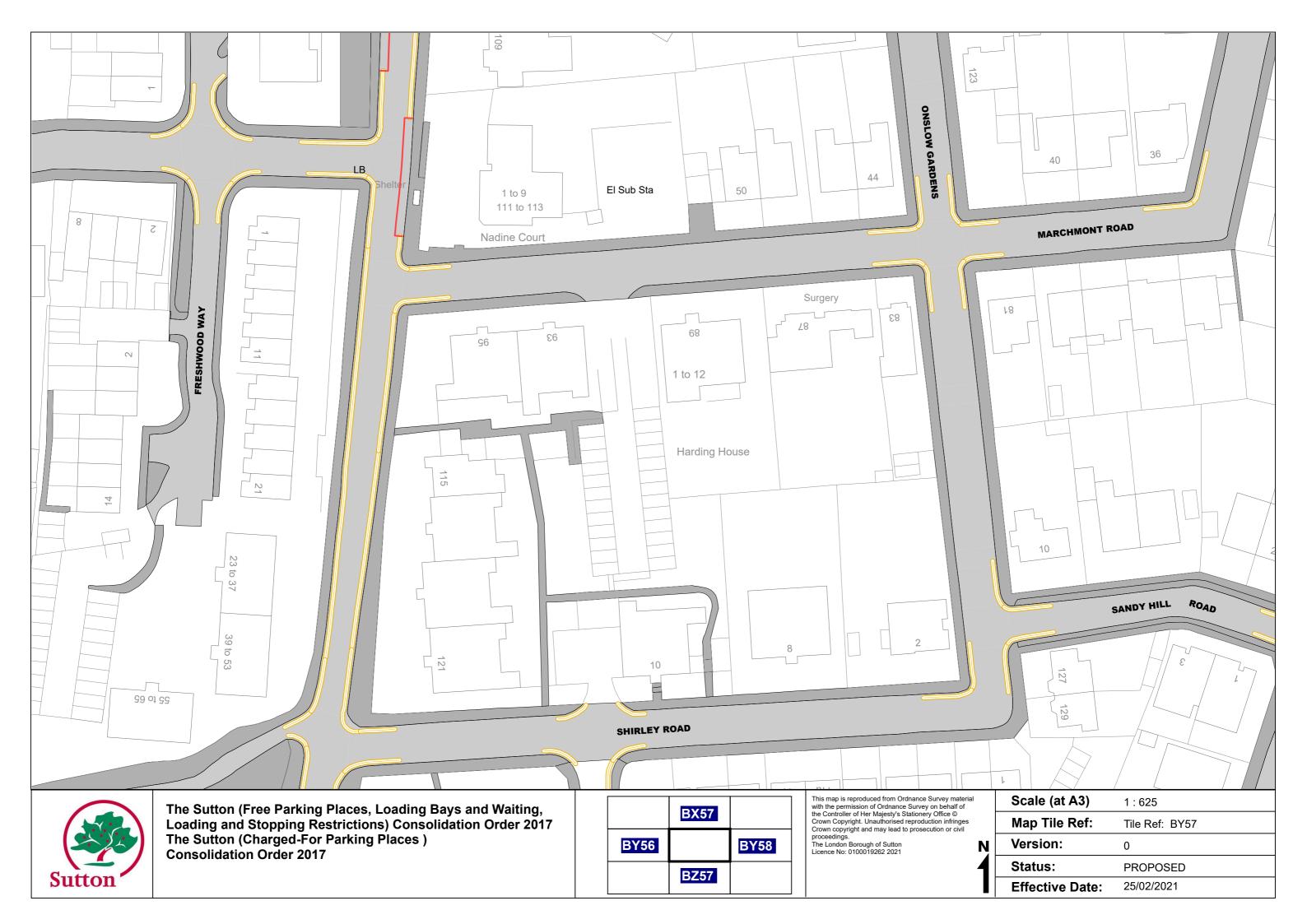


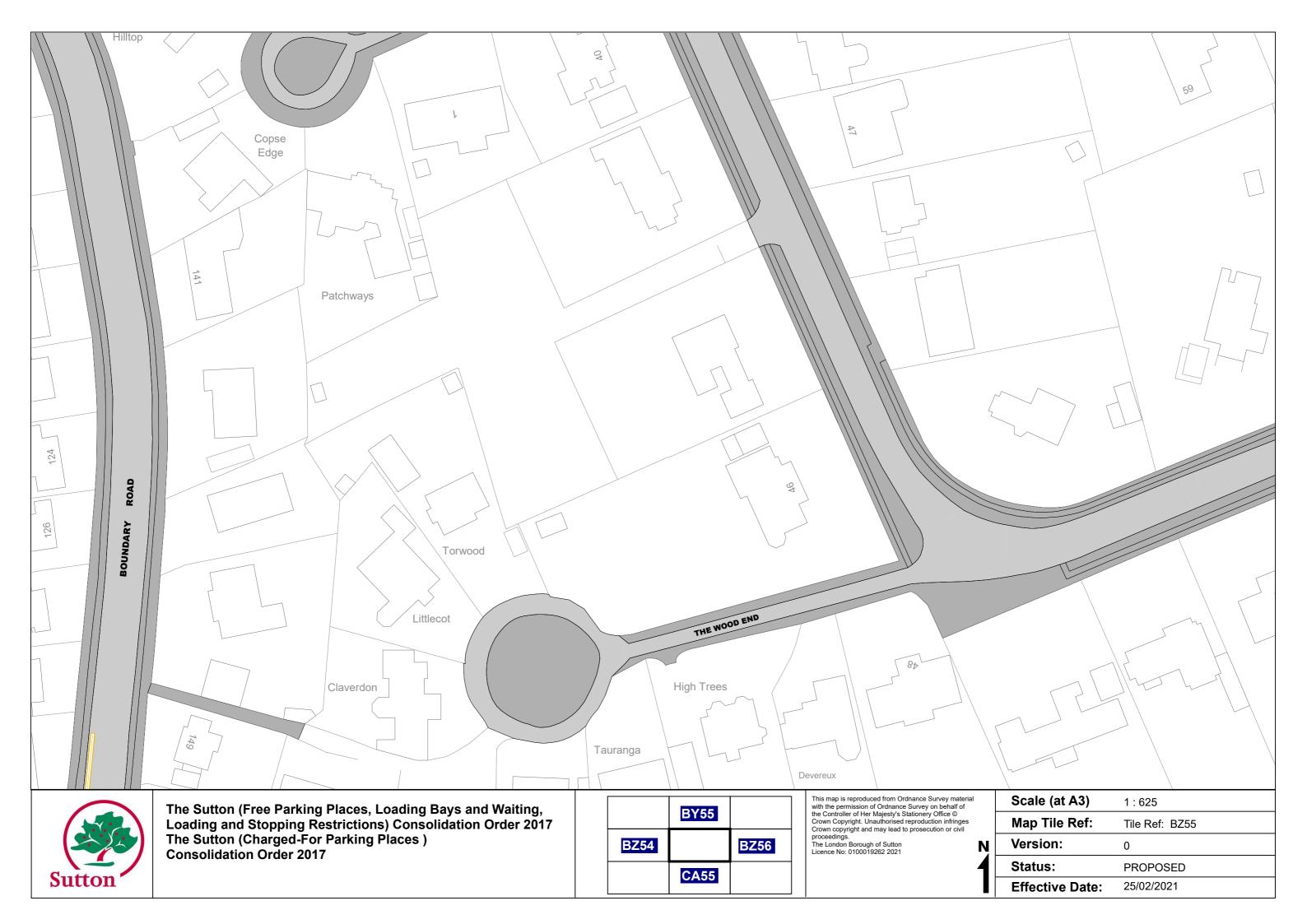


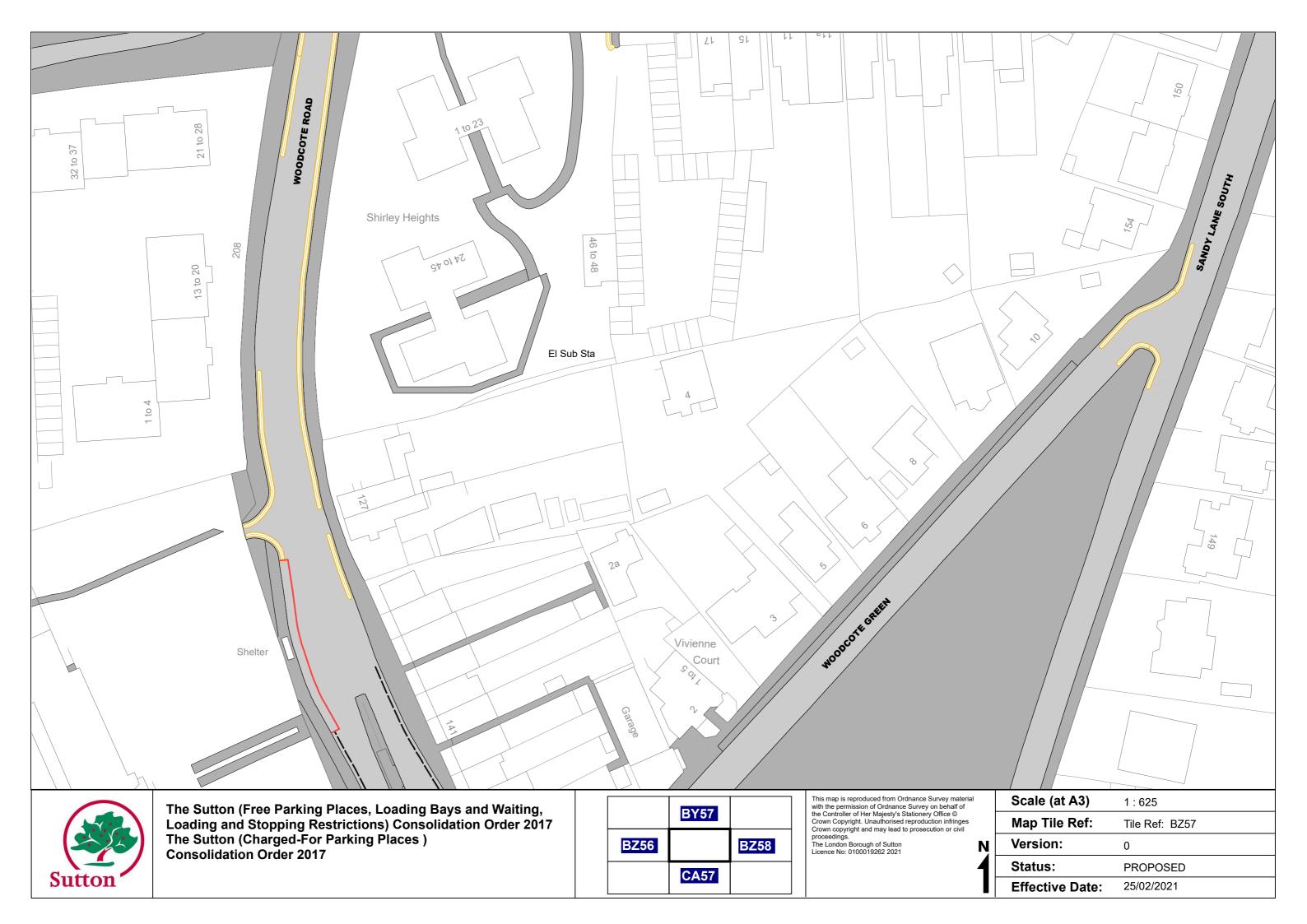


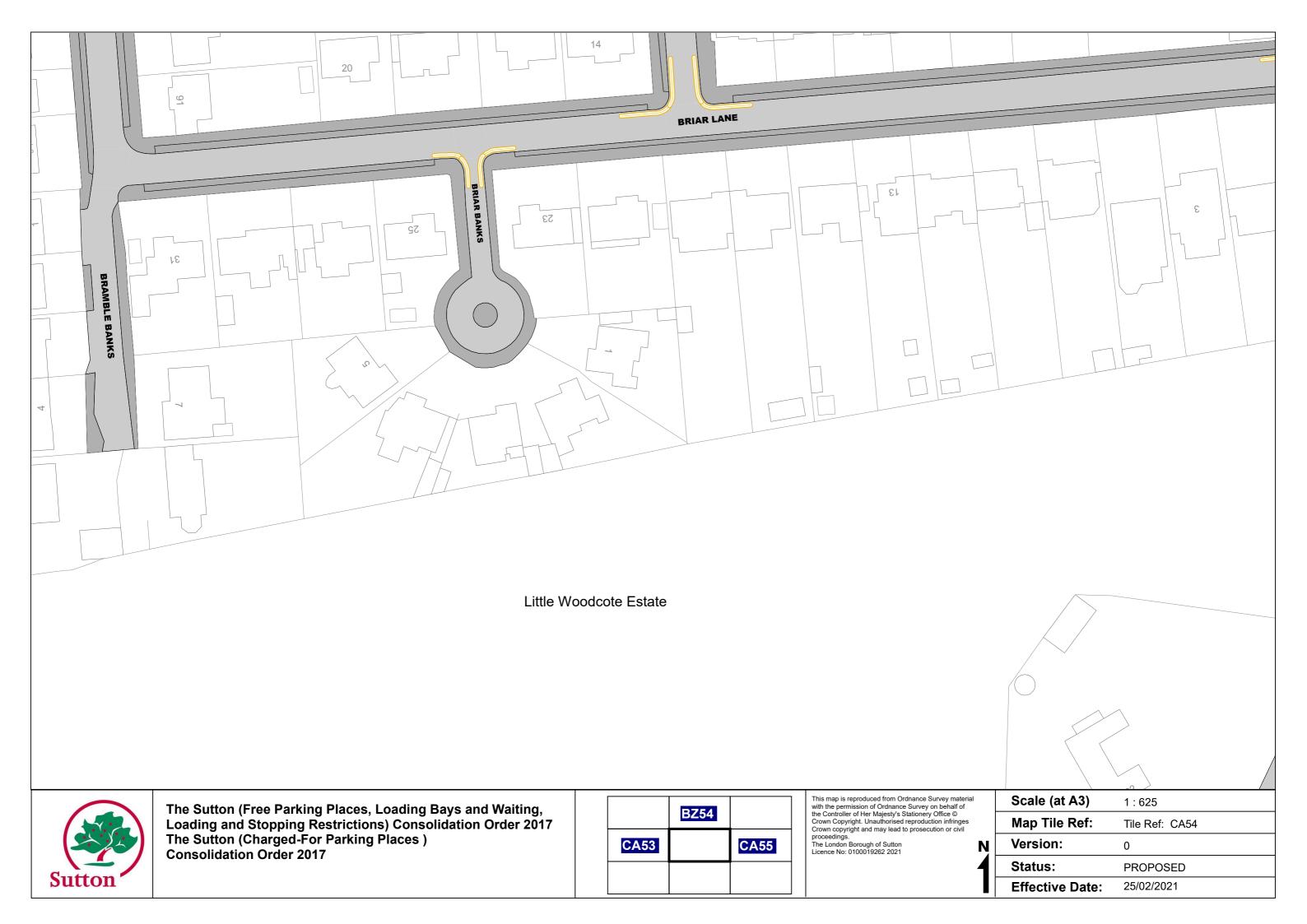


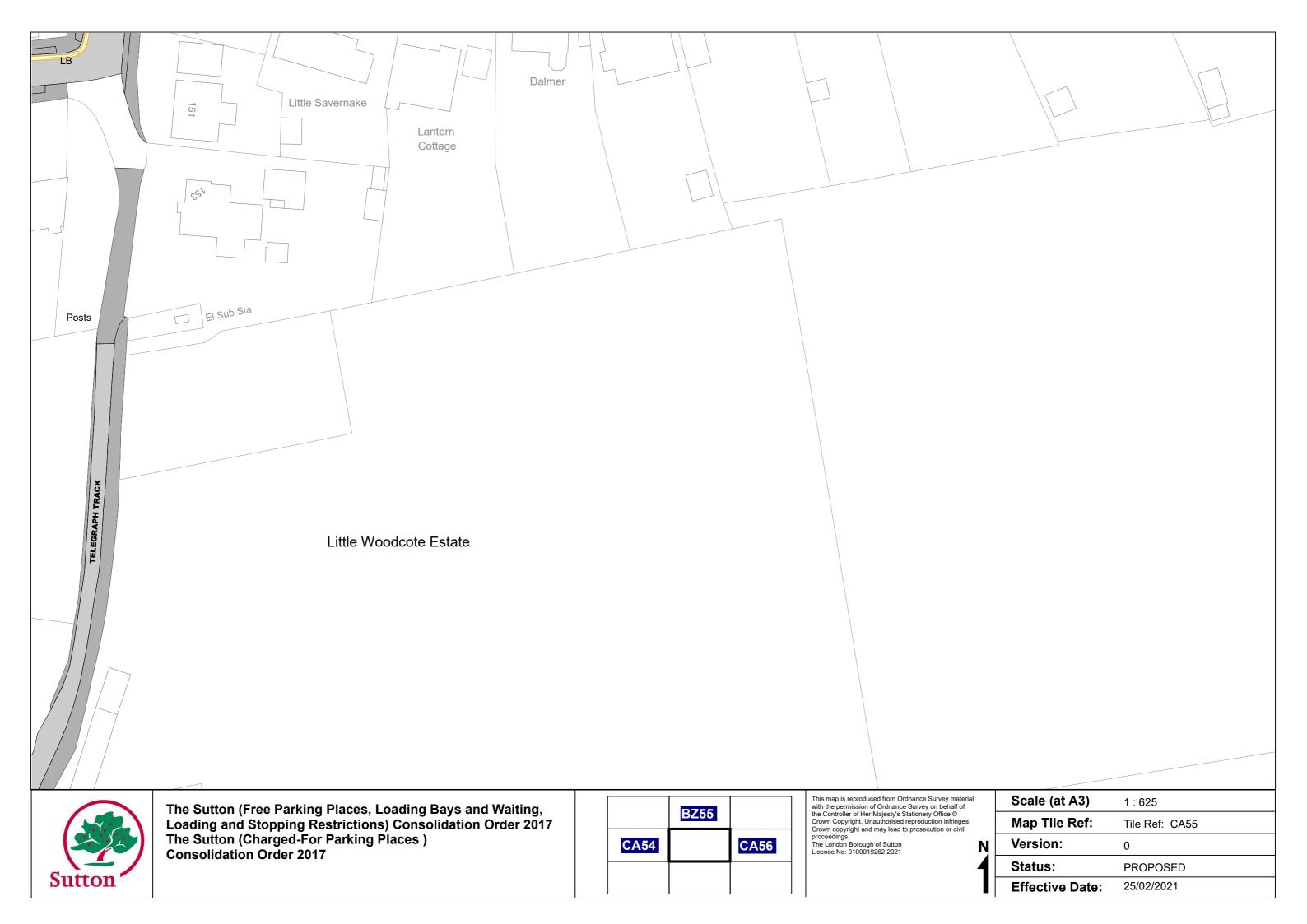












Order Items	Ambulance Bay		Permit Holders Only Zone Mon-Sat 8am-6:30pm Zone A		Motorcycle Parking Only
	Bus Parking Place		Permit Holders Only Mon-Fri 10am-6pm Zone BH		Taxi Rank
	Disabled Badge Holders Only		Permit Holders Only Mon-Sat 8am - 6:30pm Zone B		Car Club Bay Only
	Limited Waiting Bays		Permit Holders Only Mon-Sat 8am - 6:30pm Zone G		Electric Vehicle Recharging Point
	No Waiting		Permit Holders Only Mon-Sat 8am - 6:30pm Zone R		
	No Waiting Mon-Fri 11am - 12pm		Permit Holders Only 8am - 6:30pm Zone WP1		
++++++	No Waiting Mon-Fri 9am - 10am		Shared Use		
	No Waiting Mon-Sat 8:30am - 6:30pm		Permit Holders or Pay & Display 8am-6:30pm Zone WP1	Inventory Items	
	No Waiting Mon-Sat 8am - 6:30pm		Permit Holders or Pay & Display Mon-Fri 8am-9am and 4pm-6:30pm and Sat 8am-6:30pm Zone B and Pay & Display Mon-Fri 9am-4pm		Bus Stop or Stand
×	No Waiting 8am - 6:30pm Throughout the Week		Permit Holders or Pay & Display Mon-Fri 8am-9am and 4pm-6:30pm and Sat 8am-6:30pm Zone G and Pay & Display Mon-Fri 9am-4pm		Free Parking Bay
	No Waiting At Any Time	нннннн	Permit Holders or Pay & Display Mon-Sat 8am-6:30pm Zone G	******	No Stopping on School Entrance Markings
	Loading Places		Pedestrian Zone		Crossing
+ + + + + +	No Loading		Permit Parking Areas	***********	Zebra Crossing Certain restrictions have been individually
	No Loading At Any Time		Restricted Zone		labelled on map schedules
	ORDER TITLES:				



The London Borough of Sutton (Charged-for Parking Places) Order 2017

The London Borough of Sutton (Free Parking Places, Loading Places and Waiting, Loading and Stopping Restrictions) Order 2017

Updated version comes into effect on ** Month 202*

Road Name	Map Tile		
Avenue Road	BX57		
Bandon Rise	BR59		
Beddington Gardens	BS55, BS56		
Blenheim Gardens	BS57, BT57, BU57, BU58, BV57		
Boundary Road	BU55, BV54, BW54, BX54, BZ55, CA55		
Brambledown Road	BX54, BW54, BW56, BW57		
Briar Banks	CA54		
Briar Lane	CA54		
Carew Road	BR58, BR59, BQ59		
Charlotte Road	BS58		
Clarendon Road	BR57, BS57		
Clyde Road	BQ58, BR58, BS58		
Cowper Gardens	BT58, BT59, BU58		
Demesne Road	BK59, BL59, BN59, BO59, BP59, BQ59, BR59,		
Elgin Road	BS57		
Elystan Close	BY57		
Francis Road	BS58		
Freshwood Way	BY57		
Hall Road	BY56, BY57		
Heathdene Road	BW54		
Hillside Gardens	BW57, BW58, BV58		
Hilton Road	BS58, BT58		
Lavender Vale	BR59, BT59		
Marchmont Road	BV57, BW57, BY57		
Milton Road	BS58, BT59		
Onslow Gardens	BX57, BY57		
Park Hill Road	BY56		
Ross Parade	BR56		
Ross Road	BQ57, BS57, BQ58, BQ59		
Rosswood Gardens	BR57		
Sandy Hill Road	BY57		
Shirley Road	BY57		
Shotfield	BS56, BT56		
Southview Gardens	BW58		
St Michael's Road	BR57		
Stafford Road	BS57, BS58, BR59, BR60, BP64		
Stanley Park Road	BU54, BU55, BT55, BT56		
Woddcote Avenue	BX56		
Woodcote Road	BT56, BU56, BU57, BV57, BW57, BX57, BY57, BZ57		
Wordsworth Road	BU58, BT59		